## CZ SAND MINE (PTY) LTD

# PROPOSED SAND MINE ON A PORTION OF THE REMAINING PORTION OF THE FARM RHENOSTERKOP NO 155, REGISTRATION DIVISION OF BEAUFORT WEST, WESTERN CAPE PROVINCE

## PROOF OF PUBLIC PARTICIPATION

## **DEPARTMENT REFERENCE NUMBER:**

WC30/5/1/3/2/10361MP

**PART 2 OF 2** 

**JUNE 2025** 





### CZ Sand Mine (PTY) Ltd

17 March 2025

Fish Eagle Street

Lady Blake Estate

Wellington

7655

### Beauford West Municipality: Derick Welgemoed / Christopher Wright

Application for Land use consent: Rhenosterkop Farm No 155, Beauford West, Western Cape

CZ Sand Mine (PTY) Ltd is in the process to apply for a sand mine permit on the abovementioned property.

The mining process will be stripped mining, on 1 ha portions at a time. The application area is of very low agriculture value, and the sand replenish itself over time.

The sand will be used in the wider Beauford West area for all building purposes, and construction related activities.

Currently sand has been transported from vast distances, making the cost extremely high, and is a lost of economic activity for the Beauford West area.

To have as many as possible products available in the area will only be a positive for all interested developers, and have a ripple effect for the better regarding work opportunities, local business prosperity etc.

The sand mine will have a very low impact in the area, with no visibility from roads and neighbours.

Please feel free to contact me should you need any further information.

AJ Marais / CZ Sand Mine (PTY) Ltd

CZ Sand Mine: Reg No: 2025 / 190010 / 07



25 February 2025
Lebogang Motshegwa
Engineering Technician
Technical support
1b Austen Street
Beaconsfield
Kimberley, 8301

Dear Sir/Madam

MWC1352 Wayleave application to use level crossing at km228/16 Renosterkop to cross trucks transporting gravel.

This letter serves to inform you that the increase in traffic volume for the wayleave will not constitute to an upgrade of the level crossing. The wayleave is to cross trucks transporting gravel, the height of the trucks will be between 2.6m and 2.8m with a loaded truck of between 30-40 tons. The trucks will be transporting 10 loads per day and there will be 219 truck loads per month. The duration will be for a period of 9 Months (April to December 2025).

PERSON	Name	signed
Engineering Technician (TRIM)	Lebogang Motshegwa	C. mass
Technical Support Manager	BG Makhanya	
RHENDSTERKOP GNARRY	A.T. MARAIS	
/		4
		* *

**Transnet SOC Ltd** Registration Number 1990/000900/30 138 Eloff Street Braamfontein JOHANNESBURG


2000

P.O. Box 72501 Parkview, Johannesburg South Africa, 2122

Directors: A Sangqu (Chairperson) R Buthelezi M Debel B Jiya L Letsoalo F5 Mufamadi D Patel B Sedupane MP Zambane M Phillips\* (Group Chief Executive) N Maphumulo\* (Group Chief Financial Officer)
\*Executive

www.transnet.net

Group Company Secretary: Ms S Bopape.



Our Ref: HM / CENTRAL KAROO / BEAUFORT WEST / BEAUFORT WEST /

REMAINING EXTENT OF FARM RHENOSTERKOP NO 155

**Case No.**: HWC25041703RB0429

**Enquiries**: Ruan Brand

**E-mail**: <u>ruan.brand@westerncape.gov.za</u>

**Tel:** 021 829 3319

**Applicant:** A J Marais

Owner: CZ SAND MINE PTY LTD

johan@rhenosterkopquarry.co.za | jayson@asha-consulting.co.za



RESPONSE TO NOTIFICATION OF INTENT TO DEVELOP: FINAL COMMENT
In terms of Section 38(8) of the National Heritage Resources Act (Act 25 of 1999) and the Western Cape
Provincial Gazette 6061, Notice 298 of 2003

NOTIFICATION OF INTENT TO DEVELOP: PROPOSED MINING PERMIT FOR A SAND MINE ON FARM RHENOSTERKOP NO 155-RE, BEAUFORT WEST, SUBMITTED IN TERMS OF SECTION 38(8) OF THE NATIONAL HERITAGE RESOURCES ACT (ACT 25 OF 1999)

The matter above has reference.

Heritage Western Cape is in receipt of your application for the above matter received. This matter was discussed at the Heritage Officers Meeting (HOMS) held on 06 May 2025.

You are hereby notified that, since there is no reason to believe that the proposed mining permit for a sand mine on Farm Rhenosterkop No 155-RE, Beaufort West will have an impact on heritage resources, no further action under Section 38 of the National Heritage Resources Act (Act 25 of 1999) is required.

However, should any heritage resources, including evidence of graves and human burials, archaeological material and paleontological material be discovered during the execution of the activities above, all works must be stopped immediately, and Heritage Western Cape must be notified without delay.

This letter does not exonerate the applicant from obtaining any necessary approval from any other applicable statutory authority.

HWC reserves the right to request additional information as required.

Should you have any further queries, please contact the official above and quote the case number.

Waseefa Dhansay

**Assistant Director: Professional Services** 



www.westerncape.gov.za/cas

Street Address: Protea Assurance Building, Green Market Square, Cape Town, 8000 • Postal Address: P.O. Box 1665, Cape Town, 8000 • Tel: +27 (0)21 483 5959 • E-mail: ceoheritage@westerncape.gov.za

Straatadres: Protea Assuransie-gebou, Groentemarkplein, Kaapstad, 8000 • Posadres: Posbus 1665, Kaapstad, 8000 • Tel: +27 (0)21 483 5959 • E-pos: ceoheritage@westerncape.gov.za

Idilesi yendawo: kumgangatho 3, kwisakhiwo iprotea Assurance, Greenmarket Square, ekapa, 8000 • Idilesi yeposi: Inombolo yebhokisi yeposi 1665, eKapa, 8000 • Iinombolo zomnxeba: +27 (0)21 483 5959 • Idilesi ye-imeyile: ceoheritage@westerncape.gov.za



### CZ Sand Mine (PTY) Ltd Application





#### Good morning Murchellin

As per your e-mail enquiry on the application of CZ Sand Mine (PTY) Ltd, and comments received from DEADP, the following.

Otter Mist Trading 1057 (PTY) Ltd t/a Rhenosterkop Quarry (dolerite mining) and CZ Sand Mine (PTY) Ltd (sand mining), there is an agreement in place between the two entities regarding the use and upkeep of the upgraded access road leading to both the operations, that is in very close proximity of each other.

#### Thanking you



Best Regards

Johan Marais RHENOSTERKOP QUARRY BEAUFORT WEST

Mobile: 083 450 5906

Email: johan@rhenosterkopquarry.co.za

Address: 9907 Stokery Road, Wellington, Western Cape

## NOTIFICATION OF DRAFT BASIC ASSESSMENT REPORT SENT TO BELOW LISTED STAKEHOLDERS ON 16 MAY 2025.

Number	Organisation	Contact Person
1	Central Karoo District Municipality	Mr J Penxa
2	Beaufort West Local Municipality	Mr D Welgemoed
3	Beaufort West Local Municipality Ward 2	Cllr Josias De Kock Reynolds
4	Heritage Western Cape	Waseefa Dhansay
5	Cape Nature	Me Alana Duffell-Canham
6	Cape Nature - George	Ms Megan Simons
7	Department of Agriculture, Land reform & Rural Development  Cape Town Pretoria Beaufort Wes	Mr Cor van der Walt Me Mashudu Marubini Me Phyllis Pienaar
8	Department of Agriculture Forestry and Fisheries Biodiversity and Conservation Department	Me Lutendo Netshilema Mr Seoka Lekota
9	Department of Human Settlements Water and Sanitation Gqeberha	Mr Sean Ross
10	Department of Economic Development and Tourism	Mr Solly Fourie

11	Department of Environmental Affairs and Development Planning - Western Cape	Me Adri LaMeyer
12	Department of Environmental Affairs and Development Planning - George	Mr Danie Swanepoel
13	Department of Social Development	Dr Robert Macdonald
14	Department of Social Development - Beaufort West	Mrs W Adams
15	Department of Transport and Public Works	Mr Xander Smuts Mr E Burger Me W Immelman Mrs Vanessa Stoffels
16	Department of Labour	Me Candice van Heerden
17	Department of Rural Development and Land Reform Western Cape District Offices	Mr L Mbekeni Mr Rikus Janse van Rensburg
18	SANRAL	Ms Nicole Abrahams
	Heritage Western Cape	Me Waseefa Dhansay

## NOTIFICATION OF DRAFT BASIC ASSESSMENT REPORT SENT TO ALL BELOW LISTED OWNERS AND NEIGHBOURS ON 16 MAY 2025.

No	Name	Interest
19	Mr Adriaan Johan Nigrini – Landowner	Rhenosterkop 155 of the remaining extent portion 0 Rhenosterkop 155 Portion 9 Rhenosterkop 155 Portion 5 (RE) Rhenosterkop 155 Portion 6
20	Sabre Trust	Riet Fontein 122 Riet Fontein 122 Portion 1 Riet Fontein 122 Portion 11 Klipkopjes leegte 122 Portion 2 Elandsfontein 150 Portion 2
21	Me Jean de Jager	Riet Fontein 122 Portion 10
22	Mr Johan Lund	Elandsfontein 150 Portion 7 Farm 410 Portion 0
23	Transnet LTD	Rhenosterkop 155 Portion 7 Rhenosterkop 155 Portion 1 (RE) Rhenosterkop 155 Portion 20 (RE)
24	Mr Andre Gerard Lautre Murray	Speelmans Kuil 154 Remaining Extent Portion 0
25	Gideon Vivier Boerdery	Rhenosterkop 155 Portion 4 (RE) Rhenosterkop 155 Portion 9 (RE)

## NOTIFICATION OF DRAFT BASIC ASSESSMENT REPORT SENT TO BELOW LISTED INTERESTED AND AFFECTED PARTIES

No	Name	Interest
26	Mr FC Knoetze	AGV Renewable Energy – Project Development
27	Mr Xander Smuts	Department of Transport and Public Works District Roads Engineer Oudtshoorn
28	Mr S Lekota	Department of Forestry, Fisheries & the Environment – Biodiversity and Conservation
29	Mrs A la Meyer	Department of Environmental Affairs and Development Planning

## PROOF OF CORRESPONDENCE WITH CENTRAL KAROO DISTRICT MUNICIPALITY ON THE 16TH OF MAY 2025

From: Greenmined Comments

Sent: Friday, 16 May 2025 08:37

**To:** mm@skdm.co.za; manager@skdm.co.za; derickw@beaufortwestmun.co.za;

valenciag@beaufortwestmun.co.za; bwmmayor@beaufortwestmun.co.za;

siasreynolds@yahoo.com; waseefa.dhansay@westerncape.gov.za; ceoheritage@westerncape.gov.za; aduffell-canham@capenature.co.za;

iadams@capenature.co.za; dgeldenhuys@capenature.co.za; ecloete@capenature.co.za; estuaries@capenature.co.za;

landusegeorge@capenature.co.za; cfordham@capenature.co.za; msimons@capenature.co.za; cor.vanderwalt@westerncape.gov.za;

info@elsenburg.com; gizellevw@elsenburg.com; MashuduMa@Dalrrd.gov.za; phyllisp@elsenburg.com; FAlbertus@dffe.gov.za; Nbpillay@dffe.gov.za; Uvbloem@dffe.gov.za; jedutoit@environment.gov.za; bcadmin@dffe.gov.za; slekota@dffe.gov.za; TMbambo@dffe.gov.za; pkershaw@dffe.gov.za; RossS2

@dws.gov.za; Ngxebas@dws.gov.za; MpumelaN@dws.gov.za; DweniN@dws.gov.za;

ecohead@westerncape.gov.za; Adri.LaMeyer@westerncape.gov.za;

ayesha. hamdulay@westerncape.gov.za; Andre.oosthuizen@westerncape.gov.za;

Danie.Swanepoel@westerncape.gov.za;

DEADPEIAAdmin.George@westerncape.gov.za;

Robert.Macdonald@westerncape.gov.za; carol.benadie@westerncape.gov.za; Jacqui.Gooch@westerncape.gov.za; vanessa.stoffels@westerncape.gov.za; carinne.muller@westerncape.gov.za; HOD.Infrastructure@westerncape.gov.za; Wilmari.Immelman@westerncape.gov.za; Xander.Smuts@westerncape.gov.za;

Evan.Burger@westerncape.gov.za; devlin.fortuin@westerncape.gov.za; Candice.VanReenen@labour.gov.za; Fezeka.Ngalo@LABOUR.gov.za; lubabalo.mbekeni@dalrrd.gov.za; Maroeda.johnson@dalrrd.gov.za; Kholeka.Ngonyama@dalrrd.gov.za; Laelee.ScharnickVlok@dalrrd.gov.za;

RJanseVanRensburg@dalrrd.gov.za; Nicole Abrahams (WR)

**Subject:** DBAR Notice WC 30/5/1/3/2/10361MP Stakeholders

**Attachments:** DBAR Notice - CZ Sand Mine.pdf

RE: NOTICE OF THE DRAFT BASIC ASSESSMENT REPORT AND ENVIRONMENTAL MANAGEMENT PROGRAMME FOR A MINING PERMIT APPLICATION IN TERMS OF THE MINERALS AND PETROLEUM RESOURCES DEVELOPMENT ACT, 2002 (ACT NO 28 OF 2002) (MPRDA), THE NATIONAL ENVIRONMENTAL MANAGEMENT ACT, 1998 (ACT 107 OF 1998) (NEMA), AND THE ENVIRONMENTAL IMPACT ASSESSMENT REGULATIONS, 2014 (AS AMENDED) (EIA REGULATIONS) SUBMITTED BY CZ SAND MINE (PTY) LTD. REFERENCE NUMBER: WC30/5/1/3/2/10361MP

The Draft Basic Assessment Report (DBAR) with Environmental Management Programme (EMPR), for the proposed mining of sand on a portion of the remaining portion of the Farm Rhenosterkop no 155, Registration Division of Beaufort West, the Western Cape Province, is now available for your perusal. A copy of the document can be obtained from Greenmined Environmental (Pty) Ltd upon request or downloaded from the company website at <a href="https://www.greenmined.com/mining-permits/">https://www.greenmined.com/mining-permits/</a>.

Should you be interested your comments are kindly requested on the DBAR & EMPR. A thirty-day commenting period, ending on **17 June 2025**, will be allowed for comments. Your comments must be in writing and can be submitted via e-mail and/or post.

Please do not hesitate to contact us in the event of any uncertainties and please ensure that your contact details are included with your comments.

If we do not receive any comments from you before the end of the commenting period, it will be accepted that you do not have any additional objections/comments about the project. We trust that you find it in order and kindly await your comments on this report.

Kindly contact Murchellin Saal at (076) 792 6327 or Tel (021) 851 2673, (Fax) (086) 546 0579, (email) murchellin.s@greenmined.co.za should you require any additional information.

Kind Regards/Vriendelike Groete Anel Olivier Project Administrator



Tel: 021 851 2673
Cell: 067 417 2654
Fax: 086 546 0579
www.greenmined.com

106 Baker Square, Paardevlei
De Beers Avenue
Somerset West
7130

Suite 62, Private Bag x15
Somerset West, 7129

"the goal isn't to live forever, it is to protect a planet that will"

From: Microsoft Outlook

<MicrosoftExchange329e71ec88ae4615bbc36ab6ce41109e@rbx.raubex.com>
To:
mm@skdm.co.za; manager@skdm.co.za; derickw@beaufortwestmun.co.za;

valenciag@beaufortwestmun.co.za; bwmmayor@beaufortwestmun.co.za;

siasreynolds@yahoo.com; waseefa.dhansay@westerncape.gov.za; ceoheritage@westerncape.gov.za; aduffell-canham@capenature.co.za;

iadams@capenature.co.za; dgeldenhuys@capenature.co.za; ecloete@capenature.co.za; estuaries@capenature.co.za;

landusegeorge@capenature.co.za; cfordham@capenature.co.za; msimons@capenature.co.za; cor.vanderwalt@westerncape.gov.za;

info@elsenburg.com; gizellevw@elsenburg.com; MashuduMa@Dalrrd.gov.za; phyllisp@elsenburg.com; FAlbertus@dffe.gov.za; Nbpillay@dffe.gov.za; Uvbloem@dffe.gov.za; jedutoit@environment.gov.za; bcadmin@dffe.gov.za; slekota@dffe.gov.za; TMbambo@dffe.gov.za; pkershaw@dffe.gov.za; RossS2

@dws.gov.za; Ngxebas@dws.gov.za; MpumelaN@dws.gov.za; DweniN@dws.gov.za;

ecohead@westerncape.gov.za; Adri.LaMeyer@westerncape.gov.za;

ayesha. hamdulay@westerncape.gov.za; Andre.oosthuizen@westerncape.gov.za;

Danie.Swanepoel@westerncape.gov.za;

DEADPEIAAdmin.George@westerncape.gov.za;

Robert.Macdonald@westerncape.gov.za; carol.benadie@westerncape.gov.za; Jacqui.Gooch@westerncape.gov.za; vanessa.stoffels@westerncape.gov.za; carinne.muller@westerncape.gov.za; HOD.Infrastructure@westerncape.gov.za; Wilmari.Immelman@westerncape.gov.za; Xander.Smuts@westerncape.gov.za;

Evan.Burger@westerncape.gov.za; devlin.fortuin@westerncape.gov.za; Candice.VanReenen@labour.gov.za; Fezeka.Ngalo@LABOUR.gov.za; lubabalo.mbekeni@dalrrd.gov.za; Maroeda.johnson@dalrrd.gov.za; Kholeka.Ngonyama@dalrrd.gov.za; Laelee.ScharnickVlok@dalrrd.gov.za;

RJanseVanRensburg@dalrrd.gov.za; Nicole Abrahams (WR)

**Sent:** Friday, 16 May 2025 08:37

**Subject:** Relayed: DBAR Notice WC 30/5/1/3/2/10361MP Stakeholders

## Delivery to these recipients or groups is complete, but no delivery notification was sent by the destination server:

mm@skdm.co.za (mm@skdm.co.za)

manager@skdm.co.za (manager@skdm.co.za)

derickw@beaufortwestmun.co.za (derickw@beaufortwestmun.co.za)

valenciag@beaufortwestmun.co.za (valenciag@beaufortwestmun.co.za)

<u>bwmmayor@beaufortwestmun.co.za</u> (<u>bwmmayor@beaufortwestmun.co.za</u>)

siasreynolds@yahoo.com (siasreynolds@yahoo.com)

waseefa.dhansay@westerncape.gov.za (waseefa.dhansay@westerncape.gov.za)

ceoheritage@westerncape.gov.za (ceoheritage@westerncape.gov.za)

aduffell-canham@capenature.co.za (aduffell-canham@capenature.co.za)

iadams@capenature.co.za (iadams@capenature.co.za)

dgeldenhuys@capenature.co.za (dgeldenhuys@capenature.co.za) ecloete@capenature.co.za (ecloete@capenature.co.za) estuaries@capenature.co.za (estuaries@capenature.co.za) landusegeorge@capenature.co.za (landusegeorge@capenature.co.za) cfordham@capenature.co.za (cfordham@capenature.co.za) msimons@capenature.co.za (msimons@capenature.co.za) cor.vanderwalt@westerncape.gov.za (cor.vanderwalt@westerncape.gov.za) info@elsenburg.com (info@elsenburg.com) gizellevw@elsenburg.com (gizellevw@elsenburg.com) MashuduMa@Dalrrd.gov.za (MashuduMa@Dalrrd.gov.za) phyllisp@elsenburg.com (phyllisp@elsenburg.com) FAlbertus@dffe.gov.za (FAlbertus@dffe.gov.za) Nbpillay@dffe.gov.za (Nbpillay@dffe.gov.za) Uvbloem@dffe.gov.za (Uvbloem@dffe.gov.za) jedutoit@environment.gov.za (jedutoit@environment.gov.za) bcadmin@dffe.gov.za (bcadmin@dffe.gov.za) slekota@dffe.gov.za (slekota@dffe.gov.za) TMbambo@dffe.gov.za (TMbambo@dffe.gov.za) pkershaw@dffe.gov.za (pkershaw@dffe.gov.za) RossS2@dws.gov.za (RossS2@dws.gov.za) Ngxebas@dws.gov.za (Ngxebas@dws.gov.za) MpumelaN@dws.gov.za (MpumelaN@dws.gov.za) DweniN@dws.gov.za (DweniN@dws.gov.za) ecohead@westerncape.gov.za (ecohead@westerncape.gov.za) Adri.LaMeyer@westerncape.gov.za (Adri.LaMeyer@westerncape.gov.za) ayesha.hamdulay@westerncape.gov.za (ayesha.hamdulay@westerncape.gov.za) Andre.oosthuizen@westerncape.gov.za (Andre.oosthuizen@westerncape.gov.za) <u>Danie.Swanepoel@westerncape.gov.za</u> (<u>Danie.Swanepoel@westerncape.gov.za</u>) DEADPEIAAdmin.George@westerncape.gov.za) Robert.Macdonald@westerncape.gov.za (Robert.Macdonald@westerncape.gov.za)

carol.benadie@westerncape.gov.za (carol.benadie@westerncape.gov.za)

<u>Jacqui.Gooch@westerncape.gov.za</u> (<u>Jacqui.Gooch@westerncape.gov.za</u>)

vanessa.stoffels@westerncape.gov.za (vanessa.stoffels@westerncape.gov.za)

carinne.muller@westerncape.gov.za (carinne.muller@westerncape.gov.za)

HOD.Infrastructure@westerncape.gov.za (HOD.Infrastructure@westerncape.gov.za)

Wilmari.Immelman@westerncape.gov.za (Wilmari.Immelman@westerncape.gov.za)

Xander.Smuts@westerncape.gov.za (Xander.Smuts@westerncape.gov.za)

Evan.Burger@westerncape.gov.za (Evan.Burger@westerncape.gov.za)

devlin.fortuin@westerncape.gov.za (devlin.fortuin@westerncape.gov.za)

Candice.VanReenen@labour.gov.za (Candice.VanReenen@labour.gov.za)

Fezeka.Ngalo@LABOUR.gov.za (Fezeka.Ngalo@LABOUR.gov.za)

lubabalo.mbekeni@dalrrd.gov.za (lubabalo.mbekeni@dalrrd.gov.za)

Maroeda.johnson@dalrrd.gov.za (Maroeda.johnson@dalrrd.gov.za)

Kholeka.Ngonyama@dalrrd.gov.za (Kholeka.Ngonyama@dalrrd.gov.za)

Laelee.ScharnickVlok@dalrrd.gov.za (Laelee.ScharnickVlok@dalrrd.gov.za)

RJanseVanRensburg@dalrrd.gov.za (RJanseVanRensburg@dalrrd.gov.za)

Nicole Abrahams (WR) (AbrahamsN@nra.co.za)

Subject: DBAR Notice WC 30/5/1/3/2/10361MP Stakeholders

 $\checkmark$ 

DBAR Notice WC 30/5/1/3/2/1036...

## PROOF OF CORRESPONDENCE WITH MR J PENXA FROM BEAUFORT WEST LOCAL MUNICIPALITY ON THE 16TH OF MAY 2025

From: Greenmined Comments

Sent: Friday, 16 May 2025 08:37

**To:** mm@skdm.co.za; manager@skdm.co.za; derickw@beaufortwestmun.co.za;

valenciag@beaufortwestmun.co.za; bwmmayor@beaufortwestmun.co.za;

siasreynolds@yahoo.com; waseefa.dhansay@westerncape.gov.za; ceoheritage@westerncape.gov.za; aduffell-canham@capenature.co.za;

iadams@capenature.co.za; dgeldenhuys@capenature.co.za; ecloete@capenature.co.za; estuaries@capenature.co.za;

landusegeorge@capenature.co.za; cfordham@capenature.co.za; msimons@capenature.co.za; cor.vanderwalt@westerncape.gov.za;

info@elsenburg.com; gizellevw@elsenburg.com; MashuduMa@Dalrrd.gov.za; phyllisp@elsenburg.com; FAlbertus@dffe.gov.za; Nbpillay@dffe.gov.za; Uvbloem@dffe.gov.za; jedutoit@environment.gov.za; bcadmin@dffe.gov.za; slekota@dffe.gov.za; TMbambo@dffe.gov.za; pkershaw@dffe.gov.za; RossS2

@dws.gov.za; Ngxebas@dws.gov.za; MpumelaN@dws.gov.za; DweniN@dws.gov.za;

ecohead@westerncape.gov.za; Adri.LaMeyer@westerncape.gov.za;

ayesha. hamdulay@westerncape.gov.za; Andre.oosthuizen@westerncape.gov.za;

Danie.Swanepoel@westerncape.gov.za;

DEADPEIAAdmin.George@westerncape.gov.za;

Robert.Macdonald@westerncape.gov.za; carol.benadie@westerncape.gov.za; Jacqui.Gooch@westerncape.gov.za; vanessa.stoffels@westerncape.gov.za; carinne.muller@westerncape.gov.za; HOD.Infrastructure@westerncape.gov.za; Wilmari.Immelman@westerncape.gov.za; Xander.Smuts@westerncape.gov.za;

Evan.Burger@westerncape.gov.za; devlin.fortuin@westerncape.gov.za; Candice.VanReenen@labour.gov.za; Fezeka.Ngalo@LABOUR.gov.za; lubabalo.mbekeni@dalrrd.gov.za; Maroeda.johnson@dalrrd.gov.za; Kholeka.Ngonyama@dalrrd.gov.za; Laelee.ScharnickVlok@dalrrd.gov.za;

RJanseVanRensburg@dalrrd.gov.za; Nicole Abrahams (WR)

**Subject:** DBAR Notice WC 30/5/1/3/2/10361MP Stakeholders

**Attachments:** DBAR Notice - CZ Sand Mine.pdf

RE: NOTICE OF THE DRAFT BASIC ASSESSMENT REPORT AND ENVIRONMENTAL MANAGEMENT PROGRAMME FOR A MINING PERMIT APPLICATION IN TERMS OF THE MINERALS AND PETROLEUM RESOURCES DEVELOPMENT ACT, 2002 (ACT NO 28 OF 2002) (MPRDA), THE NATIONAL ENVIRONMENTAL MANAGEMENT ACT, 1998 (ACT 107 OF 1998) (NEMA), AND THE ENVIRONMENTAL IMPACT ASSESSMENT REGULATIONS, 2014 (AS AMENDED) (EIA REGULATIONS) SUBMITTED BY CZ SAND MINE (PTY) LTD. REFERENCE NUMBER: WC30/5/1/3/2/10361MP

The Draft Basic Assessment Report (DBAR) with Environmental Management Programme (EMPR), for the proposed mining of sand on a portion of the remaining portion of the Farm Rhenosterkop no 155, Registration Division of Beaufort West, the Western Cape Province, is now available for your perusal. A copy of the document can be obtained from Greenmined Environmental (Pty) Ltd upon request or downloaded from the company website at <a href="https://www.greenmined.com/mining-permits/">https://www.greenmined.com/mining-permits/</a>.

Should you be interested your comments are kindly requested on the DBAR & EMPR. A thirty-day commenting period, ending on **17 June 2025**, will be allowed for comments. Your comments must be in writing and can be submitted via e-mail and/or post.

Please do not hesitate to contact us in the event of any uncertainties and please ensure that your contact details are included with your comments.

If we do not receive any comments from you before the end of the commenting period, it will be accepted that you do not have any additional objections/comments about the project. We trust that you find it in order and kindly await your comments on this report.

Kindly contact Murchellin Saal at (076) 792 6327 or Tel (021) 851 2673, (Fax) (086) 546 0579, (email) murchellin.s@greenmined.co.za should you require any additional information.

Kind Regards/Vriendelike Groete Anel Olivier Project Administrator



Tel: 021 851 2673
Cell: 067 417 2654
Fax: 086 546 0579
www.greenmined.com

106 Baker Square, Paardevlei
De Beers Avenue
Somerset West
7130

Suite 62, Private Bag x15
Somerset West, 7129

"the goal isn't to live forever, it is to protect a planet that will"

From: Microsoft Outlook

<MicrosoftExchange329e71ec88ae4615bbc36ab6ce41109e@rbx.raubex.com>
To:
mm@skdm.co.za; manager@skdm.co.za; derickw@beaufortwestmun.co.za;

valenciag@beaufortwestmun.co.za; bwmmayor@beaufortwestmun.co.za;

siasreynolds@yahoo.com; waseefa.dhansay@westerncape.gov.za; ceoheritage@westerncape.gov.za; aduffell-canham@capenature.co.za;

iadams@capenature.co.za; dgeldenhuys@capenature.co.za; ecloete@capenature.co.za; estuaries@capenature.co.za;

landusegeorge@capenature.co.za; cfordham@capenature.co.za; msimons@capenature.co.za; cor.vanderwalt@westerncape.gov.za;

info@elsenburg.com; gizellevw@elsenburg.com; MashuduMa@Dalrrd.gov.za; phyllisp@elsenburg.com; FAlbertus@dffe.gov.za; Nbpillay@dffe.gov.za; Uvbloem@dffe.gov.za; jedutoit@environment.gov.za; bcadmin@dffe.gov.za; slekota@dffe.gov.za; TMbambo@dffe.gov.za; pkershaw@dffe.gov.za; RossS2

@dws.gov.za; Ngxebas@dws.gov.za; MpumelaN@dws.gov.za; DweniN@dws.gov.za;

ecohead@westerncape.gov.za; Adri.LaMeyer@westerncape.gov.za;

ayesha. hamdulay@westerncape.gov.za; Andre.oosthuizen@westerncape.gov.za;

Danie.Swanepoel@westerncape.gov.za;

DEADPEIAAdmin.George@westerncape.gov.za;

Robert.Macdonald@westerncape.gov.za; carol.benadie@westerncape.gov.za; Jacqui.Gooch@westerncape.gov.za; vanessa.stoffels@westerncape.gov.za; carinne.muller@westerncape.gov.za; HOD.Infrastructure@westerncape.gov.za; Wilmari.Immelman@westerncape.gov.za; Xander.Smuts@westerncape.gov.za;

Evan.Burger@westerncape.gov.za; devlin.fortuin@westerncape.gov.za; Candice.VanReenen@labour.gov.za; Fezeka.Ngalo@LABOUR.gov.za; lubabalo.mbekeni@dalrrd.gov.za; Maroeda.johnson@dalrrd.gov.za; Kholeka.Ngonyama@dalrrd.gov.za; Laelee.ScharnickVlok@dalrrd.gov.za;

RJanseVanRensburg@dalrrd.gov.za; Nicole Abrahams (WR)

**Sent:** Friday, 16 May 2025 08:37

**Subject:** Relayed: DBAR Notice WC 30/5/1/3/2/10361MP Stakeholders

## Delivery to these recipients or groups is complete, but no delivery notification was sent by the destination server:

mm@skdm.co.za (mm@skdm.co.za)

manager@skdm.co.za (manager@skdm.co.za)

derickw@beaufortwestmun.co.za (derickw@beaufortwestmun.co.za)

valenciag@beaufortwestmun.co.za (valenciag@beaufortwestmun.co.za)

<u>bwmmayor@beaufortwestmun.co.za</u> (<u>bwmmayor@beaufortwestmun.co.za</u>)

siasreynolds@yahoo.com (siasreynolds@yahoo.com)

waseefa.dhansay@westerncape.gov.za (waseefa.dhansay@westerncape.gov.za)

ceoheritage@westerncape.gov.za (ceoheritage@westerncape.gov.za)

aduffell-canham@capenature.co.za (aduffell-canham@capenature.co.za)

iadams@capenature.co.za (iadams@capenature.co.za)

dgeldenhuys@capenature.co.za (dgeldenhuys@capenature.co.za) ecloete@capenature.co.za (ecloete@capenature.co.za) estuaries@capenature.co.za (estuaries@capenature.co.za) landusegeorge@capenature.co.za (landusegeorge@capenature.co.za) cfordham@capenature.co.za (cfordham@capenature.co.za) msimons@capenature.co.za (msimons@capenature.co.za) cor.vanderwalt@westerncape.gov.za (cor.vanderwalt@westerncape.gov.za) info@elsenburg.com (info@elsenburg.com) gizellevw@elsenburg.com (gizellevw@elsenburg.com) MashuduMa@Dalrrd.gov.za (MashuduMa@Dalrrd.gov.za) phyllisp@elsenburg.com (phyllisp@elsenburg.com) FAlbertus@dffe.gov.za (FAlbertus@dffe.gov.za) Nbpillay@dffe.gov.za (Nbpillay@dffe.gov.za) Uvbloem@dffe.gov.za (Uvbloem@dffe.gov.za) jedutoit@environment.gov.za (jedutoit@environment.gov.za) bcadmin@dffe.gov.za (bcadmin@dffe.gov.za) slekota@dffe.gov.za (slekota@dffe.gov.za) TMbambo@dffe.gov.za (TMbambo@dffe.gov.za) pkershaw@dffe.gov.za (pkershaw@dffe.gov.za) RossS2@dws.gov.za (RossS2@dws.gov.za) Ngxebas@dws.gov.za (Ngxebas@dws.gov.za) MpumelaN@dws.gov.za (MpumelaN@dws.gov.za) DweniN@dws.gov.za (DweniN@dws.gov.za) ecohead@westerncape.gov.za (ecohead@westerncape.gov.za) Adri.LaMeyer@westerncape.gov.za (Adri.LaMeyer@westerncape.gov.za) ayesha.hamdulay@westerncape.gov.za (ayesha.hamdulay@westerncape.gov.za) Andre.oosthuizen@westerncape.gov.za (Andre.oosthuizen@westerncape.gov.za) <u>Danie.Swanepoel@westerncape.gov.za</u> (<u>Danie.Swanepoel@westerncape.gov.za</u>) DEADPEIAAdmin.George@westerncape.gov.za) Robert.Macdonald@westerncape.gov.za (Robert.Macdonald@westerncape.gov.za)

carol.benadie@westerncape.gov.za (carol.benadie@westerncape.gov.za)

<u>Jacqui.Gooch@westerncape.gov.za</u> (<u>Jacqui.Gooch@westerncape.gov.za</u>)

vanessa.stoffels@westerncape.gov.za (vanessa.stoffels@westerncape.gov.za)

carinne.muller@westerncape.gov.za (carinne.muller@westerncape.gov.za)

HOD.Infrastructure@westerncape.gov.za (HOD.Infrastructure@westerncape.gov.za)

Wilmari.Immelman@westerncape.gov.za (Wilmari.Immelman@westerncape.gov.za)

Xander.Smuts@westerncape.gov.za (Xander.Smuts@westerncape.gov.za)

Evan.Burger@westerncape.gov.za (Evan.Burger@westerncape.gov.za)

devlin.fortuin@westerncape.gov.za (devlin.fortuin@westerncape.gov.za)

Candice.VanReenen@labour.gov.za (Candice.VanReenen@labour.gov.za)

Fezeka.Ngalo@LABOUR.gov.za (Fezeka.Ngalo@LABOUR.gov.za)

lubabalo.mbekeni@dalrrd.gov.za (lubabalo.mbekeni@dalrrd.gov.za)

Maroeda.johnson@dalrrd.gov.za (Maroeda.johnson@dalrrd.gov.za)

Kholeka.Ngonyama@dalrrd.gov.za (Kholeka.Ngonyama@dalrrd.gov.za)

Laelee.ScharnickVlok@dalrrd.gov.za (Laelee.ScharnickVlok@dalrrd.gov.za)

RJanseVanRensburg@dalrrd.gov.za (RJanseVanRensburg@dalrrd.gov.za)

Nicole Abrahams (WR) (AbrahamsN@nra.co.za)

Subject: DBAR Notice WC 30/5/1/3/2/10361MP Stakeholders

 $\checkmark$ 

DBAR Notice WC 30/5/1/3/2/1036...

## PROOF OF CORRESPONDENCE WITH BEAUFORT WEST LOCAL MUNICIPALITY WARD 2 COUNCILLOR MR REYNOLDS ON THE 16TH OF MAY 2025

From: Greenmined Comments

Sent: Friday, 16 May 2025 08:37

**To:** mm@skdm.co.za; manager@skdm.co.za; derickw@beaufortwestmun.co.za;

valenciag@beaufortwestmun.co.za; bwmmayor@beaufortwestmun.co.za;

siasreynolds@yahoo.com; waseefa.dhansay@westerncape.gov.za; ceoheritage@westerncape.gov.za; aduffell-canham@capenature.co.za;

iadams@capenature.co.za; dgeldenhuys@capenature.co.za; ecloete@capenature.co.za; estuaries@capenature.co.za;

landusegeorge@capenature.co.za; cfordham@capenature.co.za; msimons@capenature.co.za; cor.vanderwalt@westerncape.gov.za;

info@elsenburg.com; gizellevw@elsenburg.com; MashuduMa@Dalrrd.gov.za; phyllisp@elsenburg.com; FAlbertus@dffe.gov.za; Nbpillay@dffe.gov.za; Uvbloem@dffe.gov.za; jedutoit@environment.gov.za; bcadmin@dffe.gov.za; slekota@dffe.gov.za; TMbambo@dffe.gov.za; pkershaw@dffe.gov.za; RossS2

@dws.gov.za; Ngxebas@dws.gov.za; MpumelaN@dws.gov.za; DweniN@dws.gov.za;

ecohead@westerncape.gov.za; Adri.LaMeyer@westerncape.gov.za;

ayesha. hamdulay@westerncape.gov.za; Andre.oosthuizen@westerncape.gov.za;

Danie.Swanepoel@westerncape.gov.za;

DEADPEIAAdmin.George@westerncape.gov.za;

Robert.Macdonald@westerncape.gov.za; carol.benadie@westerncape.gov.za; Jacqui.Gooch@westerncape.gov.za; vanessa.stoffels@westerncape.gov.za; carinne.muller@westerncape.gov.za; HOD.Infrastructure@westerncape.gov.za; Wilmari.Immelman@westerncape.gov.za; Xander.Smuts@westerncape.gov.za;

Evan.Burger@westerncape.gov.za; devlin.fortuin@westerncape.gov.za; Candice.VanReenen@labour.gov.za; Fezeka.Ngalo@LABOUR.gov.za; lubabalo.mbekeni@dalrrd.gov.za; Maroeda.johnson@dalrrd.gov.za; Kholeka.Ngonyama@dalrrd.gov.za; Laelee.ScharnickVlok@dalrrd.gov.za;

RJanseVanRensburg@dalrrd.gov.za; Nicole Abrahams (WR)

**Subject:** DBAR Notice WC 30/5/1/3/2/10361MP Stakeholders

**Attachments:** DBAR Notice - CZ Sand Mine.pdf

RE: NOTICE OF THE DRAFT BASIC ASSESSMENT REPORT AND ENVIRONMENTAL MANAGEMENT PROGRAMME FOR A MINING PERMIT APPLICATION IN TERMS OF THE MINERALS AND PETROLEUM RESOURCES DEVELOPMENT ACT, 2002 (ACT NO 28 OF 2002) (MPRDA), THE NATIONAL ENVIRONMENTAL MANAGEMENT ACT, 1998 (ACT 107 OF 1998) (NEMA), AND THE ENVIRONMENTAL IMPACT ASSESSMENT REGULATIONS, 2014 (AS AMENDED) (EIA REGULATIONS) SUBMITTED BY CZ SAND MINE (PTY) LTD. REFERENCE NUMBER: WC30/5/1/3/2/10361MP

The Draft Basic Assessment Report (DBAR) with Environmental Management Programme (EMPR), for the proposed mining of sand on a portion of the remaining portion of the Farm Rhenosterkop no 155, Registration Division of Beaufort West, the Western Cape Province, is now available for your perusal. A copy of the document can be obtained from Greenmined Environmental (Pty) Ltd upon request or downloaded from the company website at <a href="https://www.greenmined.com/mining-permits/">https://www.greenmined.com/mining-permits/</a>.

Should you be interested your comments are kindly requested on the DBAR & EMPR. A thirty-day commenting period, ending on **17 June 2025**, will be allowed for comments. Your comments must be in writing and can be submitted via e-mail and/or post.

Please do not hesitate to contact us in the event of any uncertainties and please ensure that your contact details are included with your comments.

If we do not receive any comments from you before the end of the commenting period, it will be accepted that you do not have any additional objections/comments about the project. We trust that you find it in order and kindly await your comments on this report.

Kindly contact Murchellin Saal at (076) 792 6327 or Tel (021) 851 2673, (Fax) (086) 546 0579, (email) murchellin.s@greenmined.co.za should you require any additional information.

Kind Regards/Vriendelike Groete Anel Olivier Project Administrator



Tel: 021 851 2673
Cell: 067 417 2654
Fax: 086 546 0579
www.greenmined.com

106 Baker Square, Paardevlei
De Beers Avenue
Somerset West
7130

Suite 62, Private Bag x15
Somerset West, 7129

"the goal isn't to live forever, it is to protect a planet that will"

From: Microsoft Outlook

<MicrosoftExchange329e71ec88ae4615bbc36ab6ce41109e@rbx.raubex.com>
To:
mm@skdm.co.za; manager@skdm.co.za; derickw@beaufortwestmun.co.za;

valenciag@beaufortwestmun.co.za; bwmmayor@beaufortwestmun.co.za;

siasreynolds@yahoo.com; waseefa.dhansay@westerncape.gov.za; ceoheritage@westerncape.gov.za; aduffell-canham@capenature.co.za;

iadams@capenature.co.za; dgeldenhuys@capenature.co.za; ecloete@capenature.co.za; estuaries@capenature.co.za;

landusegeorge@capenature.co.za; cfordham@capenature.co.za; msimons@capenature.co.za; cor.vanderwalt@westerncape.gov.za;

info@elsenburg.com; gizellevw@elsenburg.com; MashuduMa@Dalrrd.gov.za; phyllisp@elsenburg.com; FAlbertus@dffe.gov.za; Nbpillay@dffe.gov.za; Uvbloem@dffe.gov.za; jedutoit@environment.gov.za; bcadmin@dffe.gov.za; slekota@dffe.gov.za; TMbambo@dffe.gov.za; pkershaw@dffe.gov.za; RossS2

@dws.gov.za; Ngxebas@dws.gov.za; MpumelaN@dws.gov.za; DweniN@dws.gov.za;

ecohead@westerncape.gov.za; Adri.LaMeyer@westerncape.gov.za;

ayesha. hamdulay@westerncape.gov.za; Andre.oosthuizen@westerncape.gov.za;

Danie.Swanepoel@westerncape.gov.za;

DEADPEIAAdmin.George@westerncape.gov.za;

Robert.Macdonald@westerncape.gov.za; carol.benadie@westerncape.gov.za; Jacqui.Gooch@westerncape.gov.za; vanessa.stoffels@westerncape.gov.za; carinne.muller@westerncape.gov.za; HOD.Infrastructure@westerncape.gov.za; Wilmari.Immelman@westerncape.gov.za; Xander.Smuts@westerncape.gov.za;

Evan.Burger@westerncape.gov.za; devlin.fortuin@westerncape.gov.za; Candice.VanReenen@labour.gov.za; Fezeka.Ngalo@LABOUR.gov.za; lubabalo.mbekeni@dalrrd.gov.za; Maroeda.johnson@dalrrd.gov.za; Kholeka.Ngonyama@dalrrd.gov.za; Laelee.ScharnickVlok@dalrrd.gov.za;

RJanseVanRensburg@dalrrd.gov.za; Nicole Abrahams (WR)

**Sent:** Friday, 16 May 2025 08:37

**Subject:** Relayed: DBAR Notice WC 30/5/1/3/2/10361MP Stakeholders

## Delivery to these recipients or groups is complete, but no delivery notification was sent by the destination server:

mm@skdm.co.za (mm@skdm.co.za)

manager@skdm.co.za (manager@skdm.co.za)

derickw@beaufortwestmun.co.za (derickw@beaufortwestmun.co.za)

valenciag@beaufortwestmun.co.za (valenciag@beaufortwestmun.co.za)

<u>bwmmayor@beaufortwestmun.co.za</u> (<u>bwmmayor@beaufortwestmun.co.za</u>)

siasreynolds@yahoo.com (siasreynolds@yahoo.com)

waseefa.dhansay@westerncape.gov.za (waseefa.dhansay@westerncape.gov.za)

ceoheritage@westerncape.gov.za (ceoheritage@westerncape.gov.za)

aduffell-canham@capenature.co.za (aduffell-canham@capenature.co.za)

iadams@capenature.co.za (iadams@capenature.co.za)

dgeldenhuys@capenature.co.za (dgeldenhuys@capenature.co.za) ecloete@capenature.co.za (ecloete@capenature.co.za) estuaries@capenature.co.za (estuaries@capenature.co.za) landusegeorge@capenature.co.za (landusegeorge@capenature.co.za) cfordham@capenature.co.za (cfordham@capenature.co.za) msimons@capenature.co.za (msimons@capenature.co.za) cor.vanderwalt@westerncape.gov.za (cor.vanderwalt@westerncape.gov.za) info@elsenburg.com (info@elsenburg.com) gizellevw@elsenburg.com (gizellevw@elsenburg.com) MashuduMa@Dalrrd.gov.za (MashuduMa@Dalrrd.gov.za) phyllisp@elsenburg.com (phyllisp@elsenburg.com) FAlbertus@dffe.gov.za (FAlbertus@dffe.gov.za) Nbpillay@dffe.gov.za (Nbpillay@dffe.gov.za) Uvbloem@dffe.gov.za (Uvbloem@dffe.gov.za) jedutoit@environment.gov.za (jedutoit@environment.gov.za) bcadmin@dffe.gov.za (bcadmin@dffe.gov.za) slekota@dffe.gov.za (slekota@dffe.gov.za) TMbambo@dffe.gov.za (TMbambo@dffe.gov.za) pkershaw@dffe.gov.za (pkershaw@dffe.gov.za) RossS2@dws.gov.za (RossS2@dws.gov.za) Ngxebas@dws.gov.za (Ngxebas@dws.gov.za) MpumelaN@dws.gov.za (MpumelaN@dws.gov.za) DweniN@dws.gov.za (DweniN@dws.gov.za) ecohead@westerncape.gov.za (ecohead@westerncape.gov.za) Adri.LaMeyer@westerncape.gov.za (Adri.LaMeyer@westerncape.gov.za) ayesha.hamdulay@westerncape.gov.za (ayesha.hamdulay@westerncape.gov.za) Andre.oosthuizen@westerncape.gov.za (Andre.oosthuizen@westerncape.gov.za) <u>Danie.Swanepoel@westerncape.gov.za</u> (<u>Danie.Swanepoel@westerncape.gov.za</u>) DEADPEIAAdmin.George@westerncape.gov.za) Robert.Macdonald@westerncape.gov.za (Robert.Macdonald@westerncape.gov.za)

carol.benadie@westerncape.gov.za (carol.benadie@westerncape.gov.za)

<u>Jacqui.Gooch@westerncape.gov.za</u> (<u>Jacqui.Gooch@westerncape.gov.za</u>)

vanessa.stoffels@westerncape.gov.za (vanessa.stoffels@westerncape.gov.za)

carinne.muller@westerncape.gov.za (carinne.muller@westerncape.gov.za)

HOD.Infrastructure@westerncape.gov.za (HOD.Infrastructure@westerncape.gov.za)

Wilmari.Immelman@westerncape.gov.za (Wilmari.Immelman@westerncape.gov.za)

Xander.Smuts@westerncape.gov.za (Xander.Smuts@westerncape.gov.za)

Evan.Burger@westerncape.gov.za (Evan.Burger@westerncape.gov.za)

devlin.fortuin@westerncape.gov.za (devlin.fortuin@westerncape.gov.za)

Candice.VanReenen@labour.gov.za (Candice.VanReenen@labour.gov.za)

Fezeka.Ngalo@LABOUR.gov.za (Fezeka.Ngalo@LABOUR.gov.za)

lubabalo.mbekeni@dalrrd.gov.za (lubabalo.mbekeni@dalrrd.gov.za)

Maroeda.johnson@dalrrd.gov.za (Maroeda.johnson@dalrrd.gov.za)

Kholeka.Ngonyama@dalrrd.gov.za (Kholeka.Ngonyama@dalrrd.gov.za)

Laelee.ScharnickVlok@dalrrd.gov.za (Laelee.ScharnickVlok@dalrrd.gov.za)

RJanseVanRensburg@dalrrd.gov.za (RJanseVanRensburg@dalrrd.gov.za)

Nicole Abrahams (WR) (AbrahamsN@nra.co.za)

Subject: DBAR Notice WC 30/5/1/3/2/10361MP Stakeholders

 $\checkmark$ 

DBAR Notice WC 30/5/1/3/2/1036...

4.

## PROOF OF CORRESPONDENCE WITH MR W DHANSAY OF HERITAGE WESTERN CAPE ON THE 16TH OF MAY 2025

From: Greenmined Comments

Sent: Friday, 16 May 2025 08:37

**To:** mm@skdm.co.za; manager@skdm.co.za; derickw@beaufortwestmun.co.za;

valenciag@beaufortwestmun.co.za; bwmmayor@beaufortwestmun.co.za;

siasreynolds@yahoo.com; waseefa.dhansay@westerncape.gov.za; ceoheritage@westerncape.gov.za; aduffell-canham@capenature.co.za;

iadams@capenature.co.za; dgeldenhuys@capenature.co.za; ecloete@capenature.co.za; estuaries@capenature.co.za;

landusegeorge@capenature.co.za; cfordham@capenature.co.za; msimons@capenature.co.za; cor.vanderwalt@westerncape.gov.za;

info@elsenburg.com; gizellevw@elsenburg.com; MashuduMa@Dalrrd.gov.za; phyllisp@elsenburg.com; FAlbertus@dffe.gov.za; Nbpillay@dffe.gov.za; Uvbloem@dffe.gov.za; jedutoit@environment.gov.za; bcadmin@dffe.gov.za; slekota@dffe.gov.za; TMbambo@dffe.gov.za; pkershaw@dffe.gov.za; RossS2

@dws.gov.za; Ngxebas@dws.gov.za; MpumelaN@dws.gov.za; DweniN@dws.gov.za;

ecohead@westerncape.gov.za; Adri.LaMeyer@westerncape.gov.za;

ayesha. hamdulay@westerncape.gov.za; Andre.oosthuizen@westerncape.gov.za;

Danie.Swanepoel@westerncape.gov.za;

DEADPEIAAdmin.George@westerncape.gov.za;

Robert.Macdonald@westerncape.gov.za; carol.benadie@westerncape.gov.za; Jacqui.Gooch@westerncape.gov.za; vanessa.stoffels@westerncape.gov.za; carinne.muller@westerncape.gov.za; HOD.Infrastructure@westerncape.gov.za; Wilmari.Immelman@westerncape.gov.za; Xander.Smuts@westerncape.gov.za;

Evan.Burger@westerncape.gov.za; devlin.fortuin@westerncape.gov.za; Candice.VanReenen@labour.gov.za; Fezeka.Ngalo@LABOUR.gov.za; lubabalo.mbekeni@dalrrd.gov.za; Maroeda.johnson@dalrrd.gov.za; Kholeka.Ngonyama@dalrrd.gov.za; Laelee.ScharnickVlok@dalrrd.gov.za;

RJanseVanRensburg@dalrrd.gov.za; Nicole Abrahams (WR)

**Subject:** DBAR Notice WC 30/5/1/3/2/10361MP Stakeholders

**Attachments:** DBAR Notice - CZ Sand Mine.pdf

RE: NOTICE OF THE DRAFT BASIC ASSESSMENT REPORT AND ENVIRONMENTAL MANAGEMENT PROGRAMME FOR A MINING PERMIT APPLICATION IN TERMS OF THE MINERALS AND PETROLEUM RESOURCES DEVELOPMENT ACT, 2002 (ACT NO 28 OF 2002) (MPRDA), THE NATIONAL ENVIRONMENTAL MANAGEMENT ACT, 1998 (ACT 107 OF 1998) (NEMA), AND THE ENVIRONMENTAL IMPACT ASSESSMENT REGULATIONS, 2014 (AS AMENDED) (EIA REGULATIONS) SUBMITTED BY CZ SAND MINE (PTY) LTD. REFERENCE NUMBER: WC30/5/1/3/2/10361MP

The Draft Basic Assessment Report (DBAR) with Environmental Management Programme (EMPR), for the proposed mining of sand on a portion of the remaining portion of the Farm Rhenosterkop no 155, Registration Division of Beaufort West, the Western Cape Province, is now available for your perusal. A copy of the document can be obtained from Greenmined Environmental (Pty) Ltd upon request or downloaded from the company website at <a href="https://www.greenmined.com/mining-permits/">https://www.greenmined.com/mining-permits/</a>.

Should you be interested your comments are kindly requested on the DBAR & EMPR. A thirty-day commenting period, ending on **17 June 2025**, will be allowed for comments. Your comments must be in writing and can be submitted via e-mail and/or post.

Please do not hesitate to contact us in the event of any uncertainties and please ensure that your contact details are included with your comments.

If we do not receive any comments from you before the end of the commenting period, it will be accepted that you do not have any additional objections/comments about the project. We trust that you find it in order and kindly await your comments on this report.

Kindly contact Murchellin Saal at (076) 792 6327 or Tel (021) 851 2673, (Fax) (086) 546 0579, (email) murchellin.s@greenmined.co.za should you require any additional information.

Kind Regards/Vriendelike Groete Anel Olivier Project Administrator



Tel: 021 851 2673
Cell: 067 417 2654
Fax: 086 546 0579
www.greenmined.com

106 Baker Square, Paardevlei
De Beers Avenue
Somerset West
7130

Suite 62, Private Bag x15
Somerset West, 7129

"the goal isn't to live forever, it is to protect a planet that will"

From: Microsoft Outlook

<MicrosoftExchange329e71ec88ae4615bbc36ab6ce41109e@rbx.raubex.com>
To:
mm@skdm.co.za; manager@skdm.co.za; derickw@beaufortwestmun.co.za;

valenciag@beaufortwestmun.co.za; bwmmayor@beaufortwestmun.co.za;

siasreynolds@yahoo.com; waseefa.dhansay@westerncape.gov.za; ceoheritage@westerncape.gov.za; aduffell-canham@capenature.co.za;

iadams@capenature.co.za; dgeldenhuys@capenature.co.za; ecloete@capenature.co.za; estuaries@capenature.co.za;

landusegeorge@capenature.co.za; cfordham@capenature.co.za; msimons@capenature.co.za; cor.vanderwalt@westerncape.gov.za;

info@elsenburg.com; gizellevw@elsenburg.com; MashuduMa@Dalrrd.gov.za; phyllisp@elsenburg.com; FAlbertus@dffe.gov.za; Nbpillay@dffe.gov.za; Uvbloem@dffe.gov.za; jedutoit@environment.gov.za; bcadmin@dffe.gov.za; slekota@dffe.gov.za; TMbambo@dffe.gov.za; pkershaw@dffe.gov.za; RossS2

@dws.gov.za; Ngxebas@dws.gov.za; MpumelaN@dws.gov.za; DweniN@dws.gov.za;

ecohead@westerncape.gov.za; Adri.LaMeyer@westerncape.gov.za;

ayesha. hamdulay@westerncape.gov.za; Andre.oosthuizen@westerncape.gov.za;

Danie.Swanepoel@westerncape.gov.za;

DEADPEIAAdmin.George@westerncape.gov.za;

Robert.Macdonald@westerncape.gov.za; carol.benadie@westerncape.gov.za; Jacqui.Gooch@westerncape.gov.za; vanessa.stoffels@westerncape.gov.za; carinne.muller@westerncape.gov.za; HOD.Infrastructure@westerncape.gov.za; Wilmari.Immelman@westerncape.gov.za; Xander.Smuts@westerncape.gov.za;

Evan.Burger@westerncape.gov.za; devlin.fortuin@westerncape.gov.za; Candice.VanReenen@labour.gov.za; Fezeka.Ngalo@LABOUR.gov.za; lubabalo.mbekeni@dalrrd.gov.za; Maroeda.johnson@dalrrd.gov.za; Kholeka.Ngonyama@dalrrd.gov.za; Laelee.ScharnickVlok@dalrrd.gov.za;

RJanseVanRensburg@dalrrd.gov.za; Nicole Abrahams (WR)

**Sent:** Friday, 16 May 2025 08:37

**Subject:** Relayed: DBAR Notice WC 30/5/1/3/2/10361MP Stakeholders

## Delivery to these recipients or groups is complete, but no delivery notification was sent by the destination server:

mm@skdm.co.za (mm@skdm.co.za)

manager@skdm.co.za (manager@skdm.co.za)

derickw@beaufortwestmun.co.za (derickw@beaufortwestmun.co.za)

valenciag@beaufortwestmun.co.za (valenciag@beaufortwestmun.co.za)

<u>bwmmayor@beaufortwestmun.co.za</u> (<u>bwmmayor@beaufortwestmun.co.za</u>)

siasreynolds@yahoo.com (siasreynolds@yahoo.com)

waseefa.dhansay@westerncape.gov.za (waseefa.dhansay@westerncape.gov.za)

ceoheritage@westerncape.gov.za (ceoheritage@westerncape.gov.za)

aduffell-canham@capenature.co.za (aduffell-canham@capenature.co.za)

iadams@capenature.co.za (iadams@capenature.co.za)

dgeldenhuys@capenature.co.za (dgeldenhuys@capenature.co.za) ecloete@capenature.co.za (ecloete@capenature.co.za) estuaries@capenature.co.za (estuaries@capenature.co.za) landusegeorge@capenature.co.za (landusegeorge@capenature.co.za) cfordham@capenature.co.za (cfordham@capenature.co.za) msimons@capenature.co.za (msimons@capenature.co.za) cor.vanderwalt@westerncape.gov.za (cor.vanderwalt@westerncape.gov.za) info@elsenburg.com (info@elsenburg.com) gizellevw@elsenburg.com (gizellevw@elsenburg.com) MashuduMa@Dalrrd.gov.za (MashuduMa@Dalrrd.gov.za) phyllisp@elsenburg.com (phyllisp@elsenburg.com) FAlbertus@dffe.gov.za (FAlbertus@dffe.gov.za) Nbpillay@dffe.gov.za (Nbpillay@dffe.gov.za) Uvbloem@dffe.gov.za (Uvbloem@dffe.gov.za) jedutoit@environment.gov.za (jedutoit@environment.gov.za) bcadmin@dffe.gov.za (bcadmin@dffe.gov.za) slekota@dffe.gov.za (slekota@dffe.gov.za) TMbambo@dffe.gov.za (TMbambo@dffe.gov.za) pkershaw@dffe.gov.za (pkershaw@dffe.gov.za) RossS2@dws.gov.za (RossS2@dws.gov.za) Ngxebas@dws.gov.za (Ngxebas@dws.gov.za) MpumelaN@dws.gov.za (MpumelaN@dws.gov.za) DweniN@dws.gov.za (DweniN@dws.gov.za) ecohead@westerncape.gov.za (ecohead@westerncape.gov.za) Adri.LaMeyer@westerncape.gov.za (Adri.LaMeyer@westerncape.gov.za) ayesha.hamdulay@westerncape.gov.za (ayesha.hamdulay@westerncape.gov.za) Andre.oosthuizen@westerncape.gov.za (Andre.oosthuizen@westerncape.gov.za) <u>Danie.Swanepoel@westerncape.gov.za</u> (<u>Danie.Swanepoel@westerncape.gov.za</u>) DEADPEIAAdmin.George@westerncape.gov.za) Robert.Macdonald@westerncape.gov.za (Robert.Macdonald@westerncape.gov.za)

carol.benadie@westerncape.gov.za (carol.benadie@westerncape.gov.za)

<u>Jacqui.Gooch@westerncape.gov.za</u> (<u>Jacqui.Gooch@westerncape.gov.za</u>)

vanessa.stoffels@westerncape.gov.za (vanessa.stoffels@westerncape.gov.za)

carinne.muller@westerncape.gov.za (carinne.muller@westerncape.gov.za)

HOD.Infrastructure@westerncape.gov.za (HOD.Infrastructure@westerncape.gov.za)

Wilmari.Immelman@westerncape.gov.za (Wilmari.Immelman@westerncape.gov.za)

Xander.Smuts@westerncape.gov.za (Xander.Smuts@westerncape.gov.za)

Evan.Burger@westerncape.gov.za (Evan.Burger@westerncape.gov.za)

devlin.fortuin@westerncape.gov.za (devlin.fortuin@westerncape.gov.za)

Candice.VanReenen@labour.gov.za (Candice.VanReenen@labour.gov.za)

Fezeka.Ngalo@LABOUR.gov.za (Fezeka.Ngalo@LABOUR.gov.za)

lubabalo.mbekeni@dalrrd.gov.za (lubabalo.mbekeni@dalrrd.gov.za)

Maroeda.johnson@dalrrd.gov.za (Maroeda.johnson@dalrrd.gov.za)

Kholeka.Ngonyama@dalrrd.gov.za (Kholeka.Ngonyama@dalrrd.gov.za)

Laelee.ScharnickVlok@dalrrd.gov.za (Laelee.ScharnickVlok@dalrrd.gov.za)

RJanseVanRensburg@dalrrd.gov.za (RJanseVanRensburg@dalrrd.gov.za)

Nicole Abrahams (WR) (AbrahamsN@nra.co.za)

Subject: DBAR Notice WC 30/5/1/3/2/10361MP Stakeholders

 $\checkmark$ 

DBAR Notice WC 30/5/1/3/2/1036...

### PROOF OF CORRESPONDENCE WITH MRS A DUFFELL-CANHAM FROM CAPE NATURE WESTERN CAPE REGION ON THE 16TH OF MAY 2025

From: Greenmined Comments

Sent: Friday, 16 May 2025 08:37

**To:** mm@skdm.co.za; manager@skdm.co.za; derickw@beaufortwestmun.co.za;

valenciag@beaufortwestmun.co.za; bwmmayor@beaufortwestmun.co.za;

siasreynolds@yahoo.com; waseefa.dhansay@westerncape.gov.za; ceoheritage@westerncape.gov.za; aduffell-canham@capenature.co.za;

iadams@capenature.co.za; dgeldenhuys@capenature.co.za; ecloete@capenature.co.za; estuaries@capenature.co.za;

landusegeorge@capenature.co.za; cfordham@capenature.co.za; msimons@capenature.co.za; cor.vanderwalt@westerncape.gov.za;

info@elsenburg.com; gizellevw@elsenburg.com; MashuduMa@Dalrrd.gov.za; phyllisp@elsenburg.com; FAlbertus@dffe.gov.za; Nbpillay@dffe.gov.za; Uvbloem@dffe.gov.za; jedutoit@environment.gov.za; bcadmin@dffe.gov.za; slekota@dffe.gov.za; TMbambo@dffe.gov.za; pkershaw@dffe.gov.za; RossS2

@dws.gov.za; Ngxebas@dws.gov.za; MpumelaN@dws.gov.za; DweniN@dws.gov.za;

ecohead@westerncape.gov.za; Adri.LaMeyer@westerncape.gov.za;

ayesha. hamdulay@westerncape.gov.za; Andre.oosthuizen@westerncape.gov.za;

Danie.Swanepoel@westerncape.gov.za;

DEADPEIAAdmin.George@westerncape.gov.za;

Robert.Macdonald@westerncape.gov.za; carol.benadie@westerncape.gov.za; Jacqui.Gooch@westerncape.gov.za; vanessa.stoffels@westerncape.gov.za; carinne.muller@westerncape.gov.za; HOD.Infrastructure@westerncape.gov.za; Wilmari.Immelman@westerncape.gov.za; Xander.Smuts@westerncape.gov.za;

Evan.Burger@westerncape.gov.za; devlin.fortuin@westerncape.gov.za; Candice.VanReenen@labour.gov.za; Fezeka.Ngalo@LABOUR.gov.za; lubabalo.mbekeni@dalrrd.gov.za; Maroeda.johnson@dalrrd.gov.za; Kholeka.Ngonyama@dalrrd.gov.za; Laelee.ScharnickVlok@dalrrd.gov.za;

RJanseVanRensburg@dalrrd.gov.za; Nicole Abrahams (WR)

**Subject:** DBAR Notice WC 30/5/1/3/2/10361MP Stakeholders

**Attachments:** DBAR Notice - CZ Sand Mine.pdf

RE: NOTICE OF THE DRAFT BASIC ASSESSMENT REPORT AND ENVIRONMENTAL MANAGEMENT PROGRAMME FOR A MINING PERMIT APPLICATION IN TERMS OF THE MINERALS AND PETROLEUM RESOURCES DEVELOPMENT ACT, 2002 (ACT NO 28 OF 2002) (MPRDA), THE NATIONAL ENVIRONMENTAL MANAGEMENT ACT, 1998 (ACT 107 OF 1998) (NEMA), AND THE ENVIRONMENTAL IMPACT ASSESSMENT REGULATIONS, 2014 (AS AMENDED) (EIA REGULATIONS) SUBMITTED BY CZ SAND MINE (PTY) LTD. REFERENCE NUMBER: WC30/5/1/3/2/10361MP

The Draft Basic Assessment Report (DBAR) with Environmental Management Programme (EMPR), for the proposed mining of sand on a portion of the remaining portion of the Farm Rhenosterkop no 155, Registration Division of Beaufort West, the Western Cape Province, is now available for your perusal. A copy of the document can be obtained from Greenmined Environmental (Pty) Ltd upon request or downloaded from the company website at <a href="https://www.greenmined.com/mining-permits/">https://www.greenmined.com/mining-permits/</a>.

Should you be interested your comments are kindly requested on the DBAR & EMPR. A thirty-day commenting period, ending on **17 June 2025**, will be allowed for comments. Your comments must be in writing and can be submitted via e-mail and/or post.

Please do not hesitate to contact us in the event of any uncertainties and please ensure that your contact details are included with your comments.

RE: NOTICE OF THE DRAFT BASIC ASSESSMENT REPORT AND ENVIRONMENTAL MANAGEMENT PROGRAMME FOR A MINING PERMIT APPLICATION IN TERMS OF THE MINERALS AND PETROLEUM RESOURCES DEVELOPMENT ACT, 2002 (ACT NO 28 OF 2002) (MPRDA), THE NATIONAL ENVIRONMENTAL MANAGEMENT ACT, 1998 (ACT 107 OF 1998) (NEMA), AND THE ENVIRONMENTAL IMPACT ASSESSMENT REGULATIONS, 2014 (AS AMENDED) (EIA REGULATIONS) SUBMITTED BY CZ SAND MINE (PTY) LTD. REFERENCE NUMBER: WC30/5/1/3/2/10361MP

The Draft Basic Assessment Report (DBAR) with Environmental Management Programme (EMPR), for the proposed mining of sand on a portion of the remaining portion of the Farm Rhenosterkop no 155, Registration Division of Beaufort West, the Western Cape Province, is now available for your perusal. A copy of the document can be obtained from Greenmined Environmental (Pty) Ltd upon request or downloaded from the company website at <a href="https://www.greenmined.com/mining-permits/">https://www.greenmined.com/mining-permits/</a>.

Should you be interested your comments are kindly requested on the DBAR & EMPR. A thirty-day commenting period, ending on 17 June 2025, will be allowed for comments. Your comments must be in writing and can be submitted via e-mail and/or post.

Please do not hesitate to contact us in the event of any uncertainties and please ensure that your contact details are included with your comments.

If we do not receive any comments from you before the end of the commenting period, it will be accepted that you do not have any additional objections/comments about the project. We trust that you find it in order and kindly await your comments on this report.

Kindly contact Murchellin Saal at (076) 792 6327 or Tel (021) 851 2673, (Fax) (086) 546 0579, (email) murchellin.s@greenmined.co.za should you require any additional information.

Kind Regards/Vriendelike Groete
Anel Olivier



Tel: 021 851 2673
Cell: 067 417 2654
Fax: 086 546 0579
www.greenmined.com

106 Baker Square, Paardevlei De Beers Avenue Somerset West 7130

Suite 62, Private Bag x15 Somerset West, 7129

"the goal isn't to live forever, it is to protect a planet that will"

CapeNature Disclaimer: This electronic message and any attachments is intended for the addressee only and is confidential and privileged. If you have received this message in error, please delete it and notify the sender. If the reader of this message is not the intended recipient, you are hereby notified that any unauthorised use, copying, or dissemination is prohibited. CapeNature shall not be liable for the message if altered, changed, or falsified. Any unauthorised disclosure may be unlawful. CapeNature does not warrant that this message or any attachment is free of viruses. CapeNature accepts no liability or legal responsibility for any damages resulting directly or indirectly from accessing this electronic message or the attachment.

From: Ismat Adams <iadams@capenature.co.za>

**Sent:** Thursday, 22 May 2025 09:49 **To:** Greenmined Comments

**Subject:** RE: DBAR Notice WC 30/5/1/3/2/10361MP Stakeholders **Attachments:** Land Use application map for consultants 2025.jpeg

Good day

Please see attached regarding the relevant officials for commenting per municipality

Kind regards,

Ismat Adams
Land-Use Scientist | Landscape West
Conservation Operations
t: 087 087 3188



From: Greenmined Comments < comments@greenmined.co.za>

Sent: Friday, 16 May 2025 08:37

To: mm@skdm.co.za; manager@skdm.co.za; derickw@beaufortwestmun.co.za;

valenciag@beaufortwestmun.co.za; bwmmayor@beaufortwestmun.co.za; siasreynolds@yahoo.com;

waseefa.dhansay@westerncape.gov.za; ceoheritage@westerncape.gov.za; Alana Duffell-Canham <aduffell-

canham@capenature.co.za>; Ismat Adams <iadams@capenature.co.za>; Deon Geldenhuys

<dgeldenhuys@capenature.co.za>; Elbe Cloete <ecloete@capenature.co.za>; Pierre de Villiers

<estuaries@capenature.co.za>; landusegeorge@capenature.co.za; cfordham@capenature.co.za; Megan Simons

<msimons@capenature.co.za>; cor.vanderwalt@westerncape.gov.za; info@elsenburg.com;

gizellevw@elsenburg.com; MashuduMa@Dalrrd.gov.za; phyllisp@elsenburg.com; FAlbertus@dffe.gov.za;

Nbpillay@dffe.gov.za; Uvbloem@dffe.gov.za; jedutoit@environment.gov.za; bcadmin@dffe.gov.za;

slekota@dffe.gov.za; TMbambo@dffe.gov.za; pkershaw@dffe.gov.za; RossS2@dws.gov.za;

Ngxebas@dws.gov.za; MpumelaN@dws.gov.za; DweniN@dws.gov.za; ecohead@westerncape.gov.za;

Adri.LaMeyer@westerncape.gov.za; ayesha.hamdulay@westerncape.gov.za;

Andre.oosthuizen@westerncape.gov.za; Danie.Swanepoel@westerncape.gov.za;

DEADPEIAAdmin.George@westerncape.gov.za; Robert.Macdonald@westerncape.gov.za;

carol.benadie@westerncape.gov.za; Jacqui.Gooch@westerncape.gov.za; vanessa.stoffels@westerncape.gov.za;

carinne.muller@westerncape.gov.za; HOD.Infrastructure@westerncape.gov.za;

Wilmari.Immelman@westerncape.gov.za; Xander.Smuts@westerncape.gov.za;

Evan.Burger@westerncape.gov.za; devlin.fortuin@westerncape.gov.za; Candice.VanReenen@labour.gov.za;

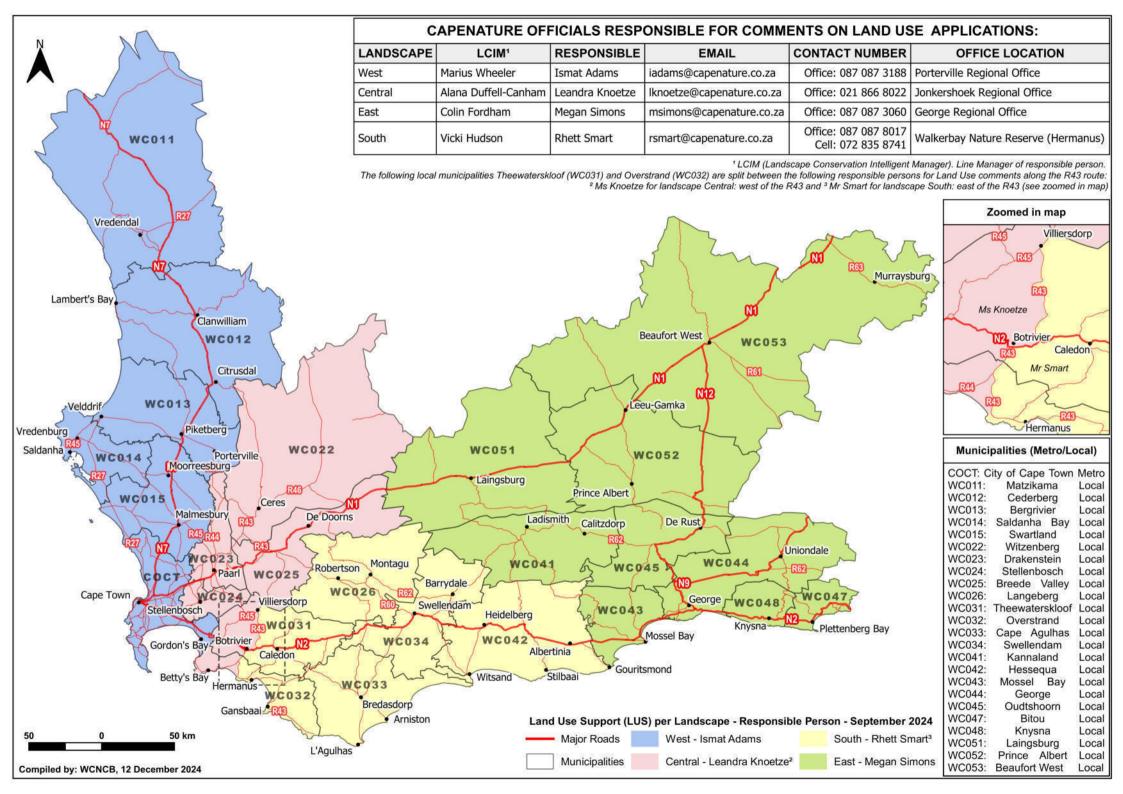
Fezeka.Ngalo@LABOUR.gov.za; lubabalo.mbekeni@dalrrd.gov.za; Maroeda.johnson@dalrrd.gov.za;

Kholeka.Ngonyama@dalrrd.gov.za; Laelee.ScharnickVlok@dalrrd.gov.za; RJanseVanRensburg@dalrrd.gov.za;

Nicole Abrahams (WR) < Abrahams N@nra.co.za >

Subject: DBAR Notice WC 30/5/1/3/2/10361MP Stakeholders

**CAUTION:** This is an external email and may be malicious. Please take care when clicking links or opening attachments. If in any doubt, Report the Message.



From: Ismat Adams <iadams@capenature.co.za>

**To:** Greenmined Comments **Sent:** Thursday, 22 May 2025 09:42

**Subject:** Read: DBAR Notice WC 30/5/1/3/2/10361MP Stakeholders

#### Your message

To: Ismat Adams

Subject: DBAR Notice WC 30/5/1/3/2/10361MP Stakeholders

Sent: Friday, May 16, 2025 8:36:48 AM (UTC+02:00) Harare, Pretoria

was read on Thursday, May 22, 2025 9:41:32 AM (UTC+02:00) Harare, Pretoria.

#### **Ismat Adams**

Land-Use Scientist | Landscape West Conservation Operations t: 087 087 3188

Disclaimer: This electronic message and any attachments is intended for the addressee only and is confidential and privileged. If you have received this message in error please delete it and notify the sender. If the reader of this message is not the intended recipient, you are hereby notified that any unauthorised use, copying or dissemination, is prohibited. CapeNature shall not be liable for the message if altered changed or falsified. Any unauthorized disclosure may be unlawful. CapeNature does not warrant that this message or any attachment is free of viruses. CapeNature accepts no liability or legal responsibility for any damages resulting directly or indirectly from accessing this electronic message or the attachment

From: Greenmined Comments

Sent: Thursday, 22 May 2025 11:54

To: iadams@capenature.co.za

Cc: Murchellin Saal

**Subject:** FW: DBAR Notice WC 30/5/1/3/2/10361MP Stakeholders **Attachments:** Land Use application map for consultants 2025.jpeg

Dear Mr Adams,

Thank you for your email, and valued input.

I can confirm that Mr Fordham and Ms Simons responsible for the eastern region were contacted as well.

If you can be so kind as to advise if you wish to be excluded from further communication on this project?

Warm regards, Anel

Kind Regards/Vriendelike Groete Anel Olivier



Tel: 021 851 2673 Cell: 067 417 2654 Fax: 086 546 0579 www.greenmined.com

106 Baker Square, Paardevlei De Beers Avenue Somerset West 7130

Suite 62, Private Bag x15 Somerset West, 7129

"the goal isn't to live forever, it is to protect a planet that will"

From: Ismat Adams <iadams@capenature.co.za>

Sent: Thursday, 22 May 2025 09:49

**To:** Greenmined Comments < comments@greenmined.co.za> **Subject:** RE: DBAR Notice WC 30/5/1/3/2/10361MP Stakeholders

Good day

Please see attached regarding the relevant officials for commenting per municipality

Kind regards,

Ismat Adams
Land-Use Scientist | Landscape West
Conservation Operations
t: 087 087 3188

From: Ismat Adams <iadams@capenature.co.za>

**Sent:** Thursday, 22 May 2025 11:58 **To:** Greenmined Comments

Cc: Murchellin Saal

**Subject:** RE: DBAR Notice WC 30/5/1/3/2/10361MP Stakeholders

Dear Anel

You may remove me from communication for this project

**Thanks** 

Ismat Adams
Land-Use Scientist | Landscape West
Conservation Operations
t: 087 087 3188



From: Greenmined Comments < comments@greenmined.co.za>

Sent: Thursday, 22 May 2025 11:54

To: Ismat Adams <iadams@capenature.co.za>

Cc: Murchellin Saal < Murchellin. S@greenmined.co.za>

Subject: FW: DBAR Notice WC 30/5/1/3/2/10361MP Stakeholders

or open

**CAUTION:** This is an external email and may be malicious. Please take care when clicking links or opening attachments. If in any doubt, Report the Message.

Dear Mr Adams,

Thank you for your email, and valued input.

I can confirm that Mr Fordham and Ms Simons responsible for the eastern region were contacted as well.

If you can be so kind as to advise if you wish to be excluded from further communication on this project?

Warm regards,

Anel

Kind Regards/Vriendelike Groete Anel Olivier Project Administrator

From: Greenmined Comments

Sent: Thursday, 22 May 2025 12:29

To: Ismat Adams
Cc: Murchellin Saal

Subject: RE: DBAR Notice WC 30/5/1/3/2/10361MP Stakeholders

Dear Sir,

Noted, will do.

Thank you for verifying.

Kind Regards/Vriendelike Groete Anel Olivier

**Project Administrator** 



Tel: 021 851 2673 Cell: 067 417 2654 Fax: 086 546 0579 www.greenmined.com

106 Baker Square, Paardevlei De Beers Avenue Somerset West 7130

Suite 62, Private Bag x15 Somerset West, 7129

"the goal isn't to live forever, it is to protect a planet that will"

From: Ismat Adams <iadams@capenature.co.za>

**Sent:** Thursday, 22 May 2025 11:58

**To:** Greenmined Comments < comments@greenmined.co.za>

Cc: Murchellin Saal < Murchellin. S@greenmined.co.za>

Subject: RE: DBAR Notice WC 30/5/1/3/2/10361MP Stakeholders

Dear Anel

You may remove me from communication for this project

**Thanks** 

Ismat Adams
Land-Use Scientist | Landscape West
Conservation Operations
t: 087 087 3188



From: Microsoft Outlook

<MicrosoftExchange329e71ec88ae4615bbc36ab6ce41109e@rbx.raubex.com>

To: Ismat Adams

**Sent:** Thursday, 22 May 2025 12:29

**Subject:** Relayed: RE: DBAR Notice WC 30/5/1/3/2/10361MP Stakeholders

## Delivery to these recipients or groups is complete, but no delivery notification was sent by the destination server:

Ismat Adams (iadams@capenature.co.za)

Subject: RE: DBAR Notice WC 30/5/1/3/2/10361MP Stakeholders

 $\checkmark$ 

RE: DBAR Notice WC 30/5/1/3/2/...

# PROOF OF CORRESPONDENCE WITH MS M SIMONS FROM CAPE NATURE GEORGE REGION ON THE 16TH OF MAY 2025

From: Greenmined Comments

Sent: Friday, 16 May 2025 08:37

**To:** mm@skdm.co.za; manager@skdm.co.za; derickw@beaufortwestmun.co.za;

valenciag@beaufortwestmun.co.za; bwmmayor@beaufortwestmun.co.za;

siasreynolds@yahoo.com; waseefa.dhansay@westerncape.gov.za; ceoheritage@westerncape.gov.za; aduffell-canham@capenature.co.za;

iadams@capenature.co.za; dgeldenhuys@capenature.co.za; ecloete@capenature.co.za; estuaries@capenature.co.za;

landusegeorge@capenature.co.za; cfordham@capenature.co.za; msimons@capenature.co.za; cor.vanderwalt@westerncape.gov.za;

info@elsenburg.com; gizellevw@elsenburg.com; MashuduMa@Dalrrd.gov.za; phyllisp@elsenburg.com; FAlbertus@dffe.gov.za; Nbpillay@dffe.gov.za; Uvbloem@dffe.gov.za; jedutoit@environment.gov.za; bcadmin@dffe.gov.za; slekota@dffe.gov.za; TMbambo@dffe.gov.za; pkershaw@dffe.gov.za; RossS2

@dws.gov.za; Ngxebas@dws.gov.za; MpumelaN@dws.gov.za; DweniN@dws.gov.za;

ecohead@westerncape.gov.za; Adri.LaMeyer@westerncape.gov.za;

ayesha. hamdulay@westerncape.gov.za; Andre.oosthuizen@westerncape.gov.za;

Danie.Swanepoel@westerncape.gov.za;

DEADPEIAAdmin.George@westerncape.gov.za;

Robert.Macdonald@westerncape.gov.za; carol.benadie@westerncape.gov.za; Jacqui.Gooch@westerncape.gov.za; vanessa.stoffels@westerncape.gov.za; carinne.muller@westerncape.gov.za; HOD.Infrastructure@westerncape.gov.za; Wilmari.Immelman@westerncape.gov.za; Xander.Smuts@westerncape.gov.za;

Evan.Burger@westerncape.gov.za; devlin.fortuin@westerncape.gov.za; Candice.VanReenen@labour.gov.za; Fezeka.Ngalo@LABOUR.gov.za; lubabalo.mbekeni@dalrrd.gov.za; Maroeda.johnson@dalrrd.gov.za; Kholeka.Ngonyama@dalrrd.gov.za; Laelee.ScharnickVlok@dalrrd.gov.za;

RJanseVanRensburg@dalrrd.gov.za; Nicole Abrahams (WR)

**Subject:** DBAR Notice WC 30/5/1/3/2/10361MP Stakeholders

**Attachments:** DBAR Notice - CZ Sand Mine.pdf

RE: NOTICE OF THE DRAFT BASIC ASSESSMENT REPORT AND ENVIRONMENTAL MANAGEMENT PROGRAMME FOR A MINING PERMIT APPLICATION IN TERMS OF THE MINERALS AND PETROLEUM RESOURCES DEVELOPMENT ACT, 2002 (ACT NO 28 OF 2002) (MPRDA), THE NATIONAL ENVIRONMENTAL MANAGEMENT ACT, 1998 (ACT 107 OF 1998) (NEMA), AND THE ENVIRONMENTAL IMPACT ASSESSMENT REGULATIONS, 2014 (AS AMENDED) (EIA REGULATIONS) SUBMITTED BY CZ SAND MINE (PTY) LTD. REFERENCE NUMBER: WC30/5/1/3/2/10361MP

The Draft Basic Assessment Report (DBAR) with Environmental Management Programme (EMPR), for the proposed mining of sand on a portion of the remaining portion of the Farm Rhenosterkop no 155, Registration Division of Beaufort West, the Western Cape Province, is now available for your perusal. A copy of the document can be obtained from Greenmined Environmental (Pty) Ltd upon request or downloaded from the company website at <a href="https://www.greenmined.com/mining-permits/">https://www.greenmined.com/mining-permits/</a>.

Should you be interested your comments are kindly requested on the DBAR & EMPR. A thirty-day commenting period, ending on **17 June 2025**, will be allowed for comments. Your comments must be in writing and can be submitted via e-mail and/or post.

Please do not hesitate to contact us in the event of any uncertainties and please ensure that your contact details are included with your comments.

If we do not receive any comments from you before the end of the commenting period, it will be accepted that you do not have any additional objections/comments about the project. We trust that you find it in order and kindly await your comments on this report.

Kindly contact Murchellin Saal at (076) 792 6327 or Tel (021) 851 2673, (Fax) (086) 546 0579, (email) murchellin.s@greenmined.co.za should you require any additional information.

Kind Regards/Vriendelike Groete Anel Olivier Project Administrator



Tel: 021 851 2673
Cell: 067 417 2654
Fax: 086 546 0579
www.greenmined.com

106 Baker Square, Paardevlei
De Beers Avenue
Somerset West
7130

Suite 62, Private Bag x15
Somerset West, 7129

"the goal isn't to live forever, it is to protect a planet that will"

From: Microsoft Outlook

<MicrosoftExchange329e71ec88ae4615bbc36ab6ce41109e@rbx.raubex.com>
To:
mm@skdm.co.za; manager@skdm.co.za; derickw@beaufortwestmun.co.za;

valenciag@beaufortwestmun.co.za; bwmmayor@beaufortwestmun.co.za;

siasreynolds@yahoo.com; waseefa.dhansay@westerncape.gov.za; ceoheritage@westerncape.gov.za; aduffell-canham@capenature.co.za;

iadams@capenature.co.za; dgeldenhuys@capenature.co.za; ecloete@capenature.co.za; estuaries@capenature.co.za;

landusegeorge@capenature.co.za; cfordham@capenature.co.za; msimons@capenature.co.za; cor.vanderwalt@westerncape.gov.za;

info@elsenburg.com; gizellevw@elsenburg.com; MashuduMa@Dalrrd.gov.za; phyllisp@elsenburg.com; FAlbertus@dffe.gov.za; Nbpillay@dffe.gov.za; Uvbloem@dffe.gov.za; jedutoit@environment.gov.za; bcadmin@dffe.gov.za; slekota@dffe.gov.za; TMbambo@dffe.gov.za; pkershaw@dffe.gov.za; RossS2

@dws.gov.za; Ngxebas@dws.gov.za; MpumelaN@dws.gov.za; DweniN@dws.gov.za;

ecohead@westerncape.gov.za; Adri.LaMeyer@westerncape.gov.za;

ayesha. hamdulay@westerncape.gov.za; Andre.oosthuizen@westerncape.gov.za;

Danie.Swanepoel@westerncape.gov.za;

DEADPEIAAdmin.George@westerncape.gov.za;

Robert.Macdonald@westerncape.gov.za; carol.benadie@westerncape.gov.za; Jacqui.Gooch@westerncape.gov.za; vanessa.stoffels@westerncape.gov.za; carinne.muller@westerncape.gov.za; HOD.Infrastructure@westerncape.gov.za; Wilmari.Immelman@westerncape.gov.za; Xander.Smuts@westerncape.gov.za;

Evan.Burger@westerncape.gov.za; devlin.fortuin@westerncape.gov.za; Candice.VanReenen@labour.gov.za; Fezeka.Ngalo@LABOUR.gov.za; lubabalo.mbekeni@dalrrd.gov.za; Maroeda.johnson@dalrrd.gov.za; Kholeka.Ngonyama@dalrrd.gov.za; Laelee.ScharnickVlok@dalrrd.gov.za;

RJanseVanRensburg@dalrrd.gov.za; Nicole Abrahams (WR)

**Sent:** Friday, 16 May 2025 08:37

**Subject:** Relayed: DBAR Notice WC 30/5/1/3/2/10361MP Stakeholders

### Delivery to these recipients or groups is complete, but no delivery notification was sent by the destination server:

mm@skdm.co.za (mm@skdm.co.za)

manager@skdm.co.za (manager@skdm.co.za)

derickw@beaufortwestmun.co.za (derickw@beaufortwestmun.co.za)

valenciag@beaufortwestmun.co.za (valenciag@beaufortwestmun.co.za)

<u>bwmmayor@beaufortwestmun.co.za</u> (<u>bwmmayor@beaufortwestmun.co.za</u>)

siasreynolds@yahoo.com (siasreynolds@yahoo.com)

waseefa.dhansay@westerncape.gov.za (waseefa.dhansay@westerncape.gov.za)

ceoheritage@westerncape.gov.za (ceoheritage@westerncape.gov.za)

aduffell-canham@capenature.co.za (aduffell-canham@capenature.co.za)

iadams@capenature.co.za (iadams@capenature.co.za)

dgeldenhuys@capenature.co.za (dgeldenhuys@capenature.co.za) ecloete@capenature.co.za (ecloete@capenature.co.za) estuaries@capenature.co.za (estuaries@capenature.co.za) landusegeorge@capenature.co.za (landusegeorge@capenature.co.za) cfordham@capenature.co.za (cfordham@capenature.co.za) msimons@capenature.co.za (msimons@capenature.co.za) cor.vanderwalt@westerncape.gov.za (cor.vanderwalt@westerncape.gov.za) info@elsenburg.com (info@elsenburg.com) gizellevw@elsenburg.com (gizellevw@elsenburg.com) MashuduMa@Dalrrd.gov.za (MashuduMa@Dalrrd.gov.za) phyllisp@elsenburg.com (phyllisp@elsenburg.com) FAlbertus@dffe.gov.za (FAlbertus@dffe.gov.za) Nbpillay@dffe.gov.za (Nbpillay@dffe.gov.za) Uvbloem@dffe.gov.za (Uvbloem@dffe.gov.za) jedutoit@environment.gov.za (jedutoit@environment.gov.za) bcadmin@dffe.gov.za (bcadmin@dffe.gov.za) slekota@dffe.gov.za (slekota@dffe.gov.za) TMbambo@dffe.gov.za (TMbambo@dffe.gov.za) pkershaw@dffe.gov.za (pkershaw@dffe.gov.za) RossS2@dws.gov.za (RossS2@dws.gov.za) Ngxebas@dws.gov.za (Ngxebas@dws.gov.za) MpumelaN@dws.gov.za (MpumelaN@dws.gov.za) DweniN@dws.gov.za (DweniN@dws.gov.za) ecohead@westerncape.gov.za (ecohead@westerncape.gov.za) Adri.LaMeyer@westerncape.gov.za (Adri.LaMeyer@westerncape.gov.za) ayesha.hamdulay@westerncape.gov.za (ayesha.hamdulay@westerncape.gov.za) Andre.oosthuizen@westerncape.gov.za (Andre.oosthuizen@westerncape.gov.za) <u>Danie.Swanepoel@westerncape.gov.za</u> (<u>Danie.Swanepoel@westerncape.gov.za</u>) DEADPEIAAdmin.George@westerncape.gov.za) Robert.Macdonald@westerncape.gov.za (Robert.Macdonald@westerncape.gov.za)

carol.benadie@westerncape.gov.za (carol.benadie@westerncape.gov.za)

<u>Jacqui.Gooch@westerncape.gov.za</u> (<u>Jacqui.Gooch@westerncape.gov.za</u>)

vanessa.stoffels@westerncape.gov.za (vanessa.stoffels@westerncape.gov.za)

carinne.muller@westerncape.gov.za (carinne.muller@westerncape.gov.za)

HOD.Infrastructure@westerncape.gov.za (HOD.Infrastructure@westerncape.gov.za)

Wilmari.Immelman@westerncape.gov.za (Wilmari.Immelman@westerncape.gov.za)

Xander.Smuts@westerncape.gov.za (Xander.Smuts@westerncape.gov.za)

Evan.Burger@westerncape.gov.za (Evan.Burger@westerncape.gov.za)

devlin.fortuin@westerncape.gov.za (devlin.fortuin@westerncape.gov.za)

Candice.VanReenen@labour.gov.za (Candice.VanReenen@labour.gov.za)

Fezeka.Ngalo@LABOUR.gov.za (Fezeka.Ngalo@LABOUR.gov.za)

lubabalo.mbekeni@dalrrd.gov.za (lubabalo.mbekeni@dalrrd.gov.za)

Maroeda.johnson@dalrrd.gov.za (Maroeda.johnson@dalrrd.gov.za)

Kholeka.Ngonyama@dalrrd.gov.za (Kholeka.Ngonyama@dalrrd.gov.za)

Laelee.ScharnickVlok@dalrrd.gov.za (Laelee.ScharnickVlok@dalrrd.gov.za)

RJanseVanRensburg@dalrrd.gov.za (RJanseVanRensburg@dalrrd.gov.za)

Nicole Abrahams (WR) (AbrahamsN@nra.co.za)

Subject: DBAR Notice WC 30/5/1/3/2/10361MP Stakeholders

 $\checkmark$ 

DBAR Notice WC 30/5/1/3/2/1036...

# PROOF OF CORRESPONDENCE WITH MR C VAN DER WALT FROM DEPARTMENT OF AGRICULTURE WESTERN CAPE ON THE 16TH OF MAY 2025

From: Greenmined Comments

Sent: Friday, 16 May 2025 08:37

**To:** mm@skdm.co.za; manager@skdm.co.za; derickw@beaufortwestmun.co.za;

valenciag@beaufortwestmun.co.za; bwmmayor@beaufortwestmun.co.za;

siasreynolds@yahoo.com; waseefa.dhansay@westerncape.gov.za; ceoheritage@westerncape.gov.za; aduffell-canham@capenature.co.za;

iadams@capenature.co.za; dgeldenhuys@capenature.co.za; ecloete@capenature.co.za; estuaries@capenature.co.za;

landusegeorge@capenature.co.za; cfordham@capenature.co.za; msimons@capenature.co.za; cor.vanderwalt@westerncape.gov.za;

info@elsenburg.com; gizellevw@elsenburg.com; MashuduMa@Dalrrd.gov.za; phyllisp@elsenburg.com; FAlbertus@dffe.gov.za; Nbpillay@dffe.gov.za; Uvbloem@dffe.gov.za; jedutoit@environment.gov.za; bcadmin@dffe.gov.za; slekota@dffe.gov.za; TMbambo@dffe.gov.za; pkershaw@dffe.gov.za; RossS2

@dws.gov.za; Ngxebas@dws.gov.za; MpumelaN@dws.gov.za; DweniN@dws.gov.za;

ecohead@westerncape.gov.za; Adri.LaMeyer@westerncape.gov.za;

ayesha. hamdulay@westerncape.gov.za; Andre.oosthuizen@westerncape.gov.za;

Danie.Swanepoel@westerncape.gov.za;

DEADPEIAAdmin.George@westerncape.gov.za;

Robert.Macdonald@westerncape.gov.za; carol.benadie@westerncape.gov.za; Jacqui.Gooch@westerncape.gov.za; vanessa.stoffels@westerncape.gov.za; carinne.muller@westerncape.gov.za; HOD.Infrastructure@westerncape.gov.za; Wilmari.Immelman@westerncape.gov.za; Xander.Smuts@westerncape.gov.za;

Evan.Burger@westerncape.gov.za; devlin.fortuin@westerncape.gov.za; Candice.VanReenen@labour.gov.za; Fezeka.Ngalo@LABOUR.gov.za; lubabalo.mbekeni@dalrrd.gov.za; Maroeda.johnson@dalrrd.gov.za; Kholeka.Ngonyama@dalrrd.gov.za; Laelee.ScharnickVlok@dalrrd.gov.za;

RJanseVanRensburg@dalrrd.gov.za; Nicole Abrahams (WR)

**Subject:** DBAR Notice WC 30/5/1/3/2/10361MP Stakeholders

**Attachments:** DBAR Notice - CZ Sand Mine.pdf

RE: NOTICE OF THE DRAFT BASIC ASSESSMENT REPORT AND ENVIRONMENTAL MANAGEMENT PROGRAMME FOR A MINING PERMIT APPLICATION IN TERMS OF THE MINERALS AND PETROLEUM RESOURCES DEVELOPMENT ACT, 2002 (ACT NO 28 OF 2002) (MPRDA), THE NATIONAL ENVIRONMENTAL MANAGEMENT ACT, 1998 (ACT 107 OF 1998) (NEMA), AND THE ENVIRONMENTAL IMPACT ASSESSMENT REGULATIONS, 2014 (AS AMENDED) (EIA REGULATIONS) SUBMITTED BY CZ SAND MINE (PTY) LTD. REFERENCE NUMBER: WC30/5/1/3/2/10361MP

The Draft Basic Assessment Report (DBAR) with Environmental Management Programme (EMPR), for the proposed mining of sand on a portion of the remaining portion of the Farm Rhenosterkop no 155, Registration Division of Beaufort West, the Western Cape Province, is now available for your perusal. A copy of the document can be obtained from Greenmined Environmental (Pty) Ltd upon request or downloaded from the company website at <a href="https://www.greenmined.com/mining-permits/">https://www.greenmined.com/mining-permits/</a>.

Should you be interested your comments are kindly requested on the DBAR & EMPR. A thirty-day commenting period, ending on **17 June 2025**, will be allowed for comments. Your comments must be in writing and can be submitted via e-mail and/or post.

Please do not hesitate to contact us in the event of any uncertainties and please ensure that your contact details are included with your comments.

If we do not receive any comments from you before the end of the commenting period, it will be accepted that you do not have any additional objections/comments about the project. We trust that you find it in order and kindly await your comments on this report.

Kindly contact Murchellin Saal at (076) 792 6327 or Tel (021) 851 2673, (Fax) (086) 546 0579, (email) murchellin.s@greenmined.co.za should you require any additional information.

Kind Regards/Vriendelike Groete Anel Olivier Project Administrator



Tel: 021 851 2673
Cell: 067 417 2654
Fax: 086 546 0579
www.greenmined.com

106 Baker Square, Paardevlei
De Beers Avenue
Somerset West
7130

Suite 62, Private Bag x15
Somerset West, 7129

"the goal isn't to live forever, it is to protect a planet that will"

From: Cor Van der Walt < Cor. Vander Walt@westerncape.gov.za>

**To:** Greenmined Comments **Sent:** Friday, 16 May 2025 12:52

**Subject:** Read: DBAR Notice WC 30/5/1/3/2/10361MP Stakeholders

#### Your message

To: Cor Van der Walt

Subject: DBAR Notice WC 30/5/1/3/2/10361MP Stakeholders

Sent: Friday, May 16, 2025 8:36:48 AM (UTC+02:00) Harare, Pretoria

was read on Friday, May 16, 2025 12:52:04 PM (UTC+02:00) Harare, Pretoria.

From: Microsoft Outlook

<MicrosoftExchange329e71ec88ae4615bbc36ab6ce41109e@rbx.raubex.com>
To:
mm@skdm.co.za; manager@skdm.co.za; derickw@beaufortwestmun.co.za;

valenciag@beaufortwestmun.co.za; bwmmayor@beaufortwestmun.co.za;

siasreynolds@yahoo.com; waseefa.dhansay@westerncape.gov.za; ceoheritage@westerncape.gov.za; aduffell-canham@capenature.co.za;

iadams@capenature.co.za; dgeldenhuys@capenature.co.za; ecloete@capenature.co.za; estuaries@capenature.co.za;

landusegeorge@capenature.co.za; cfordham@capenature.co.za; msimons@capenature.co.za; cor.vanderwalt@westerncape.gov.za;

info@elsenburg.com; gizellevw@elsenburg.com; MashuduMa@Dalrrd.gov.za; phyllisp@elsenburg.com; FAlbertus@dffe.gov.za; Nbpillay@dffe.gov.za; Uvbloem@dffe.gov.za; jedutoit@environment.gov.za; bcadmin@dffe.gov.za; slekota@dffe.gov.za; TMbambo@dffe.gov.za; pkershaw@dffe.gov.za; RossS2

@dws.gov.za; Ngxebas@dws.gov.za; MpumelaN@dws.gov.za; DweniN@dws.gov.za;

ecohead@westerncape.gov.za; Adri.LaMeyer@westerncape.gov.za;

ayesha. hamdulay@westerncape.gov.za; Andre.oosthuizen@westerncape.gov.za;

Danie.Swanepoel@westerncape.gov.za;

DEADPEIAAdmin.George@westerncape.gov.za;

Robert.Macdonald@westerncape.gov.za; carol.benadie@westerncape.gov.za; Jacqui.Gooch@westerncape.gov.za; vanessa.stoffels@westerncape.gov.za; carinne.muller@westerncape.gov.za; HOD.Infrastructure@westerncape.gov.za; Wilmari.Immelman@westerncape.gov.za; Xander.Smuts@westerncape.gov.za;

Evan.Burger@westerncape.gov.za; devlin.fortuin@westerncape.gov.za; Candice.VanReenen@labour.gov.za; Fezeka.Ngalo@LABOUR.gov.za; lubabalo.mbekeni@dalrrd.gov.za; Maroeda.johnson@dalrrd.gov.za; Kholeka.Ngonyama@dalrrd.gov.za; Laelee.ScharnickVlok@dalrrd.gov.za;

RJanseVanRensburg@dalrrd.gov.za; Nicole Abrahams (WR)

**Sent:** Friday, 16 May 2025 08:37

**Subject:** Relayed: DBAR Notice WC 30/5/1/3/2/10361MP Stakeholders

### Delivery to these recipients or groups is complete, but no delivery notification was sent by the destination server:

mm@skdm.co.za (mm@skdm.co.za)

manager@skdm.co.za (manager@skdm.co.za)

derickw@beaufortwestmun.co.za (derickw@beaufortwestmun.co.za)

valenciag@beaufortwestmun.co.za (valenciag@beaufortwestmun.co.za)

<u>bwmmayor@beaufortwestmun.co.za</u> (<u>bwmmayor@beaufortwestmun.co.za</u>)

siasreynolds@yahoo.com (siasreynolds@yahoo.com)

waseefa.dhansay@westerncape.gov.za (waseefa.dhansay@westerncape.gov.za)

ceoheritage@westerncape.gov.za (ceoheritage@westerncape.gov.za)

aduffell-canham@capenature.co.za (aduffell-canham@capenature.co.za)

iadams@capenature.co.za (iadams@capenature.co.za)

dgeldenhuys@capenature.co.za (dgeldenhuys@capenature.co.za) ecloete@capenature.co.za (ecloete@capenature.co.za) estuaries@capenature.co.za (estuaries@capenature.co.za) landusegeorge@capenature.co.za (landusegeorge@capenature.co.za) cfordham@capenature.co.za (cfordham@capenature.co.za) msimons@capenature.co.za (msimons@capenature.co.za) cor.vanderwalt@westerncape.gov.za (cor.vanderwalt@westerncape.gov.za) info@elsenburg.com (info@elsenburg.com) gizellevw@elsenburg.com (gizellevw@elsenburg.com) MashuduMa@Dalrrd.gov.za (MashuduMa@Dalrrd.gov.za) phyllisp@elsenburg.com (phyllisp@elsenburg.com) FAlbertus@dffe.gov.za (FAlbertus@dffe.gov.za) Nbpillay@dffe.gov.za (Nbpillay@dffe.gov.za) Uvbloem@dffe.gov.za (Uvbloem@dffe.gov.za) jedutoit@environment.gov.za (jedutoit@environment.gov.za) bcadmin@dffe.gov.za (bcadmin@dffe.gov.za) slekota@dffe.gov.za (slekota@dffe.gov.za) TMbambo@dffe.gov.za (TMbambo@dffe.gov.za) pkershaw@dffe.gov.za (pkershaw@dffe.gov.za) RossS2@dws.gov.za (RossS2@dws.gov.za) Ngxebas@dws.gov.za (Ngxebas@dws.gov.za) MpumelaN@dws.gov.za (MpumelaN@dws.gov.za) DweniN@dws.gov.za (DweniN@dws.gov.za) ecohead@westerncape.gov.za (ecohead@westerncape.gov.za) Adri.LaMeyer@westerncape.gov.za (Adri.LaMeyer@westerncape.gov.za) ayesha.hamdulay@westerncape.gov.za (ayesha.hamdulay@westerncape.gov.za) Andre.oosthuizen@westerncape.gov.za (Andre.oosthuizen@westerncape.gov.za) <u>Danie.Swanepoel@westerncape.gov.za</u> (<u>Danie.Swanepoel@westerncape.gov.za</u>) DEADPEIAAdmin.George@westerncape.gov.za) Robert.Macdonald@westerncape.gov.za (Robert.Macdonald@westerncape.gov.za)

carol.benadie@westerncape.gov.za (carol.benadie@westerncape.gov.za)

<u>Jacqui.Gooch@westerncape.gov.za</u> (<u>Jacqui.Gooch@westerncape.gov.za</u>)

vanessa.stoffels@westerncape.gov.za (vanessa.stoffels@westerncape.gov.za)

carinne.muller@westerncape.gov.za (carinne.muller@westerncape.gov.za)

HOD.Infrastructure@westerncape.gov.za (HOD.Infrastructure@westerncape.gov.za)

Wilmari.Immelman@westerncape.gov.za (Wilmari.Immelman@westerncape.gov.za)

Xander.Smuts@westerncape.gov.za (Xander.Smuts@westerncape.gov.za)

Evan.Burger@westerncape.gov.za (Evan.Burger@westerncape.gov.za)

devlin.fortuin@westerncape.gov.za (devlin.fortuin@westerncape.gov.za)

Candice.VanReenen@labour.gov.za (Candice.VanReenen@labour.gov.za)

Fezeka.Ngalo@LABOUR.gov.za (Fezeka.Ngalo@LABOUR.gov.za)

lubabalo.mbekeni@dalrrd.gov.za (lubabalo.mbekeni@dalrrd.gov.za)

Maroeda.johnson@dalrrd.gov.za (Maroeda.johnson@dalrrd.gov.za)

Kholeka.Ngonyama@dalrrd.gov.za (Kholeka.Ngonyama@dalrrd.gov.za)

Laelee.ScharnickVlok@dalrrd.gov.za (Laelee.ScharnickVlok@dalrrd.gov.za)

RJanseVanRensburg@dalrrd.gov.za (RJanseVanRensburg@dalrrd.gov.za)

Nicole Abrahams (WR) (AbrahamsN@nra.co.za)

Subject: DBAR Notice WC 30/5/1/3/2/10361MP Stakeholders

 $\checkmark$ 

DBAR Notice WC 30/5/1/3/2/1036...

# PROOF OF CORRESPONDENCE WITH MASHUDU MARUBINI FROM DEPARTMENT OF AGRICULTURE PRETORIA SUBDIVISION OFFICE ON THE 16TH OF MAY 2025

From: Greenmined Comments

Sent: Friday, 16 May 2025 08:37

**To:** mm@skdm.co.za; manager@skdm.co.za; derickw@beaufortwestmun.co.za;

valenciag@beaufortwestmun.co.za; bwmmayor@beaufortwestmun.co.za;

siasreynolds@yahoo.com; waseefa.dhansay@westerncape.gov.za; ceoheritage@westerncape.gov.za; aduffell-canham@capenature.co.za;

iadams@capenature.co.za; dgeldenhuys@capenature.co.za; ecloete@capenature.co.za; estuaries@capenature.co.za;

landusegeorge@capenature.co.za; cfordham@capenature.co.za; msimons@capenature.co.za; cor.vanderwalt@westerncape.gov.za;

info@elsenburg.com; gizellevw@elsenburg.com; MashuduMa@Dalrrd.gov.za; phyllisp@elsenburg.com; FAlbertus@dffe.gov.za; Nbpillay@dffe.gov.za; Uvbloem@dffe.gov.za; jedutoit@environment.gov.za; bcadmin@dffe.gov.za; slekota@dffe.gov.za; TMbambo@dffe.gov.za; pkershaw@dffe.gov.za; RossS2

@dws.gov.za; Ngxebas@dws.gov.za; MpumelaN@dws.gov.za; DweniN@dws.gov.za;

ecohead@westerncape.gov.za; Adri.LaMeyer@westerncape.gov.za;

ayesha. hamdulay@westerncape.gov.za; Andre.oosthuizen@westerncape.gov.za;

Danie.Swanepoel@westerncape.gov.za;

DEADPEIAAdmin.George@westerncape.gov.za;

Robert.Macdonald@westerncape.gov.za; carol.benadie@westerncape.gov.za; Jacqui.Gooch@westerncape.gov.za; vanessa.stoffels@westerncape.gov.za; carinne.muller@westerncape.gov.za; HOD.Infrastructure@westerncape.gov.za; Wilmari.Immelman@westerncape.gov.za; Xander.Smuts@westerncape.gov.za;

Evan.Burger@westerncape.gov.za; devlin.fortuin@westerncape.gov.za; Candice.VanReenen@labour.gov.za; Fezeka.Ngalo@LABOUR.gov.za; lubabalo.mbekeni@dalrrd.gov.za; Maroeda.johnson@dalrrd.gov.za; Kholeka.Ngonyama@dalrrd.gov.za; Laelee.ScharnickVlok@dalrrd.gov.za;

RJanseVanRensburg@dalrrd.gov.za; Nicole Abrahams (WR)

**Subject:** DBAR Notice WC 30/5/1/3/2/10361MP Stakeholders

**Attachments:** DBAR Notice - CZ Sand Mine.pdf

RE: NOTICE OF THE DRAFT BASIC ASSESSMENT REPORT AND ENVIRONMENTAL MANAGEMENT PROGRAMME FOR A MINING PERMIT APPLICATION IN TERMS OF THE MINERALS AND PETROLEUM RESOURCES DEVELOPMENT ACT, 2002 (ACT NO 28 OF 2002) (MPRDA), THE NATIONAL ENVIRONMENTAL MANAGEMENT ACT, 1998 (ACT 107 OF 1998) (NEMA), AND THE ENVIRONMENTAL IMPACT ASSESSMENT REGULATIONS, 2014 (AS AMENDED) (EIA REGULATIONS) SUBMITTED BY CZ SAND MINE (PTY) LTD. REFERENCE NUMBER: WC30/5/1/3/2/10361MP

The Draft Basic Assessment Report (DBAR) with Environmental Management Programme (EMPR), for the proposed mining of sand on a portion of the remaining portion of the Farm Rhenosterkop no 155, Registration Division of Beaufort West, the Western Cape Province, is now available for your perusal. A copy of the document can be obtained from Greenmined Environmental (Pty) Ltd upon request or downloaded from the company website at <a href="https://www.greenmined.com/mining-permits/">https://www.greenmined.com/mining-permits/</a>.

Should you be interested your comments are kindly requested on the DBAR & EMPR. A thirty-day commenting period, ending on **17 June 2025**, will be allowed for comments. Your comments must be in writing and can be submitted via e-mail and/or post.

Please do not hesitate to contact us in the event of any uncertainties and please ensure that your contact details are included with your comments.

If we do not receive any comments from you before the end of the commenting period, it will be accepted that you do not have any additional objections/comments about the project. We trust that you find it in order and kindly await your comments on this report.

Kindly contact Murchellin Saal at (076) 792 6327 or Tel (021) 851 2673, (Fax) (086) 546 0579, (email) murchellin.s@greenmined.co.za should you require any additional information.

Kind Regards/Vriendelike Groete Anel Olivier Project Administrator



Tel: 021 851 2673
Cell: 067 417 2654
Fax: 086 546 0579
www.greenmined.com

106 Baker Square, Paardevlei
De Beers Avenue
Somerset West
7130

Suite 62, Private Bag x15
Somerset West, 7129

"the goal isn't to live forever, it is to protect a planet that will"

From: Microsoft Outlook

<MicrosoftExchange329e71ec88ae4615bbc36ab6ce41109e@rbx.raubex.com>
To:
mm@skdm.co.za; manager@skdm.co.za; derickw@beaufortwestmun.co.za;

valenciag@beaufortwestmun.co.za; bwmmayor@beaufortwestmun.co.za;

siasreynolds@yahoo.com; waseefa.dhansay@westerncape.gov.za; ceoheritage@westerncape.gov.za; aduffell-canham@capenature.co.za;

iadams@capenature.co.za; dgeldenhuys@capenature.co.za; ecloete@capenature.co.za; estuaries@capenature.co.za;

landusegeorge@capenature.co.za; cfordham@capenature.co.za; msimons@capenature.co.za; cor.vanderwalt@westerncape.gov.za;

info@elsenburg.com; gizellevw@elsenburg.com; MashuduMa@Dalrrd.gov.za; phyllisp@elsenburg.com; FAlbertus@dffe.gov.za; Nbpillay@dffe.gov.za; Uvbloem@dffe.gov.za; jedutoit@environment.gov.za; bcadmin@dffe.gov.za; slekota@dffe.gov.za; TMbambo@dffe.gov.za; pkershaw@dffe.gov.za; RossS2

@dws.gov.za; Ngxebas@dws.gov.za; MpumelaN@dws.gov.za; DweniN@dws.gov.za;

ecohead@westerncape.gov.za; Adri.LaMeyer@westerncape.gov.za;

ayesha. hamdulay@westerncape.gov.za; Andre.oosthuizen@westerncape.gov.za;

Danie.Swanepoel@westerncape.gov.za;

DEADPEIAAdmin.George@westerncape.gov.za;

Robert.Macdonald@westerncape.gov.za; carol.benadie@westerncape.gov.za; Jacqui.Gooch@westerncape.gov.za; vanessa.stoffels@westerncape.gov.za; carinne.muller@westerncape.gov.za; HOD.Infrastructure@westerncape.gov.za; Wilmari.Immelman@westerncape.gov.za; Xander.Smuts@westerncape.gov.za;

Evan.Burger@westerncape.gov.za; devlin.fortuin@westerncape.gov.za; Candice.VanReenen@labour.gov.za; Fezeka.Ngalo@LABOUR.gov.za; lubabalo.mbekeni@dalrrd.gov.za; Maroeda.johnson@dalrrd.gov.za; Kholeka.Ngonyama@dalrrd.gov.za; Laelee.ScharnickVlok@dalrrd.gov.za;

RJanseVanRensburg@dalrrd.gov.za; Nicole Abrahams (WR)

**Sent:** Friday, 16 May 2025 08:37

**Subject:** Relayed: DBAR Notice WC 30/5/1/3/2/10361MP Stakeholders

### Delivery to these recipients or groups is complete, but no delivery notification was sent by the destination server:

mm@skdm.co.za (mm@skdm.co.za)

manager@skdm.co.za (manager@skdm.co.za)

derickw@beaufortwestmun.co.za (derickw@beaufortwestmun.co.za)

valenciag@beaufortwestmun.co.za (valenciag@beaufortwestmun.co.za)

<u>bwmmayor@beaufortwestmun.co.za</u> (<u>bwmmayor@beaufortwestmun.co.za</u>)

siasreynolds@yahoo.com (siasreynolds@yahoo.com)

waseefa.dhansay@westerncape.gov.za (waseefa.dhansay@westerncape.gov.za)

ceoheritage@westerncape.gov.za (ceoheritage@westerncape.gov.za)

aduffell-canham@capenature.co.za (aduffell-canham@capenature.co.za)

iadams@capenature.co.za (iadams@capenature.co.za)

dgeldenhuys@capenature.co.za (dgeldenhuys@capenature.co.za) ecloete@capenature.co.za (ecloete@capenature.co.za) estuaries@capenature.co.za (estuaries@capenature.co.za) landusegeorge@capenature.co.za (landusegeorge@capenature.co.za) cfordham@capenature.co.za (cfordham@capenature.co.za) msimons@capenature.co.za (msimons@capenature.co.za) cor.vanderwalt@westerncape.gov.za (cor.vanderwalt@westerncape.gov.za) info@elsenburg.com (info@elsenburg.com) gizellevw@elsenburg.com (gizellevw@elsenburg.com) MashuduMa@Dalrrd.gov.za (MashuduMa@Dalrrd.gov.za) phyllisp@elsenburg.com (phyllisp@elsenburg.com) FAlbertus@dffe.gov.za (FAlbertus@dffe.gov.za) Nbpillay@dffe.gov.za (Nbpillay@dffe.gov.za) Uvbloem@dffe.gov.za (Uvbloem@dffe.gov.za) jedutoit@environment.gov.za (jedutoit@environment.gov.za) bcadmin@dffe.gov.za (bcadmin@dffe.gov.za) slekota@dffe.gov.za (slekota@dffe.gov.za) TMbambo@dffe.gov.za (TMbambo@dffe.gov.za) pkershaw@dffe.gov.za (pkershaw@dffe.gov.za) RossS2@dws.gov.za (RossS2@dws.gov.za) Ngxebas@dws.gov.za (Ngxebas@dws.gov.za) MpumelaN@dws.gov.za (MpumelaN@dws.gov.za) DweniN@dws.gov.za (DweniN@dws.gov.za) ecohead@westerncape.gov.za (ecohead@westerncape.gov.za) Adri.LaMeyer@westerncape.gov.za (Adri.LaMeyer@westerncape.gov.za) ayesha.hamdulay@westerncape.gov.za (ayesha.hamdulay@westerncape.gov.za) Andre.oosthuizen@westerncape.gov.za (Andre.oosthuizen@westerncape.gov.za) <u>Danie.Swanepoel@westerncape.gov.za</u> (<u>Danie.Swanepoel@westerncape.gov.za</u>) DEADPEIAAdmin.George@westerncape.gov.za) Robert.Macdonald@westerncape.gov.za (Robert.Macdonald@westerncape.gov.za)

carol.benadie@westerncape.gov.za (carol.benadie@westerncape.gov.za)

<u>Jacqui.Gooch@westerncape.gov.za</u> (<u>Jacqui.Gooch@westerncape.gov.za</u>)

vanessa.stoffels@westerncape.gov.za (vanessa.stoffels@westerncape.gov.za)

carinne.muller@westerncape.gov.za (carinne.muller@westerncape.gov.za)

HOD.Infrastructure@westerncape.gov.za (HOD.Infrastructure@westerncape.gov.za)

Wilmari.Immelman@westerncape.gov.za (Wilmari.Immelman@westerncape.gov.za)

Xander.Smuts@westerncape.gov.za (Xander.Smuts@westerncape.gov.za)

Evan.Burger@westerncape.gov.za (Evan.Burger@westerncape.gov.za)

devlin.fortuin@westerncape.gov.za (devlin.fortuin@westerncape.gov.za)

Candice.VanReenen@labour.gov.za (Candice.VanReenen@labour.gov.za)

Fezeka.Ngalo@LABOUR.gov.za (Fezeka.Ngalo@LABOUR.gov.za)

lubabalo.mbekeni@dalrrd.gov.za (lubabalo.mbekeni@dalrrd.gov.za)

Maroeda.johnson@dalrrd.gov.za (Maroeda.johnson@dalrrd.gov.za)

Kholeka.Ngonyama@dalrrd.gov.za (Kholeka.Ngonyama@dalrrd.gov.za)

Laelee.ScharnickVlok@dalrrd.gov.za (Laelee.ScharnickVlok@dalrrd.gov.za)

RJanseVanRensburg@dalrrd.gov.za (RJanseVanRensburg@dalrrd.gov.za)

Nicole Abrahams (WR) (AbrahamsN@nra.co.za)

Subject: DBAR Notice WC 30/5/1/3/2/10361MP Stakeholders

 $\checkmark$ 

DBAR Notice WC 30/5/1/3/2/1036...

# PROOF OF CORRESPONDENCE WITH MRS P PIENAAR FROM DEPARTMENT OF AGRICULTURE BEAUFORT WEST OFFICE ON THE 16TH OF MAY 2025

From: Greenmined Comments

Sent: Friday, 16 May 2025 08:37

**To:** mm@skdm.co.za; manager@skdm.co.za; derickw@beaufortwestmun.co.za;

valenciag@beaufortwestmun.co.za; bwmmayor@beaufortwestmun.co.za;

siasreynolds@yahoo.com; waseefa.dhansay@westerncape.gov.za; ceoheritage@westerncape.gov.za; aduffell-canham@capenature.co.za;

iadams@capenature.co.za; dgeldenhuys@capenature.co.za; ecloete@capenature.co.za; estuaries@capenature.co.za;

landusegeorge@capenature.co.za; cfordham@capenature.co.za; msimons@capenature.co.za; cor.vanderwalt@westerncape.gov.za;

info@elsenburg.com; gizellevw@elsenburg.com; MashuduMa@Dalrrd.gov.za; phyllisp@elsenburg.com; FAlbertus@dffe.gov.za; Nbpillay@dffe.gov.za; Uvbloem@dffe.gov.za; jedutoit@environment.gov.za; bcadmin@dffe.gov.za; slekota@dffe.gov.za; TMbambo@dffe.gov.za; pkershaw@dffe.gov.za; RossS2

@dws.gov.za; Ngxebas@dws.gov.za; MpumelaN@dws.gov.za; DweniN@dws.gov.za;

ecohead@westerncape.gov.za; Adri.LaMeyer@westerncape.gov.za;

ayesha. hamdulay@westerncape.gov.za; Andre.oosthuizen@westerncape.gov.za;

Danie.Swanepoel@westerncape.gov.za;

DEADPEIAAdmin.George@westerncape.gov.za;

Robert.Macdonald@westerncape.gov.za; carol.benadie@westerncape.gov.za; Jacqui.Gooch@westerncape.gov.za; vanessa.stoffels@westerncape.gov.za; carinne.muller@westerncape.gov.za; HOD.Infrastructure@westerncape.gov.za; Wilmari.Immelman@westerncape.gov.za; Xander.Smuts@westerncape.gov.za;

Evan.Burger@westerncape.gov.za; devlin.fortuin@westerncape.gov.za; Candice.VanReenen@labour.gov.za; Fezeka.Ngalo@LABOUR.gov.za; lubabalo.mbekeni@dalrrd.gov.za; Maroeda.johnson@dalrrd.gov.za; Kholeka.Ngonyama@dalrrd.gov.za; Laelee.ScharnickVlok@dalrrd.gov.za;

RJanseVanRensburg@dalrrd.gov.za; Nicole Abrahams (WR)

**Subject:** DBAR Notice WC 30/5/1/3/2/10361MP Stakeholders

**Attachments:** DBAR Notice - CZ Sand Mine.pdf

RE: NOTICE OF THE DRAFT BASIC ASSESSMENT REPORT AND ENVIRONMENTAL MANAGEMENT PROGRAMME FOR A MINING PERMIT APPLICATION IN TERMS OF THE MINERALS AND PETROLEUM RESOURCES DEVELOPMENT ACT, 2002 (ACT NO 28 OF 2002) (MPRDA), THE NATIONAL ENVIRONMENTAL MANAGEMENT ACT, 1998 (ACT 107 OF 1998) (NEMA), AND THE ENVIRONMENTAL IMPACT ASSESSMENT REGULATIONS, 2014 (AS AMENDED) (EIA REGULATIONS) SUBMITTED BY CZ SAND MINE (PTY) LTD. REFERENCE NUMBER: WC30/5/1/3/2/10361MP

The Draft Basic Assessment Report (DBAR) with Environmental Management Programme (EMPR), for the proposed mining of sand on a portion of the remaining portion of the Farm Rhenosterkop no 155, Registration Division of Beaufort West, the Western Cape Province, is now available for your perusal. A copy of the document can be obtained from Greenmined Environmental (Pty) Ltd upon request or downloaded from the company website at <a href="https://www.greenmined.com/mining-permits/">https://www.greenmined.com/mining-permits/</a>.

Should you be interested your comments are kindly requested on the DBAR & EMPR. A thirty-day commenting period, ending on **17 June 2025**, will be allowed for comments. Your comments must be in writing and can be submitted via e-mail and/or post.

Please do not hesitate to contact us in the event of any uncertainties and please ensure that your contact details are included with your comments.

If we do not receive any comments from you before the end of the commenting period, it will be accepted that you do not have any additional objections/comments about the project. We trust that you find it in order and kindly await your comments on this report.

Kindly contact Murchellin Saal at (076) 792 6327 or Tel (021) 851 2673, (Fax) (086) 546 0579, (email) murchellin.s@greenmined.co.za should you require any additional information.

Kind Regards/Vriendelike Groete Anel Olivier Project Administrator



Tel: 021 851 2673
Cell: 067 417 2654
Fax: 086 546 0579
www.greenmined.com

106 Baker Square, Paardevlei
De Beers Avenue
Somerset West
7130

Suite 62, Private Bag x15
Somerset West, 7129

"the goal isn't to live forever, it is to protect a planet that will"

From: Phyllis Pienaar < Phyllis.Pienaar@westerncape.gov.za>

**To:** Greenmined Comments **Sent:** Friday, 16 May 2025 09:12

**Subject:** Read: DBAR Notice WC 30/5/1/3/2/10361MP Stakeholders

#### Your message

To: Phyllis Pienaar

Subject: DBAR Notice WC 30/5/1/3/2/10361MP Stakeholders

Sent: Friday, May 16, 2025 8:36:48 AM (UTC+02:00) Harare, Pretoria

was read on Friday, May 16, 2025 9:11:53 AM (UTC+02:00) Harare, Pretoria.

# PROOF OF CORRESPONDENCE WITH MR SEOKA LEKOTA AND MS NOMPUMELELO FROM DEPARTMENT OF FORESTRY, FISHERIES & THE ENVIRONMENT, BIODIVERSITY AND CONSERVATION DIVISION ON THE 16TH OF MAY 2025

From: Anel Olivier

**Sent:** Tuesday, 13 May 2025 16:12

To: BC Admin Cc: Seoka Lekota

**Subject:** RE: Mine Permit Application Comments

Dear Biodiversity and Conservation Team,

Trust this mail finds you well.

Just a friendly follow up if you require a require a USB stick to be couriered to you or if an electronic copy in the means of a wetransfer link will be acceptable?

The public participation period starts on 16 May 2025.

Warm regards, Anel

Kind Regards/Vriendelike Groete Anel Olivier



Tel: 021 851 2673
Cell: 067 417 2654
Fax: 086 546 0579
www.greenmined.com

106 Baker Square, Paardevlei
De Beers Avenue
Somerset West
7130
Suite 62, Private Bag x15
Somerset West, 7129

"the goal isn't to live forever, it is to protect a planet that will"

From: Anel Olivier

Sent: Friday, 09 May 2025 10:23To: BC Admin <bcadmin@dffe.gov.za>Cc: Seoka Lekota <SLEKOTA@dffe.gov.za>Subject: RE: Mine Permit Application Comments

Dear Biodiversity and Conservation Team,

I trust this mail finds you well this morning.

Could you be so kind as to confirm if an electronic copy of the propose mine permit application documents is sufficient (sent via Wetransfer), or if you require a USB to be couriered to you?

Should you require a USB stick, if you can kindly confirm the correct address to send to?

Thank you for your time and assistance, much appreciated.

Warm regards, Anel

Kind Regards/Vriendelike Groete Anel Olivier

**Project Administrator** 



Tel: 021 851 2673 Cell: 067 417 2654 Fax: 086 546 0579 www.greenmined.com

106 Baker Square, Paardevlei De Beers Avenue Somerset West 7130

Suite 62, Private Bag x15 Somerset West, 7129

"the goal isn't to live forever, it is to protect a planet that will"

From: Tabisile Mhlana < tmhlana@dffe.gov.za>

Sent: Thursday, 08 May 2025 15:57

To: Anel Olivier <admin@greenmined.co.za>; BC Admin <bcd>bcadmin@dffe.gov.za></a>

Cc: Seoka Lekota <SLEKOTA@dffe.gov.za>

Subject: RE: Mine Permit Application Comments

Good day, Anel

I hope you are doing well.

Based on the information provided, it appears that the Oceans and Coasts should not be registered as an interested and affected party for this project, the relevant Branch is Biodiversity and Conservation, as they oversee terrestrial biodiversity matters, and the contacts are included in this email.

Kind Regards Tabisile

From: Anel Olivier <admin@greenmined.co.za>

**Sent:** Thursday, 08 May 2025 15:07

To: OCEIA < OCEIA@dffe.gov.za >; Tabisile Mhlana < tmhlana@dffe.gov.za >

**Subject:** Mine Permit Application Comments

Dear Thabisile,

I trust this email finds you well.

We have an upcoming project based inland near Beaufort West, Western Cape.

As it is inland will O&C still require electronic copies of the documentation?, or should it be sent for someone else's attention at DFFE?

I've attached the KMZ file for the proposed project.

Thank you for your time, look forward to hear from you.

From: Microsoft Outlook

<MicrosoftExchange329e71ec88ae4615bbc36ab6ce41109e@rbx.raubex.com>

**To:** BC Admin; Seoka Lekota **Sent:** Tuesday, 13 May 2025 16:12

**Subject:** Relayed: RE: Mine Permit Application Comments

# Delivery to these recipients or groups is complete, but no delivery notification was sent by the destination server:

BC Admin (bcadmin@dffe.gov.za)

Seoka Lekota (SLEKOTA@dffe.gov.za)

Subject: RE: Mine Permit Application Comments

 $\checkmark$ 

RE: Mine Permit Application Co...

From: Greenmined Comments

Sent: Friday, 16 May 2025 10:15

To: BC Admin; Seoka Lekota

**Subject:** DBAR Notice WC 30/5/1/3/2/10361MP DFFE Biodiversity and Conservation

**Attachments:** DBAR Notice - CZ Sand Mine.pdf

Dear Biodiversity and Conservation Team,

For ease of reference please see below WeTransfer link to download all the project information with a single download.

RE: NOTICE OF THE DRAFT BASIC ASSESSMENT REPORT AND ENVIRONMENTAL MANAGEMENT PROGRAMME FOR A MINING PERMIT APPLICATION IN TERMS OF THE MINERALS AND PETROLEUM RESOURCES DEVELOPMENT ACT, 2002 (ACT NO 28 OF 2002) (MPRDA), THE NATIONAL ENVIRONMENTAL MANAGEMENT ACT, 1998 (ACT 107 OF 1998) (NEMA), AND THE ENVIRONMENTAL IMPACT ASSESSMENT REGULATIONS, 2014 (AS AMENDED) (EIA REGULATIONS) SUBMITTED BY CZ SAND MINE (PTY) LTD. REFERENCE NUMBER: WC30/5/1/3/2/10361MP

The Draft Basic Assessment Report (DBAR) with Environmental Management Programme (EMPR), for the proposed mining of sand on a portion of the remaining portion of the Farm Rhenosterkop no 155, Registration Division of Beaufort West, the Western Cape Province, is now available for your perusal. A copy of the document can be obtained from Greenmined Environmental (Pty) Ltd upon request or downloaded from the company website at <a href="https://www.greenmined.com/mining-permits/">https://www.greenmined.com/mining-permits/</a>.

Should you be interested your comments are kindly requested on the DBAR & EMPR. A thirty-day commenting period, ending on 17 June 2025, will be allowed for comments. Your comments must be in writing and can be submitted via e-mail and/or post.

Please do not hesitate to contact us in the event of any uncertainties and please ensure that your contact details are included with your comments.

If we do not receive any comments from you before the end of the commenting period, it will be accepted that you do not have any additional objections/comments about the project. We trust that you find it in order and kindly await your comments on this report.

Kindly contact Murchellin Saal at (076) 792 6327 or Tel (021) 851 2673, (Fax) (086) 546 0579, (email) murchellin.s@greenmined.co.za should you require any additional information.

#### Download link

https://wetransfer.com/downloads/8ec99305562d885770947df9311745ef20250516073330/3d179f09b97e7ddf4f 507b1150d166fc20250516073330/feffbf?t\_exp=1747640010&t\_lsid=87b23902-b671-4c4c-8325-53fa936b191a&t\_network=email&t\_rid=ZW1haWx8Njc0MDZINzliNjM1NTFjNmY2NWM5YzRl&t\_s=download\_lin k&t\_ts=1747380810

Kind Regards/Vriendelike Groete Anel Olivier **Project Administrator** 



Tel: 021 851 2673 Cell: 067 417 2654 Fax: 086 546 0579 www.greenmined.com

106 Baker Square, Paardevlei De Beers Avenue Somerset West 7130

Suite 62, Private Bag x15 Somerset West, 7129

"the goal isn't to live forever, it is to protect a planet that will"

From: Anel Olivier

Sent: Tuesday, 13 May 2025 16:12To: BC Admin <bcadmin@dffe.gov.za>Cc: Seoka Lekota <SLEKOTA@dffe.gov.za>

**Subject:** RE: Mine Permit Application Comments

Dear Biodiversity and Conservation Team,

Trust this mail finds you well.

Just a friendly follow up if you require a require a USB stick to be couriered to you or if an electronic copy in the means of a wetransfer link will be acceptable?

The public participation period starts on 16 May 2025.

Warm regards, Anel

Kind Regards/Vriendelike Groete Anel Olivier

**Project Administrator** 



Tel: 021 851 2673 Cell: 067 417 2654 Fax: 086 546 0579 www.greenmined.com

106 Baker Square, Paardevlei De Beers Avenue Somerset West 7130

Suite 62, Private Bag x15 Somerset West, 7129

"the goal isn't to live forever, it is to protect a planet that will"

From: Anel Olivier

Sent: Friday, 09 May 2025 10:23
To: BC Admin < bcadmin@dffe.gov.za >
Cc: Seoka Lekota < SLEKOTA@dffe.gov.za >
Subject: RE: Mine Permit Application Comments

From: BC Admin <bcadmin@dffe.gov.za>

**To:** Anel Olivier

**Sent:** Monday, 19 May 2025 12:14

**Subject:** Read: Mine Permit Application Comments

#### Your message

To: BC Admin

Subject: RE: Mine Permit Application Comments

Sent: Friday, May 9, 2025 10:23:22 AM (UTC+02:00) Harare, Pretoria

was read on Monday, May 19, 2025 12:13:15 PM (UTC+02:00) Harare, Pretoria.

From: Pamela Kershaw < PKERSHAW@dffe.gov.za>

**Sent:** Friday, 16 May 2025 08:39 **To:** Greenmined Comments

**Subject:** Automatic reply: DBAR Notice WC 30/5/1/3/2/10361MP Stakeholders

Thank you for your email. Please note I am out of the office with limited access to emails. Please expect a slow response.

I will back in offcie on 19 May 2025.

For urgent matters, please contact Tshilidzi Netshisaulu, cell: 072 146 0746, email: TNetshisaulu@dffe.gov.za.

Thank you.

From: BC Admin <bcadmin@dffe.gov.za>

**To:** Greenmined Comments

**Sent:** Wednesday, 21 May 2025 14:37

**Subject:** Read: DBAR Notice WC 30/5/1/3/2/10361MP DFFE Biodiversity and Conservation

#### Your message

To: BC Admin

Subject: DBAR Notice WC 30/5/1/3/2/10361MP DFFE Biodiversity and Conservation

Sent: Friday, May 16, 2025 10:14:43 AM (UTC+02:00) Harare, Pretoria

was read on Wednesday, May 21, 2025 2:29:18 PM (UTC+02:00) Harare, Pretoria.

From: Anel Olivier

**Sent:** Monday, 19 May 2025 10:21 **To:** BC Admin; Seoka Lekota

**Subject:** FW: DBAR Notice WC 30/5/1/3/2/10361MP DFFE Biodiversity and Conservation

**Attachments:** DBAR Notice - CZ Sand Mine.pdf

**Importance:** High

Dear Biodiversity and Conservation Team,

I trust this email finds you well this morning.

I tried to phone Friday afternoon but could not get through to Mr Lekota.

Just a follow up if the below wetransfer was received successfully as its not showing as downloaded as yet?

If you could be so kind as to advise if a wetransfer is sufficient, should you require a usb stick to be sent to you please do not hesitate to contact us. (also kindly provide street address for courier use)

Look forward to hear from you as a valued stakeholder.

Warm regards, Anel

Kind Regards/Vriendelike Groete Anel Olivier



Tel: 021 851 2673
Cell: 067 417 2654
Fax: 086 546 0579
www.greenmined.com

106 Baker Square, Paardevlei De Beers Avenue Somerset West

Suite 62, Private Bag x15 Somerset West, 7129

"the goal isn't to live forever, it is to protect a planet that will"

From: Greenmined Comments Sent: Friday, 16 May 2025 10:15

**To:** BC Admin <br/>
Scadmin@dffe.gov.za>; Seoka Lekota <SLEKOTA@dffe.gov.za><br/> **Subject:** DBAR Notice WC 30/5/1/3/2/10361MP DFFE Biodiversity and Conservation

Dear Biodiversity and Conservation Team,

For ease of reference please see below WeTransfer link to download all the project information with a single download.

From: Microsoft Outlook

<MicrosoftExchange329e71ec88ae4615bbc36ab6ce41109e@rbx.raubex.com>

**To:** BC Admin; Seoka Lekota **Sent:** Monday, 19 May 2025 10:19

**Subject:** Relayed: FW: DBAR Notice WC 30/5/1/3/2/10361MP DFFE Biodiversity and

Conservation

# Delivery to these recipients or groups is complete, but no delivery notification was sent by the destination server:

BC Admin (bcadmin@dffe.gov.za)

Seoka Lekota (SLEKOTA@dffe.gov.za)

Subject: FW: DBAR Notice WC 30/5/1/3/2/10361MP DFFE Biodiversity and Conservation

 $\checkmark$ 

FW: DBAR Notice WC 30/5/1/3/2/...

From: BC Admin <bcadmin@dffe.gov.za>

**To:** Anel Olivier

**Sent:** Monday, 19 May 2025 10:49

**Subject:** Read: DBAR Notice WC 30/5/1/3/2/10361MP DFFE Biodiversity and Conservation

#### Your message

To: BC Admin

Subject: FW: DBAR Notice WC 30/5/1/3/2/10361MP DFFE Biodiversity and Conservation

Sent: Monday, May 19, 2025 10:18:46 AM (UTC+02:00) Harare, Pretoria

was read on Monday, May 19, 2025 10:48:17 AM (UTC+02:00) Harare, Pretoria.

From: BC Admin <br/>
Sent: Monday, 19 May 2025 14:29<br/>
To: Greenmined Comments

Cc: Portia Makitla; Nompumelelo Lekalakala; Orefemetse Ramantsi; Khuliso KKP.

Khomari

Subject: RE: DBAR Notice WC 30/5/1/3/2/10361MP Stakeholders

Dear Sir/Madam

DFFE Directorate: Biodiversity Conservation hereby acknowledge receipt of the invitation on the 16<sup>th</sup> of May 2025 to review and comment on the project mentioned on the subject line. Kindly note that the project has been allocated to Mrs P Makitla and Ms Nompumelelo Lekalakala (Copied on this email). In addition, kindly share the shapefiles of the development footprints/application site with the Case Officers.

Please note: All Public Participation Process documents related to Biodiversity EIA review and any other Biodiversity EIA queries must be submitted to the Directorate: Biodiversity Conservation at Email: <a href="mailto:BCAdmin@dffe.gov.za">BCAdmin@dffe.gov.za</a> for attention of Mr Seoka Lekota.



B&C: Biodiversity Mainstreaming & EIA

Department of Forestry, Fisheries and the Environment

Environment House

473 Steve Biko and Soutpansberg Streets

Pretoria

C ell: 012 339 9411/Email: nlekalakala@dffe.gov.za



From: Greenmined Comments < comments@greenmined.co.za>

**Sent:** Friday, 16 May 2025 08:37

To: mm@skdm.co.za; manager@skdm.co.za; derickw@beaufortwestmun.co.za; valenciag@beaufortwestmun.co.za;

From: BC Admin <bcadmin@dffe.gov.za>

**To:** Greenmined Comments

**Sent:** Wednesday, 21 May 2025 14:57

**Subject:** Read: DBAR Notice WC 30/5/1/3/2/10361MP Stakeholders

#### Your message

To: BC Admin

Subject: RE: DBAR Notice WC 30/5/1/3/2/10361MP Stakeholders

Sent: Tuesday, May 20, 2025 12:56:18 PM (UTC+02:00) Harare, Pretoria

was read on Wednesday, May 21, 2025 2:55:48 PM (UTC+02:00) Harare, Pretoria.

From: Greenmined Comments

Sent: Tuesday, 20 May 2025 12:56

**To:** BC Admin; Nompumelelo Lekalakala; Portia Makitla

Cc: Orefemetse Ramantsi; Khuliso KKP. Khomari; Murchellin Saal Subject: RE: DBAR Notice WC 30/5/1/3/2/10361MP Stakeholders

**Attachments:** Proposed sand mine- Cz sand mine.kmz; DBAR Notice WC 30/5/1/3/2/10361MP


**DFFE Biodiversity and Conservation** 

Dear Ms Lekalakala and Mrs P Makitla,

Thank you for your email.

Please find attached shape file as requested. All the documentation are available company website at <a href="https://www.greenmined.com/mining-permits/">https://www.greenmined.com/mining-permits/</a>. An electronic copy via wetransfer was also sent on 16 May 2025. Should you require a wetransfer again please do not hesitate to contact us for any queries.

We thank you for your interest in the public participation process and look forward to your correspondence.



Kind Regards/Vriendelike Groete Anel Olivier **Project Administrator** 



Tel: 021 851 2673 Cell: 067 417 2654 Fax: 086 546 0579 www.greenmined.com

106 Baker Square, Paardevlei De Beers Avenue Somerset West 7130

Suite 62, Private Bag x15 Somerset West, 7129

"the goal isn't to live forever, it is to protect a planet that will"

To:

From: Microsoft Outlook

<MicrosoftExchange329e71ec88ae4615bbc36ab6ce41109e@rbx.raubex.com>
RC Admin: Nampumelele Lekslakala: Portia Makitla: Orefemetse Pamantsi: Khulise

BC Admin; Nompumelelo Lekalakala; Portia Makitla; Orefemetse Ramantsi; Khuliso

KKP. Khomari

**Sent:** Tuesday, 20 May 2025 12:57

**Subject:** Relayed: RE: DBAR Notice WC 30/5/1/3/2/10361MP Stakeholders

# Delivery to these recipients or groups is complete, but no delivery notification was sent by the destination server:

BC Admin (bcadmin@dffe.gov.za)

Nompumelelo Lekalakala (NLekalakala@dffe.gov.za)

Portia Makitla (PMakitla@dffe.gov.za)

Orefemetse Ramantsi (ORamantsi@dffe.gov.za)

Khuliso KKP. Khomari (KKhomari@dffe.gov.za)

Subject: RE: DBAR Notice WC 30/5/1/3/2/10361MP Stakeholders

 $\vee$ 

RE: DBAR Notice WC 30/5/1/3/2/...

From: Nompumelelo Lekalakala < NLekalakala@dffe.gov.za >

**To:** Greenmined Comments **Sent:** Tuesday, 20 May 2025 12:59

**Subject:** Not read: RE: DBAR Notice WC 30/5/1/3/2/10361MP Stakeholders

#### Your message

To: Nompumelelo Lekalakala

Subject: RE: DBAR Notice WC 30/5/1/3/2/10361MP Stakeholders

Sent: Tuesday, May 20, 2025 12:56:18 PM (UTC+02:00) Harare, Pretoria

was deleted without being read on Tuesday, May 20, 2025 12:59:17 PM (UTC+02:00) Harare, Pretoria.

From: Orefemetse Ramantsi < ORamantsi@dffe.gov.za>

**To:** Greenmined Comments **Sent:** Tuesday, 20 May 2025 14:24

**Subject:** Read: DBAR Notice WC 30/5/1/3/2/10361MP Stakeholders

#### Your message

To: Orefemetse Ramantsi

Subject: RE: DBAR Notice WC 30/5/1/3/2/10361MP Stakeholders

Sent: Tuesday, May 20, 2025 12:56:18 PM (UTC+02:00) Harare, Pretoria

was read on Tuesday, May 20, 2025 2:19:29 PM (UTC+02:00) Harare, Pretoria.

From: Orefemetse Ramantsi < ORamantsi@dffe.gov.za>

**To:** Greenmined Comments **Sent:** Tuesday, 20 May 2025 14:24

**Subject:** Read: DBAR Notice WC 30/5/1/3/2/10361MP Stakeholders

#### Your message

To: Orefemetse Ramantsi

Subject: RE: DBAR Notice WC 30/5/1/3/2/10361MP Stakeholders

Sent: Tuesday, May 20, 2025 12:56:18 PM (UTC+02:00) Harare, Pretoria

was read on Tuesday, May 20, 2025 2:19:29 PM (UTC+02:00) Harare, Pretoria.



#### DMR Reference No: WC30/5/1/3/2/10361MP

22 May 2025

Department of Forestry, Fisheries & the Environment Biodiversity Mainstreaming & EIA Environment House 473 Steve Biko and Soutpansberg Streets Pretoria 0083

Attention: Mr Seoka Lekota, Ms Nompumelelo Lekalakala

CC: Mrs P Makitla

Dear Sir and Madam,

RE: NOTICE OF THE DRAFT BASIC ASSESSMENT REPORT AND ENVIRONMENTAL MANAGEMENT PROGRAMME FOR A MINING PERMIT APPLICATION IN TERMS OF THE MINERALS AND PETROLEUM RESOURCES DEVELOPMENT ACT, 2002 (ACT NO 28 OF 2002) (MPRDA), THE NATIONAL ENVIRONMENTAL MANAGEMENT ACT, 1998 (ACT 107 OF 1998) (NEMA), AND THE ENVIRONMENTAL IMPACT ASSESSMENT REGULATIONS, 2014 (AS AMENDED) (EIA REGULATIONS) SUBMITTED BY CZ SAND MINE (PTY) LTD. REFERENCE NUMBER: WC30/5/1/3/2/10361MP

As per email correspondence sent out on 16 May 2025, please receive an electronic copy of the Draft Basic Assessment Report and Environmental Management Programme in terms of NEMA for the proposed mining of sand on a portion of the remaining portion of the Farm Rhenosterkop no 155, Registration Division of Beaufort West, Western Cape Province.

This package therefore contains:

One (1) electronic copy of the Final BAR & EMPr

We look forward to receiving your comments.

Please do not hesitate to contact me in the event of any uncertainties.

Kind Regards

Murchellin Saal

**Greenmined Environmental** 

the goal isn't to live forever, it is to protect a planet that will





HEAD OFFICE: PO BOX 532 Lanseria 1748 Sharecall No: 0861 203 203 Fax: 086 643 3385 After Hours Whatsapp: 082 823 3254



We would love to handle your package

ACC NO. WAYBILL NO. Z9GDST

DFFE USB Submis.

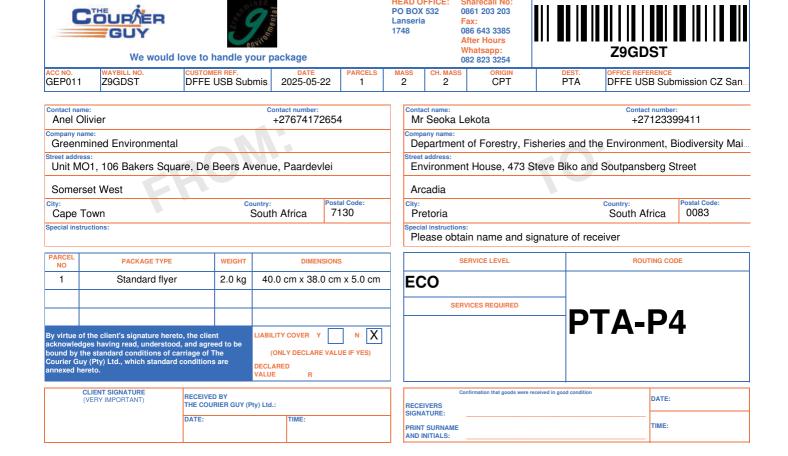
DATE 2025-05-22 PARCELS 1 MASS 2 H. MASS

CPT

PTA

DFFE USB Submission CZ San.

Contact na			Contact number: +27674172	2654	Contact name: Mr Seoka Lekota		Contact number: +27123399411		
Company name: Greenmined Environmental					Company name: Department of Forestry, Fisheries and the Environment, Biodiversity Mai.				
Street address: Unit MO1, 106 Bakers Square, De Beers Avenue, Paardevlei					Street address: Environment House, 473 Steve Biko and Soutpansberg Street				
Somerset West					Arcadia				
City: Country: South Africa Postal Code: 7130				Postal Code: 7130	city: Pretoria		Country: South Africa	Postal Code: 0083	
Special ins	tructions:				Special instructions: Please obtain name and	d signature of re	ceiver		
PARCEL NO	PACKAGE TYPE	WEIGHT	WEIGHT DIMENSIONS		SERVICE LEVEL		ROUTING COL	DE	
1	Standard flyer	2.0 kg	2.0 kg 40.0 cm x 38.0 cm x 5.0 cm		ECO				
					SERVICES REQUIRED		DTA DA		
acknowled bound by	of the client's signature hereto dges having read, understood, the standard conditions of car uy (Pty) Ltd., which standard of tereto.	and agreed to be riage of The	LIABILITY COVER Y  (ONLY DECLARED  VALUE R	N X		P	TA-P	+	
CLIENT SIGNATURE (VERY IMPORTANT)  RECEIVED BY THE COURIER GUY (Pty) Ltd.:				Confirmation that goods were received in good condition RECEIVERS					
DAT		DATE: TIME:			SIGNATURE:  PRINT SURNAME AND INITIALS:				



# PROOF OF CORRESPONDENCE WITH MR S ROSS FROM DEPARTMENT OF WATER AND SANITATION GQEBERHA EASTERN CAPE OFFICE ON THE 16TH OF MAY 2025

From: Greenmined Comments

Sent: Friday, 16 May 2025 08:37

**To:** mm@skdm.co.za; manager@skdm.co.za; derickw@beaufortwestmun.co.za;

valenciag@beaufortwestmun.co.za; bwmmayor@beaufortwestmun.co.za;

siasreynolds@yahoo.com; waseefa.dhansay@westerncape.gov.za; ceoheritage@westerncape.gov.za; aduffell-canham@capenature.co.za;

iadams@capenature.co.za; dgeldenhuys@capenature.co.za; ecloete@capenature.co.za; estuaries@capenature.co.za;

landusegeorge@capenature.co.za; cfordham@capenature.co.za; msimons@capenature.co.za; cor.vanderwalt@westerncape.gov.za;

info@elsenburg.com; gizellevw@elsenburg.com; MashuduMa@Dalrrd.gov.za; phyllisp@elsenburg.com; FAlbertus@dffe.gov.za; Nbpillay@dffe.gov.za; Uvbloem@dffe.gov.za; jedutoit@environment.gov.za; bcadmin@dffe.gov.za; slekota@dffe.gov.za; TMbambo@dffe.gov.za; pkershaw@dffe.gov.za; RossS2

@dws.gov.za; Ngxebas@dws.gov.za; MpumelaN@dws.gov.za; DweniN@dws.gov.za;

ecohead@westerncape.gov.za; Adri.LaMeyer@westerncape.gov.za;

ayesha. hamdulay@westerncape.gov.za; Andre.oosthuizen@westerncape.gov.za;

Danie.Swanepoel@westerncape.gov.za;

DEADPEIAAdmin.George@westerncape.gov.za;

Robert.Macdonald@westerncape.gov.za; carol.benadie@westerncape.gov.za; Jacqui.Gooch@westerncape.gov.za; vanessa.stoffels@westerncape.gov.za; carinne.muller@westerncape.gov.za; HOD.Infrastructure@westerncape.gov.za; Wilmari.Immelman@westerncape.gov.za; Xander.Smuts@westerncape.gov.za;

Evan.Burger@westerncape.gov.za; devlin.fortuin@westerncape.gov.za; Candice.VanReenen@labour.gov.za; Fezeka.Ngalo@LABOUR.gov.za; lubabalo.mbekeni@dalrrd.gov.za; Maroeda.johnson@dalrrd.gov.za; Kholeka.Ngonyama@dalrrd.gov.za; Laelee.ScharnickVlok@dalrrd.gov.za;

RJanseVanRensburg@dalrrd.gov.za; Nicole Abrahams (WR)

**Subject:** DBAR Notice WC 30/5/1/3/2/10361MP Stakeholders

**Attachments:** DBAR Notice - CZ Sand Mine.pdf

RE: NOTICE OF THE DRAFT BASIC ASSESSMENT REPORT AND ENVIRONMENTAL MANAGEMENT PROGRAMME FOR A MINING PERMIT APPLICATION IN TERMS OF THE MINERALS AND PETROLEUM RESOURCES DEVELOPMENT ACT, 2002 (ACT NO 28 OF 2002) (MPRDA), THE NATIONAL ENVIRONMENTAL MANAGEMENT ACT, 1998 (ACT 107 OF 1998) (NEMA), AND THE ENVIRONMENTAL IMPACT ASSESSMENT REGULATIONS, 2014 (AS AMENDED) (EIA REGULATIONS) SUBMITTED BY CZ SAND MINE (PTY) LTD. REFERENCE NUMBER: WC30/5/1/3/2/10361MP

The Draft Basic Assessment Report (DBAR) with Environmental Management Programme (EMPR), for the proposed mining of sand on a portion of the remaining portion of the Farm Rhenosterkop no 155, Registration Division of Beaufort West, the Western Cape Province, is now available for your perusal. A copy of the document can be obtained from Greenmined Environmental (Pty) Ltd upon request or downloaded from the company website at <a href="https://www.greenmined.com/mining-permits/">https://www.greenmined.com/mining-permits/</a>.

Should you be interested your comments are kindly requested on the DBAR & EMPR. A thirty-day commenting period, ending on **17 June 2025**, will be allowed for comments. Your comments must be in writing and can be submitted via e-mail and/or post.

Please do not hesitate to contact us in the event of any uncertainties and please ensure that your contact details are included with your comments.

If we do not receive any comments from you before the end of the commenting period, it will be accepted that you do not have any additional objections/comments about the project. We trust that you find it in order and kindly await your comments on this report.

Kindly contact Murchellin Saal at (076) 792 6327 or Tel (021) 851 2673, (Fax) (086) 546 0579, (email) murchellin.s@greenmined.co.za should you require any additional information.

Kind Regards/Vriendelike Groete Anel Olivier Project Administrator



Tel: 021 851 2673
Cell: 067 417 2654
Fax: 086 546 0579
www.greenmined.com

106 Baker Square, Paardevlei
De Beers Avenue
Somerset West
7130

Suite 62, Private Bag x15
Somerset West, 7129

"the goal isn't to live forever, it is to protect a planet that will"

From: Microsoft Outlook

<MicrosoftExchange329e71ec88ae4615bbc36ab6ce41109e@rbx.raubex.com>
To:
mm@skdm.co.za; manager@skdm.co.za; derickw@beaufortwestmun.co.za;

valenciag@beaufortwestmun.co.za; bwmmayor@beaufortwestmun.co.za;

siasreynolds@yahoo.com; waseefa.dhansay@westerncape.gov.za; ceoheritage@westerncape.gov.za; aduffell-canham@capenature.co.za;

iadams@capenature.co.za; dgeldenhuys@capenature.co.za; ecloete@capenature.co.za; estuaries@capenature.co.za;

landusegeorge@capenature.co.za; cfordham@capenature.co.za; msimons@capenature.co.za; cor.vanderwalt@westerncape.gov.za;

info@elsenburg.com; gizellevw@elsenburg.com; MashuduMa@Dalrrd.gov.za; phyllisp@elsenburg.com; FAlbertus@dffe.gov.za; Nbpillay@dffe.gov.za; Uvbloem@dffe.gov.za; jedutoit@environment.gov.za; bcadmin@dffe.gov.za; slekota@dffe.gov.za; TMbambo@dffe.gov.za; pkershaw@dffe.gov.za; RossS2

@dws.gov.za; Ngxebas@dws.gov.za; MpumelaN@dws.gov.za; DweniN@dws.gov.za;

ecohead@westerncape.gov.za; Adri.LaMeyer@westerncape.gov.za;

ayesha. hamdulay@westerncape.gov.za; Andre.oosthuizen@westerncape.gov.za;

Danie. Swane poel@western cape. gov. za;

DEADPEIAAdmin.George@westerncape.gov.za;

Robert.Macdonald@westerncape.gov.za; carol.benadie@westerncape.gov.za; Jacqui.Gooch@westerncape.gov.za; vanessa.stoffels@westerncape.gov.za; carinne.muller@westerncape.gov.za; HOD.Infrastructure@westerncape.gov.za; Wilmari.Immelman@westerncape.gov.za; Xander.Smuts@westerncape.gov.za;

Evan.Burger@westerncape.gov.za; devlin.fortuin@westerncape.gov.za; Candice.VanReenen@labour.gov.za; Fezeka.Ngalo@LABOUR.gov.za; lubabalo.mbekeni@dalrrd.gov.za; Maroeda.johnson@dalrrd.gov.za; Kholeka.Ngonyama@dalrrd.gov.za; Laelee.ScharnickVlok@dalrrd.gov.za;

RJanseVanRensburg@dalrrd.gov.za; Nicole Abrahams (WR)

**Sent:** Friday, 16 May 2025 08:37

**Subject:** Relayed: DBAR Notice WC 30/5/1/3/2/10361MP Stakeholders

# Delivery to these recipients or groups is complete, but no delivery notification was sent by the destination server:

mm@skdm.co.za (mm@skdm.co.za)

manager@skdm.co.za (manager@skdm.co.za)

derickw@beaufortwestmun.co.za (derickw@beaufortwestmun.co.za)

valenciag@beaufortwestmun.co.za (valenciag@beaufortwestmun.co.za)

<u>bwmmayor@beaufortwestmun.co.za</u> (<u>bwmmayor@beaufortwestmun.co.za</u>)

siasreynolds@yahoo.com (siasreynolds@yahoo.com)

waseefa.dhansay@westerncape.gov.za (waseefa.dhansay@westerncape.gov.za)

ceoheritage@westerncape.gov.za (ceoheritage@westerncape.gov.za)

aduffell-canham@capenature.co.za (aduffell-canham@capenature.co.za)

iadams@capenature.co.za (iadams@capenature.co.za)

dgeldenhuys@capenature.co.za (dgeldenhuys@capenature.co.za) ecloete@capenature.co.za (ecloete@capenature.co.za) estuaries@capenature.co.za (estuaries@capenature.co.za) landusegeorge@capenature.co.za (landusegeorge@capenature.co.za) cfordham@capenature.co.za (cfordham@capenature.co.za) msimons@capenature.co.za (msimons@capenature.co.za) cor.vanderwalt@westerncape.gov.za (cor.vanderwalt@westerncape.gov.za) info@elsenburg.com (info@elsenburg.com) gizellevw@elsenburg.com (gizellevw@elsenburg.com) MashuduMa@Dalrrd.gov.za (MashuduMa@Dalrrd.gov.za) phyllisp@elsenburg.com (phyllisp@elsenburg.com) FAlbertus@dffe.gov.za (FAlbertus@dffe.gov.za) Nbpillay@dffe.gov.za (Nbpillay@dffe.gov.za) Uvbloem@dffe.gov.za (Uvbloem@dffe.gov.za) jedutoit@environment.gov.za (jedutoit@environment.gov.za) bcadmin@dffe.gov.za (bcadmin@dffe.gov.za) slekota@dffe.gov.za (slekota@dffe.gov.za) TMbambo@dffe.gov.za (TMbambo@dffe.gov.za) pkershaw@dffe.gov.za (pkershaw@dffe.gov.za) RossS2@dws.gov.za (RossS2@dws.gov.za) Ngxebas@dws.gov.za (Ngxebas@dws.gov.za) MpumelaN@dws.gov.za (MpumelaN@dws.gov.za) DweniN@dws.gov.za (DweniN@dws.gov.za) ecohead@westerncape.gov.za (ecohead@westerncape.gov.za) Adri.LaMeyer@westerncape.gov.za (Adri.LaMeyer@westerncape.gov.za) ayesha.hamdulay@westerncape.gov.za (ayesha.hamdulay@westerncape.gov.za) Andre.oosthuizen@westerncape.gov.za (Andre.oosthuizen@westerncape.gov.za) <u>Danie.Swanepoel@westerncape.gov.za</u> (<u>Danie.Swanepoel@westerncape.gov.za</u>) DEADPEIAAdmin.George@westerncape.gov.za) Robert.Macdonald@westerncape.gov.za (Robert.Macdonald@westerncape.gov.za)

carol.benadie@westerncape.gov.za (carol.benadie@westerncape.gov.za)

<u>Jacqui.Gooch@westerncape.gov.za</u> (<u>Jacqui.Gooch@westerncape.gov.za</u>)

vanessa.stoffels@westerncape.gov.za (vanessa.stoffels@westerncape.gov.za)

carinne.muller@westerncape.gov.za (carinne.muller@westerncape.gov.za)

HOD.Infrastructure@westerncape.gov.za (HOD.Infrastructure@westerncape.gov.za)

Wilmari.Immelman@westerncape.gov.za (Wilmari.Immelman@westerncape.gov.za)

Xander.Smuts@westerncape.gov.za (Xander.Smuts@westerncape.gov.za)

Evan.Burger@westerncape.gov.za (Evan.Burger@westerncape.gov.za)

devlin.fortuin@westerncape.gov.za (devlin.fortuin@westerncape.gov.za)

Candice.VanReenen@labour.gov.za (Candice.VanReenen@labour.gov.za)

Fezeka.Ngalo@LABOUR.gov.za (Fezeka.Ngalo@LABOUR.gov.za)

lubabalo.mbekeni@dalrrd.gov.za (lubabalo.mbekeni@dalrrd.gov.za)

Maroeda.johnson@dalrrd.gov.za (Maroeda.johnson@dalrrd.gov.za)

Kholeka.Ngonyama@dalrrd.gov.za (Kholeka.Ngonyama@dalrrd.gov.za)

Laelee.ScharnickVlok@dalrrd.gov.za (Laelee.ScharnickVlok@dalrrd.gov.za)

RJanseVanRensburg@dalrrd.gov.za (RJanseVanRensburg@dalrrd.gov.za)

Nicole Abrahams (WR) (AbrahamsN@nra.co.za)

Subject: DBAR Notice WC 30/5/1/3/2/10361MP Stakeholders

 $\checkmark$ 

DBAR Notice WC 30/5/1/3/2/1036...

From: Mpumela Ntombiyamayirha(PLZ) < MpumelaN@dws.gov.za>

**Sent:** Friday, 16 May 2025 08:39 **To:** Greenmined Comments

**Subject:** Automatic reply: DBAR Notice WC 30/5/1/3/2/10361MP Stakeholders

Good day,

Kindly be advised that I am currently on leave. For urgent assistance, please contact Ms Lizna Fourie (<u>FourieL4@dws.gov.za</u>).

10.

### PROOF OF CORRESPONDENCE WITH MR S FOURIE FROM THE DEPARTMENT OF ECONOMIC DEVELOPMENT AND TOURISM ON THE 16TH OF MAY 2025

From: Greenmined Comments

Sent: Friday, 16 May 2025 08:37

**To:** mm@skdm.co.za; manager@skdm.co.za; derickw@beaufortwestmun.co.za;

valenciag@beaufortwestmun.co.za; bwmmayor@beaufortwestmun.co.za;

siasreynolds@yahoo.com; waseefa.dhansay@westerncape.gov.za; ceoheritage@westerncape.gov.za; aduffell-canham@capenature.co.za;

iadams@capenature.co.za; dgeldenhuys@capenature.co.za; ecloete@capenature.co.za; estuaries@capenature.co.za;

landusegeorge@capenature.co.za; cfordham@capenature.co.za; msimons@capenature.co.za; cor.vanderwalt@westerncape.gov.za;

info@elsenburg.com; gizellevw@elsenburg.com; MashuduMa@Dalrrd.gov.za; phyllisp@elsenburg.com; FAlbertus@dffe.gov.za; Nbpillay@dffe.gov.za; Uvbloem@dffe.gov.za; jedutoit@environment.gov.za; bcadmin@dffe.gov.za; slekota@dffe.gov.za; TMbambo@dffe.gov.za; pkershaw@dffe.gov.za; RossS2

@dws.gov.za; Ngxebas@dws.gov.za; MpumelaN@dws.gov.za; DweniN@dws.gov.za;

ecohead@westerncape.gov.za; Adri.LaMeyer@westerncape.gov.za;

ayesha. hamdulay@westerncape.gov.za; Andre.oosthuizen@westerncape.gov.za;

Danie.Swanepoel@westerncape.gov.za;

DEADPEIAAdmin.George@westerncape.gov.za;

Robert.Macdonald@westerncape.gov.za; carol.benadie@westerncape.gov.za; Jacqui.Gooch@westerncape.gov.za; vanessa.stoffels@westerncape.gov.za; carinne.muller@westerncape.gov.za; HOD.Infrastructure@westerncape.gov.za; Wilmari.Immelman@westerncape.gov.za; Xander.Smuts@westerncape.gov.za;

Evan.Burger@westerncape.gov.za; devlin.fortuin@westerncape.gov.za; Candice.VanReenen@labour.gov.za; Fezeka.Ngalo@LABOUR.gov.za; lubabalo.mbekeni@dalrrd.gov.za; Maroeda.johnson@dalrrd.gov.za; Kholeka.Ngonyama@dalrrd.gov.za; Laelee.ScharnickVlok@dalrrd.gov.za;

RJanseVanRensburg@dalrrd.gov.za; Nicole Abrahams (WR)

**Subject:** DBAR Notice WC 30/5/1/3/2/10361MP Stakeholders

**Attachments:** DBAR Notice - CZ Sand Mine.pdf

RE: NOTICE OF THE DRAFT BASIC ASSESSMENT REPORT AND ENVIRONMENTAL MANAGEMENT PROGRAMME FOR A MINING PERMIT APPLICATION IN TERMS OF THE MINERALS AND PETROLEUM RESOURCES DEVELOPMENT ACT, 2002 (ACT NO 28 OF 2002) (MPRDA), THE NATIONAL ENVIRONMENTAL MANAGEMENT ACT, 1998 (ACT 107 OF 1998) (NEMA), AND THE ENVIRONMENTAL IMPACT ASSESSMENT REGULATIONS, 2014 (AS AMENDED) (EIA REGULATIONS) SUBMITTED BY CZ SAND MINE (PTY) LTD. REFERENCE NUMBER: WC30/5/1/3/2/10361MP

The Draft Basic Assessment Report (DBAR) with Environmental Management Programme (EMPR), for the proposed mining of sand on a portion of the remaining portion of the Farm Rhenosterkop no 155, Registration Division of Beaufort West, the Western Cape Province, is now available for your perusal. A copy of the document can be obtained from Greenmined Environmental (Pty) Ltd upon request or downloaded from the company website at <a href="https://www.greenmined.com/mining-permits/">https://www.greenmined.com/mining-permits/</a>.

Should you be interested your comments are kindly requested on the DBAR & EMPR. A thirty-day commenting period, ending on **17 June 2025**, will be allowed for comments. Your comments must be in writing and can be submitted via e-mail and/or post.

Please do not hesitate to contact us in the event of any uncertainties and please ensure that your contact details are included with your comments.

If we do not receive any comments from you before the end of the commenting period, it will be accepted that you do not have any additional objections/comments about the project. We trust that you find it in order and kindly await your comments on this report.

Kindly contact Murchellin Saal at (076) 792 6327 or Tel (021) 851 2673, (Fax) (086) 546 0579, (email) murchellin.s@greenmined.co.za should you require any additional information.

Kind Regards/Vriendelike Groete Anel Olivier Project Administrator



Tel: 021 851 2673
Cell: 067 417 2654
Fax: 086 546 0579
www.greenmined.com

106 Baker Square, Paardevlei
De Beers Avenue
Somerset West
7130

Suite 62, Private Bag x15
Somerset West, 7129

"the goal isn't to live forever, it is to protect a planet that will"

From: Microsoft Outlook

<MicrosoftExchange329e71ec88ae4615bbc36ab6ce41109e@rbx.raubex.com>
To:
mm@skdm.co.za; manager@skdm.co.za; derickw@beaufortwestmun.co.za;

valenciag@beaufortwestmun.co.za; bwmmayor@beaufortwestmun.co.za;

siasreynolds@yahoo.com; waseefa.dhansay@westerncape.gov.za; ceoheritage@westerncape.gov.za; aduffell-canham@capenature.co.za;

iadams@capenature.co.za; dgeldenhuys@capenature.co.za; ecloete@capenature.co.za; estuaries@capenature.co.za;

landusegeorge@capenature.co.za; cfordham@capenature.co.za; msimons@capenature.co.za; cor.vanderwalt@westerncape.gov.za;

info@elsenburg.com; gizellevw@elsenburg.com; MashuduMa@Dalrrd.gov.za; phyllisp@elsenburg.com; FAlbertus@dffe.gov.za; Nbpillay@dffe.gov.za; Uvbloem@dffe.gov.za; jedutoit@environment.gov.za; bcadmin@dffe.gov.za; slekota@dffe.gov.za; TMbambo@dffe.gov.za; pkershaw@dffe.gov.za; RossS2

@dws.gov.za; Ngxebas@dws.gov.za; MpumelaN@dws.gov.za; DweniN@dws.gov.za;

ecohead@westerncape.gov.za; Adri.LaMeyer@westerncape.gov.za;

ayesha. hamdulay@westerncape.gov.za; Andre.oosthuizen@westerncape.gov.za;

Danie. Swane poel@western cape. gov. za;

DEADPEIAAdmin.George@westerncape.gov.za;

Robert.Macdonald@westerncape.gov.za; carol.benadie@westerncape.gov.za; Jacqui.Gooch@westerncape.gov.za; vanessa.stoffels@westerncape.gov.za; carinne.muller@westerncape.gov.za; HOD.Infrastructure@westerncape.gov.za; Wilmari.Immelman@westerncape.gov.za; Xander.Smuts@westerncape.gov.za;

Evan.Burger@westerncape.gov.za; devlin.fortuin@westerncape.gov.za; Candice.VanReenen@labour.gov.za; Fezeka.Ngalo@LABOUR.gov.za; lubabalo.mbekeni@dalrrd.gov.za; Maroeda.johnson@dalrrd.gov.za; Kholeka.Ngonyama@dalrrd.gov.za; Laelee.ScharnickVlok@dalrrd.gov.za;

RJanseVanRensburg@dalrrd.gov.za; Nicole Abrahams (WR)

**Sent:** Friday, 16 May 2025 08:37

**Subject:** Relayed: DBAR Notice WC 30/5/1/3/2/10361MP Stakeholders

# Delivery to these recipients or groups is complete, but no delivery notification was sent by the destination server:

mm@skdm.co.za (mm@skdm.co.za)

manager@skdm.co.za (manager@skdm.co.za)

derickw@beaufortwestmun.co.za (derickw@beaufortwestmun.co.za)

valenciag@beaufortwestmun.co.za (valenciag@beaufortwestmun.co.za)

<u>bwmmayor@beaufortwestmun.co.za</u> (<u>bwmmayor@beaufortwestmun.co.za</u>)

siasreynolds@yahoo.com (siasreynolds@yahoo.com)

waseefa.dhansay@westerncape.gov.za (waseefa.dhansay@westerncape.gov.za)

ceoheritage@westerncape.gov.za (ceoheritage@westerncape.gov.za)

aduffell-canham@capenature.co.za (aduffell-canham@capenature.co.za)

iadams@capenature.co.za (iadams@capenature.co.za)

dgeldenhuys@capenature.co.za (dgeldenhuys@capenature.co.za) ecloete@capenature.co.za (ecloete@capenature.co.za) estuaries@capenature.co.za (estuaries@capenature.co.za) landusegeorge@capenature.co.za (landusegeorge@capenature.co.za) cfordham@capenature.co.za (cfordham@capenature.co.za) msimons@capenature.co.za (msimons@capenature.co.za) cor.vanderwalt@westerncape.gov.za (cor.vanderwalt@westerncape.gov.za) info@elsenburg.com (info@elsenburg.com) gizellevw@elsenburg.com (gizellevw@elsenburg.com) MashuduMa@Dalrrd.gov.za (MashuduMa@Dalrrd.gov.za) phyllisp@elsenburg.com (phyllisp@elsenburg.com) FAlbertus@dffe.gov.za (FAlbertus@dffe.gov.za) Nbpillay@dffe.gov.za (Nbpillay@dffe.gov.za) Uvbloem@dffe.gov.za (Uvbloem@dffe.gov.za) jedutoit@environment.gov.za (jedutoit@environment.gov.za) bcadmin@dffe.gov.za (bcadmin@dffe.gov.za) slekota@dffe.gov.za (slekota@dffe.gov.za) TMbambo@dffe.gov.za (TMbambo@dffe.gov.za) pkershaw@dffe.gov.za (pkershaw@dffe.gov.za) RossS2@dws.gov.za (RossS2@dws.gov.za) Ngxebas@dws.gov.za (Ngxebas@dws.gov.za) MpumelaN@dws.gov.za (MpumelaN@dws.gov.za) DweniN@dws.gov.za (DweniN@dws.gov.za) ecohead@westerncape.gov.za (ecohead@westerncape.gov.za) Adri.LaMeyer@westerncape.gov.za (Adri.LaMeyer@westerncape.gov.za) ayesha.hamdulay@westerncape.gov.za (ayesha.hamdulay@westerncape.gov.za) Andre.oosthuizen@westerncape.gov.za (Andre.oosthuizen@westerncape.gov.za) <u>Danie.Swanepoel@westerncape.gov.za</u> (<u>Danie.Swanepoel@westerncape.gov.za</u>) DEADPEIAAdmin.George@westerncape.gov.za) Robert.Macdonald@westerncape.gov.za (Robert.Macdonald@westerncape.gov.za)

carol.benadie@westerncape.gov.za (carol.benadie@westerncape.gov.za)

<u>Jacqui.Gooch@westerncape.gov.za</u> (<u>Jacqui.Gooch@westerncape.gov.za</u>)

vanessa.stoffels@westerncape.gov.za (vanessa.stoffels@westerncape.gov.za)

carinne.muller@westerncape.gov.za (carinne.muller@westerncape.gov.za)

HOD.Infrastructure@westerncape.gov.za (HOD.Infrastructure@westerncape.gov.za)

Wilmari.Immelman@westerncape.gov.za (Wilmari.Immelman@westerncape.gov.za)

Xander.Smuts@westerncape.gov.za (Xander.Smuts@westerncape.gov.za)

Evan.Burger@westerncape.gov.za (Evan.Burger@westerncape.gov.za)

devlin.fortuin@westerncape.gov.za (devlin.fortuin@westerncape.gov.za)

Candice.VanReenen@labour.gov.za (Candice.VanReenen@labour.gov.za)

Fezeka.Ngalo@LABOUR.gov.za (Fezeka.Ngalo@LABOUR.gov.za)

lubabalo.mbekeni@dalrrd.gov.za (lubabalo.mbekeni@dalrrd.gov.za)

Maroeda.johnson@dalrrd.gov.za (Maroeda.johnson@dalrrd.gov.za)

Kholeka.Ngonyama@dalrrd.gov.za (Kholeka.Ngonyama@dalrrd.gov.za)

Laelee.ScharnickVlok@dalrrd.gov.za (Laelee.ScharnickVlok@dalrrd.gov.za)

RJanseVanRensburg@dalrrd.gov.za (RJanseVanRensburg@dalrrd.gov.za)

Nicole Abrahams (WR) (AbrahamsN@nra.co.za)

Subject: DBAR Notice WC 30/5/1/3/2/10361MP Stakeholders

 $\checkmark$ 

DBAR Notice WC 30/5/1/3/2/1036...

11.

# PROOF OF CORRESPONDENCE WITH MRS ADRI LA MEYER FROM THE DEPARTMENT OF ENVIRONMENTAL AFFAIRS AND DEVELOPMENT PLANNING ON THE 16TH OF MAY 2025

From: Greenmined Comments

Sent: Friday, 16 May 2025 08:37

**To:** mm@skdm.co.za; manager@skdm.co.za; derickw@beaufortwestmun.co.za;

valenciag@beaufortwestmun.co.za; bwmmayor@beaufortwestmun.co.za;

siasreynolds@yahoo.com; waseefa.dhansay@westerncape.gov.za; ceoheritage@westerncape.gov.za; aduffell-canham@capenature.co.za;

iadams@capenature.co.za; dgeldenhuys@capenature.co.za; ecloete@capenature.co.za; estuaries@capenature.co.za;

landusegeorge@capenature.co.za; cfordham@capenature.co.za; msimons@capenature.co.za; cor.vanderwalt@westerncape.gov.za;

info@elsenburg.com; gizellevw@elsenburg.com; MashuduMa@Dalrrd.gov.za; phyllisp@elsenburg.com; FAlbertus@dffe.gov.za; Nbpillay@dffe.gov.za; Uvbloem@dffe.gov.za; jedutoit@environment.gov.za; bcadmin@dffe.gov.za; slekota@dffe.gov.za; TMbambo@dffe.gov.za; pkershaw@dffe.gov.za; RossS2

@dws.gov.za; Ngxebas@dws.gov.za; MpumelaN@dws.gov.za; DweniN@dws.gov.za;

ecohead@westerncape.gov.za; Adri.LaMeyer@westerncape.gov.za;

ayesha. hamdulay@westerncape.gov.za; Andre.oosthuizen@westerncape.gov.za;

Danie.Swanepoel@westerncape.gov.za;

DEADPEIAAdmin.George@westerncape.gov.za;

Robert.Macdonald@westerncape.gov.za; carol.benadie@westerncape.gov.za; Jacqui.Gooch@westerncape.gov.za; vanessa.stoffels@westerncape.gov.za; carinne.muller@westerncape.gov.za; HOD.Infrastructure@westerncape.gov.za; Wilmari.Immelman@westerncape.gov.za; Xander.Smuts@westerncape.gov.za;

Evan.Burger@westerncape.gov.za; devlin.fortuin@westerncape.gov.za; Candice.VanReenen@labour.gov.za; Fezeka.Ngalo@LABOUR.gov.za; lubabalo.mbekeni@dalrrd.gov.za; Maroeda.johnson@dalrrd.gov.za; Kholeka.Ngonyama@dalrrd.gov.za; Laelee.ScharnickVlok@dalrrd.gov.za;

RJanseVanRensburg@dalrrd.gov.za; Nicole Abrahams (WR)

**Subject:** DBAR Notice WC 30/5/1/3/2/10361MP Stakeholders

**Attachments:** DBAR Notice - CZ Sand Mine.pdf

RE: NOTICE OF THE DRAFT BASIC ASSESSMENT REPORT AND ENVIRONMENTAL MANAGEMENT PROGRAMME FOR A MINING PERMIT APPLICATION IN TERMS OF THE MINERALS AND PETROLEUM RESOURCES DEVELOPMENT ACT, 2002 (ACT NO 28 OF 2002) (MPRDA), THE NATIONAL ENVIRONMENTAL MANAGEMENT ACT, 1998 (ACT 107 OF 1998) (NEMA), AND THE ENVIRONMENTAL IMPACT ASSESSMENT REGULATIONS, 2014 (AS AMENDED) (EIA REGULATIONS) SUBMITTED BY CZ SAND MINE (PTY) LTD. REFERENCE NUMBER: WC30/5/1/3/2/10361MP

The Draft Basic Assessment Report (DBAR) with Environmental Management Programme (EMPR), for the proposed mining of sand on a portion of the remaining portion of the Farm Rhenosterkop no 155, Registration Division of Beaufort West, the Western Cape Province, is now available for your perusal. A copy of the document can be obtained from Greenmined Environmental (Pty) Ltd upon request or downloaded from the company website at <a href="https://www.greenmined.com/mining-permits/">https://www.greenmined.com/mining-permits/</a>.

Should you be interested your comments are kindly requested on the DBAR & EMPR. A thirty-day commenting period, ending on **17 June 2025**, will be allowed for comments. Your comments must be in writing and can be submitted via e-mail and/or post.

Please do not hesitate to contact us in the event of any uncertainties and please ensure that your contact details are included with your comments.

If we do not receive any comments from you before the end of the commenting period, it will be accepted that you do not have any additional objections/comments about the project. We trust that you find it in order and kindly await your comments on this report.

Kindly contact Murchellin Saal at (076) 792 6327 or Tel (021) 851 2673, (Fax) (086) 546 0579, (email) murchellin.s@greenmined.co.za should you require any additional information.

Kind Regards/Vriendelike Groete Anel Olivier Project Administrator



Tel: 021 851 2673
Cell: 067 417 2654
Fax: 086 546 0579
www.greenmined.com

106 Baker Square, Paardevlei
De Beers Avenue
Somerset West
7130

Suite 62, Private Bag x15
Somerset West, 7129

"the goal isn't to live forever, it is to protect a planet that will"

From: Adri La Meyer < Adri.La Meyer@westerncape.gov.za>

**Sent:** Friday, 16 May 2025 08:39 **To:** Greenmined Comments

**Subject:** Automatic reply: DBAR Notice WC 30/5/1/3/2/10361MP Stakeholders

Good day,

I am unavailable and should return to work by 19 May 2025.

Regards,

Adri

If you are not the intended recipient you may not copy or deliver this message to anyone."

<sup>&</sup>quot;All views or opinions expressed in this electronic message and its attachments are the view of the sender and do not necessarily reflect the views and opinions of the Western Cape Government (the WCG). No employee of the WCG is entitled to conclude a binding contract on behalf of the WCG unless he/she is an accounting officer of the WCG, or his or her authorised representative. The information contained in this message and its attachments may be confidential or privileged and is for the use of the named recipient only, except where the sender specifically states otherwise.

From: Microsoft Outlook

<MicrosoftExchange329e71ec88ae4615bbc36ab6ce41109e@rbx.raubex.com>
To:
mm@skdm.co.za; manager@skdm.co.za; derickw@beaufortwestmun.co.za;

valenciag@beaufortwestmun.co.za; bwmmayor@beaufortwestmun.co.za;

siasreynolds@yahoo.com; waseefa.dhansay@westerncape.gov.za; ceoheritage@westerncape.gov.za; aduffell-canham@capenature.co.za;

iadams@capenature.co.za; dgeldenhuys@capenature.co.za; ecloete@capenature.co.za; estuaries@capenature.co.za;

landusegeorge@capenature.co.za; cfordham@capenature.co.za; msimons@capenature.co.za; cor.vanderwalt@westerncape.gov.za;

info@elsenburg.com; gizellevw@elsenburg.com; MashuduMa@Dalrrd.gov.za; phyllisp@elsenburg.com; FAlbertus@dffe.gov.za; Nbpillay@dffe.gov.za; Uvbloem@dffe.gov.za; jedutoit@environment.gov.za; bcadmin@dffe.gov.za; slekota@dffe.gov.za; TMbambo@dffe.gov.za; pkershaw@dffe.gov.za; RossS2

@dws.gov.za; Ngxebas@dws.gov.za; MpumelaN@dws.gov.za; DweniN@dws.gov.za;

ecohead@westerncape.gov.za; Adri.LaMeyer@westerncape.gov.za;

ayesha. hamdulay@westerncape.gov.za; Andre.oosthuizen@westerncape.gov.za;

Danie.Swanepoel@westerncape.gov.za;

DEADPEIAAdmin.George@westerncape.gov.za;

Robert.Macdonald@westerncape.gov.za; carol.benadie@westerncape.gov.za; Jacqui.Gooch@westerncape.gov.za; vanessa.stoffels@westerncape.gov.za; carinne.muller@westerncape.gov.za; HOD.Infrastructure@westerncape.gov.za; Wilmari.Immelman@westerncape.gov.za; Xander.Smuts@westerncape.gov.za;

Evan.Burger@westerncape.gov.za; devlin.fortuin@westerncape.gov.za; Candice.VanReenen@labour.gov.za; Fezeka.Ngalo@LABOUR.gov.za; lubabalo.mbekeni@dalrrd.gov.za; Maroeda.johnson@dalrrd.gov.za; Kholeka.Ngonyama@dalrrd.gov.za; Laelee.ScharnickVlok@dalrrd.gov.za;

RJanseVanRensburg@dalrrd.gov.za; Nicole Abrahams (WR)

**Sent:** Friday, 16 May 2025 08:37

**Subject:** Relayed: DBAR Notice WC 30/5/1/3/2/10361MP Stakeholders

# Delivery to these recipients or groups is complete, but no delivery notification was sent by the destination server:

mm@skdm.co.za (mm@skdm.co.za)

manager@skdm.co.za (manager@skdm.co.za)

derickw@beaufortwestmun.co.za (derickw@beaufortwestmun.co.za)

valenciag@beaufortwestmun.co.za (valenciag@beaufortwestmun.co.za)

<u>bwmmayor@beaufortwestmun.co.za</u> (<u>bwmmayor@beaufortwestmun.co.za</u>)

siasreynolds@yahoo.com (siasreynolds@yahoo.com)

waseefa.dhansay@westerncape.gov.za (waseefa.dhansay@westerncape.gov.za)

ceoheritage@westerncape.gov.za (ceoheritage@westerncape.gov.za)

aduffell-canham@capenature.co.za (aduffell-canham@capenature.co.za)

iadams@capenature.co.za (iadams@capenature.co.za)

dgeldenhuys@capenature.co.za (dgeldenhuys@capenature.co.za) ecloete@capenature.co.za (ecloete@capenature.co.za) estuaries@capenature.co.za (estuaries@capenature.co.za) landusegeorge@capenature.co.za (landusegeorge@capenature.co.za) cfordham@capenature.co.za (cfordham@capenature.co.za) msimons@capenature.co.za (msimons@capenature.co.za) cor.vanderwalt@westerncape.gov.za (cor.vanderwalt@westerncape.gov.za) info@elsenburg.com (info@elsenburg.com) gizellevw@elsenburg.com (gizellevw@elsenburg.com) MashuduMa@Dalrrd.gov.za (MashuduMa@Dalrrd.gov.za) phyllisp@elsenburg.com (phyllisp@elsenburg.com) FAlbertus@dffe.gov.za (FAlbertus@dffe.gov.za) Nbpillay@dffe.gov.za (Nbpillay@dffe.gov.za) Uvbloem@dffe.gov.za (Uvbloem@dffe.gov.za) jedutoit@environment.gov.za (jedutoit@environment.gov.za) bcadmin@dffe.gov.za (bcadmin@dffe.gov.za) slekota@dffe.gov.za (slekota@dffe.gov.za) TMbambo@dffe.gov.za (TMbambo@dffe.gov.za) pkershaw@dffe.gov.za (pkershaw@dffe.gov.za) RossS2@dws.gov.za (RossS2@dws.gov.za) Ngxebas@dws.gov.za (Ngxebas@dws.gov.za) MpumelaN@dws.gov.za (MpumelaN@dws.gov.za) DweniN@dws.gov.za (DweniN@dws.gov.za) ecohead@westerncape.gov.za (ecohead@westerncape.gov.za) Adri.LaMeyer@westerncape.gov.za (Adri.LaMeyer@westerncape.gov.za) ayesha.hamdulay@westerncape.gov.za (ayesha.hamdulay@westerncape.gov.za) Andre.oosthuizen@westerncape.gov.za (Andre.oosthuizen@westerncape.gov.za) <u>Danie.Swanepoel@westerncape.gov.za</u> (<u>Danie.Swanepoel@westerncape.gov.za</u>) DEADPEIAAdmin.George@westerncape.gov.za) Robert.Macdonald@westerncape.gov.za (Robert.Macdonald@westerncape.gov.za)

carol.benadie@westerncape.gov.za (carol.benadie@westerncape.gov.za)

<u>Jacqui.Gooch@westerncape.gov.za</u> (<u>Jacqui.Gooch@westerncape.gov.za</u>)

vanessa.stoffels@westerncape.gov.za (vanessa.stoffels@westerncape.gov.za)

carinne.muller@westerncape.gov.za (carinne.muller@westerncape.gov.za)

HOD.Infrastructure@westerncape.gov.za (HOD.Infrastructure@westerncape.gov.za)

Wilmari.Immelman@westerncape.gov.za (Wilmari.Immelman@westerncape.gov.za)

Xander.Smuts@westerncape.gov.za (Xander.Smuts@westerncape.gov.za)

Evan.Burger@westerncape.gov.za (Evan.Burger@westerncape.gov.za)

devlin.fortuin@westerncape.gov.za (devlin.fortuin@westerncape.gov.za)

Candice.VanReenen@labour.gov.za (Candice.VanReenen@labour.gov.za)

Fezeka.Ngalo@LABOUR.gov.za (Fezeka.Ngalo@LABOUR.gov.za)

lubabalo.mbekeni@dalrrd.gov.za (lubabalo.mbekeni@dalrrd.gov.za)

Maroeda.johnson@dalrrd.gov.za (Maroeda.johnson@dalrrd.gov.za)

Kholeka.Ngonyama@dalrrd.gov.za (Kholeka.Ngonyama@dalrrd.gov.za)

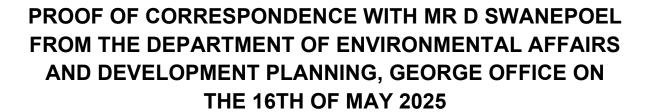
Laelee.ScharnickVlok@dalrrd.gov.za (Laelee.ScharnickVlok@dalrrd.gov.za)

RJanseVanRensburg@dalrrd.gov.za (RJanseVanRensburg@dalrrd.gov.za)

Nicole Abrahams (WR) (AbrahamsN@nra.co.za)

Subject: DBAR Notice WC 30/5/1/3/2/10361MP Stakeholders

 $\checkmark$ 



From: Greenmined Comments

Sent: Friday, 16 May 2025 08:37

**To:** mm@skdm.co.za; manager@skdm.co.za; derickw@beaufortwestmun.co.za;

valenciag@beaufortwestmun.co.za; bwmmayor@beaufortwestmun.co.za;

siasreynolds@yahoo.com; waseefa.dhansay@westerncape.gov.za; ceoheritage@westerncape.gov.za; aduffell-canham@capenature.co.za;

iadams@capenature.co.za; dgeldenhuys@capenature.co.za; ecloete@capenature.co.za; estuaries@capenature.co.za;

landusegeorge@capenature.co.za; cfordham@capenature.co.za; msimons@capenature.co.za; cor.vanderwalt@westerncape.gov.za;

info@elsenburg.com; gizellevw@elsenburg.com; MashuduMa@Dalrrd.gov.za; phyllisp@elsenburg.com; FAlbertus@dffe.gov.za; Nbpillay@dffe.gov.za; Uvbloem@dffe.gov.za; jedutoit@environment.gov.za; bcadmin@dffe.gov.za; slekota@dffe.gov.za; TMbambo@dffe.gov.za; pkershaw@dffe.gov.za; RossS2

@dws.gov.za; Ngxebas@dws.gov.za; MpumelaN@dws.gov.za; DweniN@dws.gov.za;

ecohead@westerncape.gov.za; Adri.LaMeyer@westerncape.gov.za;

ayesha. hamdulay@westerncape.gov.za; Andre.oosthuizen@westerncape.gov.za;

Danie.Swanepoel@westerncape.gov.za;

DEADPEIAAdmin.George@westerncape.gov.za;

Robert.Macdonald@westerncape.gov.za; carol.benadie@westerncape.gov.za; Jacqui.Gooch@westerncape.gov.za; vanessa.stoffels@westerncape.gov.za; carinne.muller@westerncape.gov.za; HOD.Infrastructure@westerncape.gov.za; Wilmari.Immelman@westerncape.gov.za; Xander.Smuts@westerncape.gov.za;

Evan.Burger@westerncape.gov.za; devlin.fortuin@westerncape.gov.za; Candice.VanReenen@labour.gov.za; Fezeka.Ngalo@LABOUR.gov.za; lubabalo.mbekeni@dalrrd.gov.za; Maroeda.johnson@dalrrd.gov.za; Kholeka.Ngonyama@dalrrd.gov.za; Laelee.ScharnickVlok@dalrrd.gov.za;

RJanseVanRensburg@dalrrd.gov.za; Nicole Abrahams (WR)

**Subject:** DBAR Notice WC 30/5/1/3/2/10361MP Stakeholders

**Attachments:** DBAR Notice - CZ Sand Mine.pdf

RE: NOTICE OF THE DRAFT BASIC ASSESSMENT REPORT AND ENVIRONMENTAL MANAGEMENT PROGRAMME FOR A MINING PERMIT APPLICATION IN TERMS OF THE MINERALS AND PETROLEUM RESOURCES DEVELOPMENT ACT, 2002 (ACT NO 28 OF 2002) (MPRDA), THE NATIONAL ENVIRONMENTAL MANAGEMENT ACT, 1998 (ACT 107 OF 1998) (NEMA), AND THE ENVIRONMENTAL IMPACT ASSESSMENT REGULATIONS, 2014 (AS AMENDED) (EIA REGULATIONS) SUBMITTED BY CZ SAND MINE (PTY) LTD. REFERENCE NUMBER: WC30/5/1/3/2/10361MP

The Draft Basic Assessment Report (DBAR) with Environmental Management Programme (EMPR), for the proposed mining of sand on a portion of the remaining portion of the Farm Rhenosterkop no 155, Registration Division of Beaufort West, the Western Cape Province, is now available for your perusal. A copy of the document can be obtained from Greenmined Environmental (Pty) Ltd upon request or downloaded from the company website at <a href="https://www.greenmined.com/mining-permits/">https://www.greenmined.com/mining-permits/</a>.

Should you be interested your comments are kindly requested on the DBAR & EMPR. A thirty-day commenting period, ending on **17 June 2025**, will be allowed for comments. Your comments must be in writing and can be submitted via e-mail and/or post.

Please do not hesitate to contact us in the event of any uncertainties and please ensure that your contact details are included with your comments.

If we do not receive any comments from you before the end of the commenting period, it will be accepted that you do not have any additional objections/comments about the project. We trust that you find it in order and kindly await your comments on this report.

Kindly contact Murchellin Saal at (076) 792 6327 or Tel (021) 851 2673, (Fax) (086) 546 0579, (email) murchellin.s@greenmined.co.za should you require any additional information.

Kind Regards/Vriendelike Groete Anel Olivier Project Administrator



Tel: 021 851 2673
Cell: 067 417 2654
Fax: 086 546 0579
www.greenmined.com

106 Baker Square, Paardevlei
De Beers Avenue
Somerset West
7130

Suite 62, Private Bag x15
Somerset West, 7129

"the goal isn't to live forever, it is to protect a planet that will"

From: Microsoft Outlook

<MicrosoftExchange329e71ec88ae4615bbc36ab6ce41109e@rbx.raubex.com>
To:
mm@skdm.co.za; manager@skdm.co.za; derickw@beaufortwestmun.co.za;

valenciag@beaufortwestmun.co.za; bwmmayor@beaufortwestmun.co.za;

siasreynolds@yahoo.com; waseefa.dhansay@westerncape.gov.za; ceoheritage@westerncape.gov.za; aduffell-canham@capenature.co.za;

iadams@capenature.co.za; dgeldenhuys@capenature.co.za; ecloete@capenature.co.za; estuaries@capenature.co.za;

landusegeorge@capenature.co.za; cfordham@capenature.co.za; msimons@capenature.co.za; cor.vanderwalt@westerncape.gov.za;

info@elsenburg.com; gizellevw@elsenburg.com; MashuduMa@Dalrrd.gov.za; phyllisp@elsenburg.com; FAlbertus@dffe.gov.za; Nbpillay@dffe.gov.za; Uvbloem@dffe.gov.za; jedutoit@environment.gov.za; bcadmin@dffe.gov.za; slekota@dffe.gov.za; TMbambo@dffe.gov.za; pkershaw@dffe.gov.za; RossS2

@dws.gov.za; Ngxebas@dws.gov.za; MpumelaN@dws.gov.za; DweniN@dws.gov.za;

ecohead@westerncape.gov.za; Adri.LaMeyer@westerncape.gov.za;

ayesha. hamdulay@westerncape.gov.za; Andre.oosthuizen@westerncape.gov.za;

Danie.Swanepoel@westerncape.gov.za;

DEADPEIAAdmin.George@westerncape.gov.za;

Robert.Macdonald@westerncape.gov.za; carol.benadie@westerncape.gov.za; Jacqui.Gooch@westerncape.gov.za; vanessa.stoffels@westerncape.gov.za; carinne.muller@westerncape.gov.za; HOD.Infrastructure@westerncape.gov.za; Wilmari.Immelman@westerncape.gov.za; Xander.Smuts@westerncape.gov.za;

Evan.Burger@westerncape.gov.za; devlin.fortuin@westerncape.gov.za; Candice.VanReenen@labour.gov.za; Fezeka.Ngalo@LABOUR.gov.za; lubabalo.mbekeni@dalrrd.gov.za; Maroeda.johnson@dalrrd.gov.za; Kholeka.Ngonyama@dalrrd.gov.za; Laelee.ScharnickVlok@dalrrd.gov.za;

RJanseVanRensburg@dalrrd.gov.za; Nicole Abrahams (WR)

**Sent:** Friday, 16 May 2025 08:37

**Subject:** Relayed: DBAR Notice WC 30/5/1/3/2/10361MP Stakeholders

# Delivery to these recipients or groups is complete, but no delivery notification was sent by the destination server:

mm@skdm.co.za (mm@skdm.co.za)

manager@skdm.co.za (manager@skdm.co.za)

derickw@beaufortwestmun.co.za (derickw@beaufortwestmun.co.za)

valenciag@beaufortwestmun.co.za (valenciag@beaufortwestmun.co.za)

<u>bwmmayor@beaufortwestmun.co.za</u> (<u>bwmmayor@beaufortwestmun.co.za</u>)

siasreynolds@yahoo.com (siasreynolds@yahoo.com)

waseefa.dhansay@westerncape.gov.za (waseefa.dhansay@westerncape.gov.za)

ceoheritage@westerncape.gov.za (ceoheritage@westerncape.gov.za)

aduffell-canham@capenature.co.za (aduffell-canham@capenature.co.za)

iadams@capenature.co.za (iadams@capenature.co.za)

dgeldenhuys@capenature.co.za (dgeldenhuys@capenature.co.za) ecloete@capenature.co.za (ecloete@capenature.co.za) estuaries@capenature.co.za (estuaries@capenature.co.za) landusegeorge@capenature.co.za (landusegeorge@capenature.co.za) cfordham@capenature.co.za (cfordham@capenature.co.za) msimons@capenature.co.za (msimons@capenature.co.za) cor.vanderwalt@westerncape.gov.za (cor.vanderwalt@westerncape.gov.za) info@elsenburg.com (info@elsenburg.com) gizellevw@elsenburg.com (gizellevw@elsenburg.com) MashuduMa@Dalrrd.gov.za (MashuduMa@Dalrrd.gov.za) phyllisp@elsenburg.com (phyllisp@elsenburg.com) FAlbertus@dffe.gov.za (FAlbertus@dffe.gov.za) Nbpillay@dffe.gov.za (Nbpillay@dffe.gov.za) Uvbloem@dffe.gov.za (Uvbloem@dffe.gov.za) jedutoit@environment.gov.za (jedutoit@environment.gov.za) bcadmin@dffe.gov.za (bcadmin@dffe.gov.za) slekota@dffe.gov.za (slekota@dffe.gov.za) TMbambo@dffe.gov.za (TMbambo@dffe.gov.za) pkershaw@dffe.gov.za (pkershaw@dffe.gov.za) RossS2@dws.gov.za (RossS2@dws.gov.za) Ngxebas@dws.gov.za (Ngxebas@dws.gov.za) MpumelaN@dws.gov.za (MpumelaN@dws.gov.za) DweniN@dws.gov.za (DweniN@dws.gov.za) ecohead@westerncape.gov.za (ecohead@westerncape.gov.za) Adri.LaMeyer@westerncape.gov.za (Adri.LaMeyer@westerncape.gov.za) ayesha.hamdulay@westerncape.gov.za (ayesha.hamdulay@westerncape.gov.za) Andre.oosthuizen@westerncape.gov.za (Andre.oosthuizen@westerncape.gov.za) <u>Danie.Swanepoel@westerncape.gov.za</u> (<u>Danie.Swanepoel@westerncape.gov.za</u>) DEADPEIAAdmin.George@westerncape.gov.za) Robert.Macdonald@westerncape.gov.za (Robert.Macdonald@westerncape.gov.za)

carol.benadie@westerncape.gov.za (carol.benadie@westerncape.gov.za)

<u>Jacqui.Gooch@westerncape.gov.za</u> (<u>Jacqui.Gooch@westerncape.gov.za</u>)

vanessa.stoffels@westerncape.gov.za (vanessa.stoffels@westerncape.gov.za)

carinne.muller@westerncape.gov.za (carinne.muller@westerncape.gov.za)

HOD.Infrastructure@westerncape.gov.za (HOD.Infrastructure@westerncape.gov.za)

Wilmari.Immelman@westerncape.gov.za (Wilmari.Immelman@westerncape.gov.za)

Xander.Smuts@westerncape.gov.za (Xander.Smuts@westerncape.gov.za)

Evan.Burger@westerncape.gov.za (Evan.Burger@westerncape.gov.za)

devlin.fortuin@westerncape.gov.za (devlin.fortuin@westerncape.gov.za)

Candice.VanReenen@labour.gov.za (Candice.VanReenen@labour.gov.za)

Fezeka.Ngalo@LABOUR.gov.za (Fezeka.Ngalo@LABOUR.gov.za)

lubabalo.mbekeni@dalrrd.gov.za (lubabalo.mbekeni@dalrrd.gov.za)

Maroeda.johnson@dalrrd.gov.za (Maroeda.johnson@dalrrd.gov.za)

Kholeka.Ngonyama@dalrrd.gov.za (Kholeka.Ngonyama@dalrrd.gov.za)

Laelee.ScharnickVlok@dalrrd.gov.za (Laelee.ScharnickVlok@dalrrd.gov.za)

RJanseVanRensburg@dalrrd.gov.za (RJanseVanRensburg@dalrrd.gov.za)

Nicole Abrahams (WR) (AbrahamsN@nra.co.za)

Subject: DBAR Notice WC 30/5/1/3/2/10361MP Stakeholders

 $\checkmark$ 

# PROOF OF CORRESPONDENCE WITH MR R MACDONALD FROM THE DEPARTMENT OF SOCIAL DEVELOPMENT WESTERN CAPE OFFICE ON THE 16TH OF MAY 2025

From: Greenmined Comments

Sent: Friday, 16 May 2025 08:37

**To:** mm@skdm.co.za; manager@skdm.co.za; derickw@beaufortwestmun.co.za;

valenciag@beaufortwestmun.co.za; bwmmayor@beaufortwestmun.co.za;

siasreynolds@yahoo.com; waseefa.dhansay@westerncape.gov.za; ceoheritage@westerncape.gov.za; aduffell-canham@capenature.co.za;

iadams@capenature.co.za; dgeldenhuys@capenature.co.za; ecloete@capenature.co.za; estuaries@capenature.co.za;

landusegeorge@capenature.co.za; cfordham@capenature.co.za; msimons@capenature.co.za; cor.vanderwalt@westerncape.gov.za;

info@elsenburg.com; gizellevw@elsenburg.com; MashuduMa@Dalrrd.gov.za; phyllisp@elsenburg.com; FAlbertus@dffe.gov.za; Nbpillay@dffe.gov.za; Uvbloem@dffe.gov.za; jedutoit@environment.gov.za; bcadmin@dffe.gov.za; slekota@dffe.gov.za; TMbambo@dffe.gov.za; pkershaw@dffe.gov.za; RossS2

@dws.gov.za; Ngxebas@dws.gov.za; MpumelaN@dws.gov.za; DweniN@dws.gov.za;

ecohead@westerncape.gov.za; Adri.LaMeyer@westerncape.gov.za;

ayesha. hamdulay@westerncape.gov.za; Andre.oosthuizen@westerncape.gov.za;

Danie.Swanepoel@westerncape.gov.za;

DEADPEIAAdmin.George@westerncape.gov.za;

Robert.Macdonald@westerncape.gov.za; carol.benadie@westerncape.gov.za; Jacqui.Gooch@westerncape.gov.za; vanessa.stoffels@westerncape.gov.za; carinne.muller@westerncape.gov.za; HOD.Infrastructure@westerncape.gov.za; Wilmari.Immelman@westerncape.gov.za; Xander.Smuts@westerncape.gov.za;

Evan.Burger@westerncape.gov.za; devlin.fortuin@westerncape.gov.za; Candice.VanReenen@labour.gov.za; Fezeka.Ngalo@LABOUR.gov.za; lubabalo.mbekeni@dalrrd.gov.za; Maroeda.johnson@dalrrd.gov.za; Kholeka.Ngonyama@dalrrd.gov.za; Laelee.ScharnickVlok@dalrrd.gov.za;

RJanseVanRensburg@dalrrd.gov.za; Nicole Abrahams (WR)

**Subject:** DBAR Notice WC 30/5/1/3/2/10361MP Stakeholders

**Attachments:** DBAR Notice - CZ Sand Mine.pdf

RE: NOTICE OF THE DRAFT BASIC ASSESSMENT REPORT AND ENVIRONMENTAL MANAGEMENT PROGRAMME FOR A MINING PERMIT APPLICATION IN TERMS OF THE MINERALS AND PETROLEUM RESOURCES DEVELOPMENT ACT, 2002 (ACT NO 28 OF 2002) (MPRDA), THE NATIONAL ENVIRONMENTAL MANAGEMENT ACT, 1998 (ACT 107 OF 1998) (NEMA), AND THE ENVIRONMENTAL IMPACT ASSESSMENT REGULATIONS, 2014 (AS AMENDED) (EIA REGULATIONS) SUBMITTED BY CZ SAND MINE (PTY) LTD. REFERENCE NUMBER: WC30/5/1/3/2/10361MP

The Draft Basic Assessment Report (DBAR) with Environmental Management Programme (EMPR), for the proposed mining of sand on a portion of the remaining portion of the Farm Rhenosterkop no 155, Registration Division of Beaufort West, the Western Cape Province, is now available for your perusal. A copy of the document can be obtained from Greenmined Environmental (Pty) Ltd upon request or downloaded from the company website at <a href="https://www.greenmined.com/mining-permits/">https://www.greenmined.com/mining-permits/</a>.

Should you be interested your comments are kindly requested on the DBAR & EMPR. A thirty-day commenting period, ending on **17 June 2025**, will be allowed for comments. Your comments must be in writing and can be submitted via e-mail and/or post.

Please do not hesitate to contact us in the event of any uncertainties and please ensure that your contact details are included with your comments.

If we do not receive any comments from you before the end of the commenting period, it will be accepted that you do not have any additional objections/comments about the project. We trust that you find it in order and kindly await your comments on this report.

Kindly contact Murchellin Saal at (076) 792 6327 or Tel (021) 851 2673, (Fax) (086) 546 0579, (email) murchellin.s@greenmined.co.za should you require any additional information.

Kind Regards/Vriendelike Groete Anel Olivier Project Administrator



Tel: 021 851 2673
Cell: 067 417 2654
Fax: 086 546 0579
www.greenmined.com

106 Baker Square, Paardevlei
De Beers Avenue
Somerset West
7130

Suite 62, Private Bag x15
Somerset West, 7129

"the goal isn't to live forever, it is to protect a planet that will"

From: Microsoft Outlook

<MicrosoftExchange329e71ec88ae4615bbc36ab6ce41109e@rbx.raubex.com>
To:
mm@skdm.co.za; manager@skdm.co.za; derickw@beaufortwestmun.co.za;

valenciag@beaufortwestmun.co.za; bwmmayor@beaufortwestmun.co.za;

siasreynolds@yahoo.com; waseefa.dhansay@westerncape.gov.za; ceoheritage@westerncape.gov.za; aduffell-canham@capenature.co.za;

iadams@capenature.co.za; dgeldenhuys@capenature.co.za; ecloete@capenature.co.za; estuaries@capenature.co.za;

landusegeorge@capenature.co.za; cfordham@capenature.co.za; msimons@capenature.co.za; cor.vanderwalt@westerncape.gov.za;

info@elsenburg.com; gizellevw@elsenburg.com; MashuduMa@Dalrrd.gov.za; phyllisp@elsenburg.com; FAlbertus@dffe.gov.za; Nbpillay@dffe.gov.za; Uvbloem@dffe.gov.za; jedutoit@environment.gov.za; bcadmin@dffe.gov.za; slekota@dffe.gov.za; TMbambo@dffe.gov.za; pkershaw@dffe.gov.za; RossS2

@dws.gov.za; Ngxebas@dws.gov.za; MpumelaN@dws.gov.za; DweniN@dws.gov.za;

ecohead@westerncape.gov.za; Adri.LaMeyer@westerncape.gov.za;

ayesha. hamdulay@westerncape.gov.za; Andre.oosthuizen@westerncape.gov.za;

Danie.Swanepoel@westerncape.gov.za;

DEADPEIAAdmin.George@westerncape.gov.za;

Robert.Macdonald@westerncape.gov.za; carol.benadie@westerncape.gov.za; Jacqui.Gooch@westerncape.gov.za; vanessa.stoffels@westerncape.gov.za; carinne.muller@westerncape.gov.za; HOD.Infrastructure@westerncape.gov.za; Wilmari.Immelman@westerncape.gov.za; Xander.Smuts@westerncape.gov.za;

Evan.Burger@westerncape.gov.za; devlin.fortuin@westerncape.gov.za; Candice.VanReenen@labour.gov.za; Fezeka.Ngalo@LABOUR.gov.za; lubabalo.mbekeni@dalrrd.gov.za; Maroeda.johnson@dalrrd.gov.za; Kholeka.Ngonyama@dalrrd.gov.za; Laelee.ScharnickVlok@dalrrd.gov.za;

RJanseVanRensburg@dalrrd.gov.za; Nicole Abrahams (WR)

**Sent:** Friday, 16 May 2025 08:37

**Subject:** Relayed: DBAR Notice WC 30/5/1/3/2/10361MP Stakeholders

# Delivery to these recipients or groups is complete, but no delivery notification was sent by the destination server:

mm@skdm.co.za (mm@skdm.co.za)

manager@skdm.co.za (manager@skdm.co.za)

derickw@beaufortwestmun.co.za (derickw@beaufortwestmun.co.za)

valenciag@beaufortwestmun.co.za (valenciag@beaufortwestmun.co.za)

<u>bwmmayor@beaufortwestmun.co.za</u> (<u>bwmmayor@beaufortwestmun.co.za</u>)

siasreynolds@yahoo.com (siasreynolds@yahoo.com)

waseefa.dhansay@westerncape.gov.za (waseefa.dhansay@westerncape.gov.za)

ceoheritage@westerncape.gov.za (ceoheritage@westerncape.gov.za)

aduffell-canham@capenature.co.za (aduffell-canham@capenature.co.za)

iadams@capenature.co.za (iadams@capenature.co.za)

dgeldenhuys@capenature.co.za (dgeldenhuys@capenature.co.za) ecloete@capenature.co.za (ecloete@capenature.co.za) estuaries@capenature.co.za (estuaries@capenature.co.za) landusegeorge@capenature.co.za (landusegeorge@capenature.co.za) cfordham@capenature.co.za (cfordham@capenature.co.za) msimons@capenature.co.za (msimons@capenature.co.za) cor.vanderwalt@westerncape.gov.za (cor.vanderwalt@westerncape.gov.za) info@elsenburg.com (info@elsenburg.com) gizellevw@elsenburg.com (gizellevw@elsenburg.com) MashuduMa@Dalrrd.gov.za (MashuduMa@Dalrrd.gov.za) phyllisp@elsenburg.com (phyllisp@elsenburg.com) FAlbertus@dffe.gov.za (FAlbertus@dffe.gov.za) Nbpillay@dffe.gov.za (Nbpillay@dffe.gov.za) Uvbloem@dffe.gov.za (Uvbloem@dffe.gov.za) jedutoit@environment.gov.za (jedutoit@environment.gov.za) bcadmin@dffe.gov.za (bcadmin@dffe.gov.za) slekota@dffe.gov.za (slekota@dffe.gov.za) TMbambo@dffe.gov.za (TMbambo@dffe.gov.za) pkershaw@dffe.gov.za (pkershaw@dffe.gov.za) RossS2@dws.gov.za (RossS2@dws.gov.za) Ngxebas@dws.gov.za (Ngxebas@dws.gov.za) MpumelaN@dws.gov.za (MpumelaN@dws.gov.za) DweniN@dws.gov.za (DweniN@dws.gov.za) ecohead@westerncape.gov.za (ecohead@westerncape.gov.za) Adri.LaMeyer@westerncape.gov.za (Adri.LaMeyer@westerncape.gov.za) ayesha.hamdulay@westerncape.gov.za (ayesha.hamdulay@westerncape.gov.za) Andre.oosthuizen@westerncape.gov.za (Andre.oosthuizen@westerncape.gov.za) <u>Danie.Swanepoel@westerncape.gov.za</u> (<u>Danie.Swanepoel@westerncape.gov.za</u>) DEADPEIAAdmin.George@westerncape.gov.za) Robert.Macdonald@westerncape.gov.za (Robert.Macdonald@westerncape.gov.za)

carol.benadie@westerncape.gov.za (carol.benadie@westerncape.gov.za)

<u>Jacqui.Gooch@westerncape.gov.za</u> (<u>Jacqui.Gooch@westerncape.gov.za</u>)

vanessa.stoffels@westerncape.gov.za (vanessa.stoffels@westerncape.gov.za)

carinne.muller@westerncape.gov.za (carinne.muller@westerncape.gov.za)

HOD.Infrastructure@westerncape.gov.za (HOD.Infrastructure@westerncape.gov.za)

Wilmari.Immelman@westerncape.gov.za (Wilmari.Immelman@westerncape.gov.za)

Xander.Smuts@westerncape.gov.za (Xander.Smuts@westerncape.gov.za)

Evan.Burger@westerncape.gov.za (Evan.Burger@westerncape.gov.za)

devlin.fortuin@westerncape.gov.za (devlin.fortuin@westerncape.gov.za)

Candice.VanReenen@labour.gov.za (Candice.VanReenen@labour.gov.za)

Fezeka.Ngalo@LABOUR.gov.za (Fezeka.Ngalo@LABOUR.gov.za)

lubabalo.mbekeni@dalrrd.gov.za (lubabalo.mbekeni@dalrrd.gov.za)

Maroeda.johnson@dalrrd.gov.za (Maroeda.johnson@dalrrd.gov.za)

Kholeka.Ngonyama@dalrrd.gov.za (Kholeka.Ngonyama@dalrrd.gov.za)

Laelee.ScharnickVlok@dalrrd.gov.za (Laelee.ScharnickVlok@dalrrd.gov.za)

RJanseVanRensburg@dalrrd.gov.za (RJanseVanRensburg@dalrrd.gov.za)

Nicole Abrahams (WR) (AbrahamsN@nra.co.za)

Subject: DBAR Notice WC 30/5/1/3/2/10361MP Stakeholders

 $\searrow$ 





From: Greenmined Comments

Sent: Friday, 16 May 2025 08:37

**To:** mm@skdm.co.za; manager@skdm.co.za; derickw@beaufortwestmun.co.za;

valenciag@beaufortwestmun.co.za; bwmmayor@beaufortwestmun.co.za;

siasreynolds@yahoo.com; waseefa.dhansay@westerncape.gov.za; ceoheritage@westerncape.gov.za; aduffell-canham@capenature.co.za;

iadams@capenature.co.za; dgeldenhuys@capenature.co.za; ecloete@capenature.co.za; estuaries@capenature.co.za;

landusegeorge@capenature.co.za; cfordham@capenature.co.za; msimons@capenature.co.za; cor.vanderwalt@westerncape.gov.za;

info@elsenburg.com; gizellevw@elsenburg.com; MashuduMa@Dalrrd.gov.za; phyllisp@elsenburg.com; FAlbertus@dffe.gov.za; Nbpillay@dffe.gov.za; Uvbloem@dffe.gov.za; jedutoit@environment.gov.za; bcadmin@dffe.gov.za; slekota@dffe.gov.za; TMbambo@dffe.gov.za; pkershaw@dffe.gov.za; RossS2

@dws.gov.za; Ngxebas@dws.gov.za; MpumelaN@dws.gov.za; DweniN@dws.gov.za;

ecohead@westerncape.gov.za; Adri.LaMeyer@westerncape.gov.za;

ayesha. hamdulay@westerncape.gov.za; Andre.oosthuizen@westerncape.gov.za;

Danie.Swanepoel@westerncape.gov.za;

DEADPEIAAdmin.George@westerncape.gov.za;

Robert.Macdonald@westerncape.gov.za; carol.benadie@westerncape.gov.za; Jacqui.Gooch@westerncape.gov.za; vanessa.stoffels@westerncape.gov.za; carinne.muller@westerncape.gov.za; HOD.Infrastructure@westerncape.gov.za; Wilmari.Immelman@westerncape.gov.za; Xander.Smuts@westerncape.gov.za;

Evan.Burger@westerncape.gov.za; devlin.fortuin@westerncape.gov.za; Candice.VanReenen@labour.gov.za; Fezeka.Ngalo@LABOUR.gov.za; lubabalo.mbekeni@dalrrd.gov.za; Maroeda.johnson@dalrrd.gov.za; Kholeka.Ngonyama@dalrrd.gov.za; Laelee.ScharnickVlok@dalrrd.gov.za;

RJanseVanRensburg@dalrrd.gov.za; Nicole Abrahams (WR)

**Subject:** DBAR Notice WC 30/5/1/3/2/10361MP Stakeholders

**Attachments:** DBAR Notice - CZ Sand Mine.pdf

RE: NOTICE OF THE DRAFT BASIC ASSESSMENT REPORT AND ENVIRONMENTAL MANAGEMENT PROGRAMME FOR A MINING PERMIT APPLICATION IN TERMS OF THE MINERALS AND PETROLEUM RESOURCES DEVELOPMENT ACT, 2002 (ACT NO 28 OF 2002) (MPRDA), THE NATIONAL ENVIRONMENTAL MANAGEMENT ACT, 1998 (ACT 107 OF 1998) (NEMA), AND THE ENVIRONMENTAL IMPACT ASSESSMENT REGULATIONS, 2014 (AS AMENDED) (EIA REGULATIONS) SUBMITTED BY CZ SAND MINE (PTY) LTD. REFERENCE NUMBER: WC30/5/1/3/2/10361MP

The Draft Basic Assessment Report (DBAR) with Environmental Management Programme (EMPR), for the proposed mining of sand on a portion of the remaining portion of the Farm Rhenosterkop no 155, Registration Division of Beaufort West, the Western Cape Province, is now available for your perusal. A copy of the document can be obtained from Greenmined Environmental (Pty) Ltd upon request or downloaded from the company website at <a href="https://www.greenmined.com/mining-permits/">https://www.greenmined.com/mining-permits/</a>.

Should you be interested your comments are kindly requested on the DBAR & EMPR. A thirty-day commenting period, ending on **17 June 2025**, will be allowed for comments. Your comments must be in writing and can be submitted via e-mail and/or post.

Please do not hesitate to contact us in the event of any uncertainties and please ensure that your contact details are included with your comments.

If we do not receive any comments from you before the end of the commenting period, it will be accepted that you do not have any additional objections/comments about the project. We trust that you find it in order and kindly await your comments on this report.

Kindly contact Murchellin Saal at (076) 792 6327 or Tel (021) 851 2673, (Fax) (086) 546 0579, (email) murchellin.s@greenmined.co.za should you require any additional information.

Kind Regards/Vriendelike Groete Anel Olivier Project Administrator



Tel: 021 851 2673
Cell: 067 417 2654
Fax: 086 546 0579
www.greenmined.com

106 Baker Square, Paardevlei
De Beers Avenue
Somerset West
7130

Suite 62, Private Bag x15
Somerset West, 7129

"the goal isn't to live forever, it is to protect a planet that will"

**From:** Greenmined Comments

**Sent:** Wednesday, 21 May 2025 12:58

To: 'wilhelmina.adams@westerncape.gov.za'

Subject: DBAR Notice WC 30/5/1/3/2/10361MP

Attachments: DBAR Notice - CZ Sand Mine.pdf

Dear Madame,

RE: NOTICE OF THE DRAFT BASIC ASSESSMENT REPORT AND ENVIRONMENTAL MANAGEMENT PROGRAMME FOR A MINING PERMIT APPLICATION IN TERMS OF THE MINERALS AND PETROLEUM RESOURCES DEVELOPMENT ACT, 2002 (ACT NO 28 OF 2002) (MPRDA), THE NATIONAL ENVIRONMENTAL MANAGEMENT ACT, 1998 (ACT 107 OF 1998) (NEMA), AND THE ENVIRONMENTAL IMPACT ASSESSMENT REGULATIONS, 2014 (AS AMENDED) (EIA REGULATIONS) SUBMITTED BY CZ SAND MINE (PTY) LTD. REFERENCE NUMBER: WC30/5/1/3/2/10361MP

The Draft Basic Assessment Report (DBAR) with Environmental Management Programme (EMPR), for the proposed mining of sand on a portion of the remaining portion of the Farm Rhenosterkop no 155, Registration Division of Beaufort West, the Western Cape Province, is now available for your perusal. A copy of the document can be obtained from Greenmined Environmental (Pty) Ltd upon request or downloaded from the company website at <a href="https://www.greenmined.com/mining-permits/">https://www.greenmined.com/mining-permits/</a>.

Should you be interested your comments are kindly requested on the DBAR & EMPR. A thirty-day commenting period, ending on **17 June 2025**, will be allowed for comments. Your comments must be in writing and can be submitted via e-mail and/or post.

Please do not hesitate to contact us in the event of any uncertainties and please ensure that your contact details are included with your comments.

If we do not receive any comments from you before the end of the commenting period, it will be accepted that you do not have any additional objections/comments about the project. We trust that you find it in order and kindly await your comments on this report.

Kindly contact Murchellin Saal at (076) 792 6327 or Tel (021) 851 2673, (Fax) (086) 546 0579, (email) murchellin.s@greenmined.co.za should you require any additional information.

Kind Regards/Vriendelike Groete Anel Olivier



Tel: 021 851 2673
Cell: 067 417 2654
Fax: 086 546 0579
www.greenmined.com

106 Baker Square, Paardevlei
De Beers Avenue
Somerset West
7130
Suite 62, Private Bag x15
Somerset West, 7129

"the goal isn't to live forever, it is to protect a planet that will"

**From:** Microsoft Outlook

<MicrosoftExchange329e71ec88ae4615bbc36ab6ce41109e@rbx.raubex.com>

**To:** wilhelmina.adams@westerncape.gov.za

**Sent:** Wednesday, 21 May 2025 12:56

**Subject:** Relayed: DBAR Notice WC 30/5/1/3/2/10361MP

# Delivery to these recipients or groups is complete, but no delivery notification was sent by the destination server:

wilhelmina.adams@westerncape.gov.za (wilhelmina.adams@westerncape.gov.za)

Subject: DBAR Notice WC 30/5/1/3/2/10361MP



From: Microsoft Outlook

<MicrosoftExchange329e71ec88ae4615bbc36ab6ce41109e@rbx.raubex.com>
To:
mm@skdm.co.za; manager@skdm.co.za; derickw@beaufortwestmun.co.za;

valenciag@beaufortwestmun.co.za; bwmmayor@beaufortwestmun.co.za;

siasreynolds@yahoo.com; waseefa.dhansay@westerncape.gov.za; ceoheritage@westerncape.gov.za; aduffell-canham@capenature.co.za;

iadams@capenature.co.za; dgeldenhuys@capenature.co.za; ecloete@capenature.co.za; estuaries@capenature.co.za;

landusegeorge@capenature.co.za; cfordham@capenature.co.za; msimons@capenature.co.za; cor.vanderwalt@westerncape.gov.za;

info@elsenburg.com; gizellevw@elsenburg.com; MashuduMa@Dalrrd.gov.za; phyllisp@elsenburg.com; FAlbertus@dffe.gov.za; Nbpillay@dffe.gov.za; Uvbloem@dffe.gov.za; jedutoit@environment.gov.za; bcadmin@dffe.gov.za; slekota@dffe.gov.za; TMbambo@dffe.gov.za; pkershaw@dffe.gov.za; RossS2

@dws.gov.za; Ngxebas@dws.gov.za; MpumelaN@dws.gov.za; DweniN@dws.gov.za;

ecohead@westerncape.gov.za; Adri.LaMeyer@westerncape.gov.za;

ayesha. hamdulay@westerncape.gov.za; Andre.oosthuizen@westerncape.gov.za;

Danie.Swanepoel@westerncape.gov.za;

DEADPEIAAdmin.George@westerncape.gov.za;

Robert.Macdonald@westerncape.gov.za; carol.benadie@westerncape.gov.za; Jacqui.Gooch@westerncape.gov.za; vanessa.stoffels@westerncape.gov.za; carinne.muller@westerncape.gov.za; HOD.Infrastructure@westerncape.gov.za; Wilmari.Immelman@westerncape.gov.za; Xander.Smuts@westerncape.gov.za;

Evan.Burger@westerncape.gov.za; devlin.fortuin@westerncape.gov.za; Candice.VanReenen@labour.gov.za; Fezeka.Ngalo@LABOUR.gov.za; lubabalo.mbekeni@dalrrd.gov.za; Maroeda.johnson@dalrrd.gov.za; Kholeka.Ngonyama@dalrrd.gov.za; Laelee.ScharnickVlok@dalrrd.gov.za;

RJanseVanRensburg@dalrrd.gov.za; Nicole Abrahams (WR)

**Sent:** Friday, 16 May 2025 08:37

**Subject:** Relayed: DBAR Notice WC 30/5/1/3/2/10361MP Stakeholders

# Delivery to these recipients or groups is complete, but no delivery notification was sent by the destination server:

mm@skdm.co.za (mm@skdm.co.za)

manager@skdm.co.za (manager@skdm.co.za)

derickw@beaufortwestmun.co.za (derickw@beaufortwestmun.co.za)

valenciag@beaufortwestmun.co.za (valenciag@beaufortwestmun.co.za)

<u>bwmmayor@beaufortwestmun.co.za</u> (<u>bwmmayor@beaufortwestmun.co.za</u>)

siasreynolds@yahoo.com (siasreynolds@yahoo.com)

waseefa.dhansay@westerncape.gov.za (waseefa.dhansay@westerncape.gov.za)

ceoheritage@westerncape.gov.za (ceoheritage@westerncape.gov.za)

aduffell-canham@capenature.co.za (aduffell-canham@capenature.co.za)

iadams@capenature.co.za (iadams@capenature.co.za)

dgeldenhuys@capenature.co.za (dgeldenhuys@capenature.co.za) ecloete@capenature.co.za (ecloete@capenature.co.za) estuaries@capenature.co.za (estuaries@capenature.co.za) landusegeorge@capenature.co.za (landusegeorge@capenature.co.za) cfordham@capenature.co.za (cfordham@capenature.co.za) msimons@capenature.co.za (msimons@capenature.co.za) cor.vanderwalt@westerncape.gov.za (cor.vanderwalt@westerncape.gov.za) info@elsenburg.com (info@elsenburg.com) gizellevw@elsenburg.com (gizellevw@elsenburg.com) MashuduMa@Dalrrd.gov.za (MashuduMa@Dalrrd.gov.za) phyllisp@elsenburg.com (phyllisp@elsenburg.com) FAlbertus@dffe.gov.za (FAlbertus@dffe.gov.za) Nbpillay@dffe.gov.za (Nbpillay@dffe.gov.za) Uvbloem@dffe.gov.za (Uvbloem@dffe.gov.za) jedutoit@environment.gov.za (jedutoit@environment.gov.za) bcadmin@dffe.gov.za (bcadmin@dffe.gov.za) slekota@dffe.gov.za (slekota@dffe.gov.za) TMbambo@dffe.gov.za (TMbambo@dffe.gov.za) pkershaw@dffe.gov.za (pkershaw@dffe.gov.za) RossS2@dws.gov.za (RossS2@dws.gov.za) Ngxebas@dws.gov.za (Ngxebas@dws.gov.za) MpumelaN@dws.gov.za (MpumelaN@dws.gov.za) DweniN@dws.gov.za (DweniN@dws.gov.za) ecohead@westerncape.gov.za (ecohead@westerncape.gov.za) Adri.LaMeyer@westerncape.gov.za (Adri.LaMeyer@westerncape.gov.za) ayesha.hamdulay@westerncape.gov.za (ayesha.hamdulay@westerncape.gov.za) Andre.oosthuizen@westerncape.gov.za (Andre.oosthuizen@westerncape.gov.za) <u>Danie.Swanepoel@westerncape.gov.za</u> (<u>Danie.Swanepoel@westerncape.gov.za</u>) DEADPEIAAdmin.George@westerncape.gov.za) Robert.Macdonald@westerncape.gov.za (Robert.Macdonald@westerncape.gov.za)

carol.benadie@westerncape.gov.za (carol.benadie@westerncape.gov.za)

<u>Jacqui.Gooch@westerncape.gov.za</u> (<u>Jacqui.Gooch@westerncape.gov.za</u>)

vanessa.stoffels@westerncape.gov.za (vanessa.stoffels@westerncape.gov.za)

carinne.muller@westerncape.gov.za (carinne.muller@westerncape.gov.za)

HOD.Infrastructure@westerncape.gov.za (HOD.Infrastructure@westerncape.gov.za)

Wilmari.Immelman@westerncape.gov.za (Wilmari.Immelman@westerncape.gov.za)

Xander.Smuts@westerncape.gov.za (Xander.Smuts@westerncape.gov.za)

Evan.Burger@westerncape.gov.za (Evan.Burger@westerncape.gov.za)

devlin.fortuin@westerncape.gov.za (devlin.fortuin@westerncape.gov.za)

Candice.VanReenen@labour.gov.za (Candice.VanReenen@labour.gov.za)

Fezeka.Ngalo@LABOUR.gov.za (Fezeka.Ngalo@LABOUR.gov.za)

lubabalo.mbekeni@dalrrd.gov.za (lubabalo.mbekeni@dalrrd.gov.za)

Maroeda.johnson@dalrrd.gov.za (Maroeda.johnson@dalrrd.gov.za)

Kholeka.Ngonyama@dalrrd.gov.za (Kholeka.Ngonyama@dalrrd.gov.za)

Laelee.ScharnickVlok@dalrrd.gov.za (Laelee.ScharnickVlok@dalrrd.gov.za)

RJanseVanRensburg@dalrrd.gov.za (RJanseVanRensburg@dalrrd.gov.za)

Nicole Abrahams (WR) (AbrahamsN@nra.co.za)

Subject: DBAR Notice WC 30/5/1/3/2/10361MP Stakeholders

 $\searrow$ 

PROOF OF CORRESPONDENCE WITH MRS V STOFFELS FROM THE DEPARTMENT OF TRANSPORT AND PUBLIC WORKS WESTERN CAPE OFFICE ON THE 16TH OF MAY 2025

From: Greenmined Comments

Sent: Friday, 16 May 2025 08:37

**To:** mm@skdm.co.za; manager@skdm.co.za; derickw@beaufortwestmun.co.za;

valenciag@beaufortwestmun.co.za; bwmmayor@beaufortwestmun.co.za;

siasreynolds@yahoo.com; waseefa.dhansay@westerncape.gov.za; ceoheritage@westerncape.gov.za; aduffell-canham@capenature.co.za;

iadams@capenature.co.za; dgeldenhuys@capenature.co.za; ecloete@capenature.co.za; estuaries@capenature.co.za;

landusegeorge@capenature.co.za; cfordham@capenature.co.za; msimons@capenature.co.za; cor.vanderwalt@westerncape.gov.za;

info@elsenburg.com; gizellevw@elsenburg.com; MashuduMa@Dalrrd.gov.za; phyllisp@elsenburg.com; FAlbertus@dffe.gov.za; Nbpillay@dffe.gov.za; Uvbloem@dffe.gov.za; jedutoit@environment.gov.za; bcadmin@dffe.gov.za; slekota@dffe.gov.za; TMbambo@dffe.gov.za; pkershaw@dffe.gov.za; RossS2

@dws.gov.za; Ngxebas@dws.gov.za; MpumelaN@dws.gov.za; DweniN@dws.gov.za;

ecohead@westerncape.gov.za; Adri.LaMeyer@westerncape.gov.za;

ayesha. hamdulay@westerncape.gov.za; Andre.oosthuizen@westerncape.gov.za;

Danie.Swanepoel@westerncape.gov.za;

DEADPEIAAdmin.George@westerncape.gov.za;

Robert.Macdonald@westerncape.gov.za; carol.benadie@westerncape.gov.za; Jacqui.Gooch@westerncape.gov.za; vanessa.stoffels@westerncape.gov.za; carinne.muller@westerncape.gov.za; HOD.Infrastructure@westerncape.gov.za; Wilmari.Immelman@westerncape.gov.za; Xander.Smuts@westerncape.gov.za;

Evan.Burger@westerncape.gov.za; devlin.fortuin@westerncape.gov.za; Candice.VanReenen@labour.gov.za; Fezeka.Ngalo@LABOUR.gov.za; lubabalo.mbekeni@dalrrd.gov.za; Maroeda.johnson@dalrrd.gov.za; Kholeka.Ngonyama@dalrrd.gov.za; Laelee.ScharnickVlok@dalrrd.gov.za;

RJanseVanRensburg@dalrrd.gov.za; Nicole Abrahams (WR)

**Subject:** DBAR Notice WC 30/5/1/3/2/10361MP Stakeholders

**Attachments:** DBAR Notice - CZ Sand Mine.pdf

RE: NOTICE OF THE DRAFT BASIC ASSESSMENT REPORT AND ENVIRONMENTAL MANAGEMENT PROGRAMME FOR A MINING PERMIT APPLICATION IN TERMS OF THE MINERALS AND PETROLEUM RESOURCES DEVELOPMENT ACT, 2002 (ACT NO 28 OF 2002) (MPRDA), THE NATIONAL ENVIRONMENTAL MANAGEMENT ACT, 1998 (ACT 107 OF 1998) (NEMA), AND THE ENVIRONMENTAL IMPACT ASSESSMENT REGULATIONS, 2014 (AS AMENDED) (EIA REGULATIONS) SUBMITTED BY CZ SAND MINE (PTY) LTD. REFERENCE NUMBER: WC30/5/1/3/2/10361MP

The Draft Basic Assessment Report (DBAR) with Environmental Management Programme (EMPR), for the proposed mining of sand on a portion of the remaining portion of the Farm Rhenosterkop no 155, Registration Division of Beaufort West, the Western Cape Province, is now available for your perusal. A copy of the document can be obtained from Greenmined Environmental (Pty) Ltd upon request or downloaded from the company website at <a href="https://www.greenmined.com/mining-permits/">https://www.greenmined.com/mining-permits/</a>.

Should you be interested your comments are kindly requested on the DBAR & EMPR. A thirty-day commenting period, ending on **17 June 2025**, will be allowed for comments. Your comments must be in writing and can be submitted via e-mail and/or post.

Please do not hesitate to contact us in the event of any uncertainties and please ensure that your contact details are included with your comments.

If we do not receive any comments from you before the end of the commenting period, it will be accepted that you do not have any additional objections/comments about the project. We trust that you find it in order and kindly await your comments on this report.

Kindly contact Murchellin Saal at (076) 792 6327 or Tel (021) 851 2673, (Fax) (086) 546 0579, (email) murchellin.s@greenmined.co.za should you require any additional information.

Kind Regards/Vriendelike Groete Anel Olivier Project Administrator



Tel: 021 851 2673
Cell: 067 417 2654
Fax: 086 546 0579
www.greenmined.com

106 Baker Square, Paardevlei
De Beers Avenue
Somerset West
7130

Suite 62, Private Bag x15
Somerset West, 7129

"the goal isn't to live forever, it is to protect a planet that will"

From: Microsoft Outlook

<MicrosoftExchange329e71ec88ae4615bbc36ab6ce41109e@rbx.raubex.com>
To:
mm@skdm.co.za; manager@skdm.co.za; derickw@beaufortwestmun.co.za;

valenciag@beaufortwestmun.co.za; bwmmayor@beaufortwestmun.co.za;

siasreynolds@yahoo.com; waseefa.dhansay@westerncape.gov.za; ceoheritage@westerncape.gov.za; aduffell-canham@capenature.co.za;

iadams@capenature.co.za; dgeldenhuys@capenature.co.za; ecloete@capenature.co.za; estuaries@capenature.co.za;

landusegeorge@capenature.co.za; cfordham@capenature.co.za; msimons@capenature.co.za; cor.vanderwalt@westerncape.gov.za;

info@elsenburg.com; gizellevw@elsenburg.com; MashuduMa@Dalrrd.gov.za; phyllisp@elsenburg.com; FAlbertus@dffe.gov.za; Nbpillay@dffe.gov.za; Uvbloem@dffe.gov.za; jedutoit@environment.gov.za; bcadmin@dffe.gov.za; slekota@dffe.gov.za; TMbambo@dffe.gov.za; pkershaw@dffe.gov.za; RossS2

@dws.gov.za; Ngxebas@dws.gov.za; MpumelaN@dws.gov.za; DweniN@dws.gov.za;

ecohead@westerncape.gov.za; Adri.LaMeyer@westerncape.gov.za;

ayesha. hamdulay@westerncape.gov.za; Andre.oosthuizen@westerncape.gov.za;

Danie.Swanepoel@westerncape.gov.za;

DEADPEIAAdmin.George@westerncape.gov.za;

Robert.Macdonald@westerncape.gov.za; carol.benadie@westerncape.gov.za; Jacqui.Gooch@westerncape.gov.za; vanessa.stoffels@westerncape.gov.za; carinne.muller@westerncape.gov.za; HOD.Infrastructure@westerncape.gov.za; Wilmari.Immelman@westerncape.gov.za; Xander.Smuts@westerncape.gov.za;

Evan.Burger@westerncape.gov.za; devlin.fortuin@westerncape.gov.za; Candice.VanReenen@labour.gov.za; Fezeka.Ngalo@LABOUR.gov.za; lubabalo.mbekeni@dalrrd.gov.za; Maroeda.johnson@dalrrd.gov.za; Kholeka.Ngonyama@dalrrd.gov.za; Laelee.ScharnickVlok@dalrrd.gov.za;

RJanseVanRensburg@dalrrd.gov.za; Nicole Abrahams (WR)

**Sent:** Friday, 16 May 2025 08:37

**Subject:** Relayed: DBAR Notice WC 30/5/1/3/2/10361MP Stakeholders

# Delivery to these recipients or groups is complete, but no delivery notification was sent by the destination server:

mm@skdm.co.za (mm@skdm.co.za)

manager@skdm.co.za (manager@skdm.co.za)

derickw@beaufortwestmun.co.za (derickw@beaufortwestmun.co.za)

valenciag@beaufortwestmun.co.za (valenciag@beaufortwestmun.co.za)

<u>bwmmayor@beaufortwestmun.co.za</u> (<u>bwmmayor@beaufortwestmun.co.za</u>)

siasreynolds@yahoo.com (siasreynolds@yahoo.com)

waseefa.dhansay@westerncape.gov.za (waseefa.dhansay@westerncape.gov.za)

ceoheritage@westerncape.gov.za (ceoheritage@westerncape.gov.za)

aduffell-canham@capenature.co.za (aduffell-canham@capenature.co.za)

iadams@capenature.co.za (iadams@capenature.co.za)

dgeldenhuys@capenature.co.za (dgeldenhuys@capenature.co.za) ecloete@capenature.co.za (ecloete@capenature.co.za) estuaries@capenature.co.za (estuaries@capenature.co.za) landusegeorge@capenature.co.za (landusegeorge@capenature.co.za) cfordham@capenature.co.za (cfordham@capenature.co.za) msimons@capenature.co.za (msimons@capenature.co.za) cor.vanderwalt@westerncape.gov.za (cor.vanderwalt@westerncape.gov.za) info@elsenburg.com (info@elsenburg.com) gizellevw@elsenburg.com (gizellevw@elsenburg.com) MashuduMa@Dalrrd.gov.za (MashuduMa@Dalrrd.gov.za) phyllisp@elsenburg.com (phyllisp@elsenburg.com) FAlbertus@dffe.gov.za (FAlbertus@dffe.gov.za) Nbpillay@dffe.gov.za (Nbpillay@dffe.gov.za) Uvbloem@dffe.gov.za (Uvbloem@dffe.gov.za) jedutoit@environment.gov.za (jedutoit@environment.gov.za) bcadmin@dffe.gov.za (bcadmin@dffe.gov.za) slekota@dffe.gov.za (slekota@dffe.gov.za) TMbambo@dffe.gov.za (TMbambo@dffe.gov.za) pkershaw@dffe.gov.za (pkershaw@dffe.gov.za) RossS2@dws.gov.za (RossS2@dws.gov.za) Ngxebas@dws.gov.za (Ngxebas@dws.gov.za) MpumelaN@dws.gov.za (MpumelaN@dws.gov.za) DweniN@dws.gov.za (DweniN@dws.gov.za) ecohead@westerncape.gov.za (ecohead@westerncape.gov.za) Adri.LaMeyer@westerncape.gov.za (Adri.LaMeyer@westerncape.gov.za) ayesha.hamdulay@westerncape.gov.za (ayesha.hamdulay@westerncape.gov.za) Andre.oosthuizen@westerncape.gov.za (Andre.oosthuizen@westerncape.gov.za) <u>Danie.Swanepoel@westerncape.gov.za</u> (<u>Danie.Swanepoel@westerncape.gov.za</u>) DEADPEIAAdmin.George@westerncape.gov.za) Robert.Macdonald@westerncape.gov.za (Robert.Macdonald@westerncape.gov.za)

carol.benadie@westerncape.gov.za (carol.benadie@westerncape.gov.za)

<u>Jacqui.Gooch@westerncape.gov.za</u> (<u>Jacqui.Gooch@westerncape.gov.za</u>)

vanessa.stoffels@westerncape.gov.za (vanessa.stoffels@westerncape.gov.za)

carinne.muller@westerncape.gov.za (carinne.muller@westerncape.gov.za)

HOD.Infrastructure@westerncape.gov.za (HOD.Infrastructure@westerncape.gov.za)

Wilmari.Immelman@westerncape.gov.za (Wilmari.Immelman@westerncape.gov.za)

Xander.Smuts@westerncape.gov.za (Xander.Smuts@westerncape.gov.za)

Evan.Burger@westerncape.gov.za (Evan.Burger@westerncape.gov.za)

devlin.fortuin@westerncape.gov.za (devlin.fortuin@westerncape.gov.za)

Candice.VanReenen@labour.gov.za (Candice.VanReenen@labour.gov.za)

Fezeka.Ngalo@LABOUR.gov.za (Fezeka.Ngalo@LABOUR.gov.za)

lubabalo.mbekeni@dalrrd.gov.za (lubabalo.mbekeni@dalrrd.gov.za)

Maroeda.johnson@dalrrd.gov.za (Maroeda.johnson@dalrrd.gov.za)

Kholeka.Ngonyama@dalrrd.gov.za (Kholeka.Ngonyama@dalrrd.gov.za)

Laelee.ScharnickVlok@dalrrd.gov.za (Laelee.ScharnickVlok@dalrrd.gov.za)

RJanseVanRensburg@dalrrd.gov.za (RJanseVanRensburg@dalrrd.gov.za)

Nicole Abrahams (WR) (AbrahamsN@nra.co.za)

Subject: DBAR Notice WC 30/5/1/3/2/10361MP Stakeholders

 $\searrow$ 

From: Xander Smuts < Xander.Smuts@westerncape.gov.za>

**To:** Greenmined Comments **Sent:** Tuesday, 20 May 2025 08:44

**Subject:** Read: DBAR Notice WC 30/5/1/3/2/10361MP Stakeholders

### Your message

To: Xander Smuts

Subject: DBAR Notice WC 30/5/1/3/2/10361MP Stakeholders

Sent: Friday, May 16, 2025 8:36:48 AM (UTC+02:00) Harare, Pretoria

was read on Tuesday, May 20, 2025 8:43:29 AM (UTC+02:00) Harare, Pretoria.

From: Wilmari Immelman < Wilmari.Immelman@westerncape.gov.za>

**To:** Greenmined Comments **Sent:** Friday, 16 May 2025 08:56

**Subject:** Read: DBAR Notice WC 30/5/1/3/2/10361MP Stakeholders

### Your message

To: Wilmari Immelman

Subject: DBAR Notice WC 30/5/1/3/2/10361MP Stakeholders

Sent: Friday, May 16, 2025 8:36:48 AM (UTC+02:00) Harare, Pretoria

was read on Friday, May 16, 2025 8:55:15 AM (UTC+02:00) Harare, Pretoria.

From: Vanessa Stoffels <Vanessa.Stoffels@westerncape.gov.za>

**Sent:** Friday, 16 May 2025 08:39 **To:** Greenmined Comments

**Subject:** Automatic reply: DBAR Notice WC 30/5/1/3/2/10361MP Stakeholders

Good day

I'm currently on of office from 15th to 19th May. Please expect delayed response.

Kind regards

Vanessa

<sup>&</sup>quot;All views or opinions expressed in this electronic message and its attachments are the view of the sender and do not necessarily reflect the views and opinions of the Western Cape Government (the WCG). No employee of the WCG is entitled to conclude a binding contract on behalf of the WCG unless he/she is an accounting officer of the WCG, or his or her authorised representative. The information contained in this message and its attachments may be confidential or privileged and is for the use of the named recipient only, except where the sender specifically states otherwise.

If you are not the intended recipient you may not copy or deliver this message to anyone."

From: Microsoft Outlook

<MicrosoftExchange329e71ec88ae4615bbc36ab6ce41109e@rbx.raubex.com>
To:
mm@skdm.co.za; manager@skdm.co.za; derickw@beaufortwestmun.co.za;

valenciag@beaufortwestmun.co.za; bwmmayor@beaufortwestmun.co.za;

siasreynolds@yahoo.com; waseefa.dhansay@westerncape.gov.za; ceoheritage@westerncape.gov.za; aduffell-canham@capenature.co.za;

iadams@capenature.co.za; dgeldenhuys@capenature.co.za; ecloete@capenature.co.za; estuaries@capenature.co.za;

landusegeorge@capenature.co.za; cfordham@capenature.co.za; msimons@capenature.co.za; cor.vanderwalt@westerncape.gov.za;

info@elsenburg.com; gizellevw@elsenburg.com; MashuduMa@Dalrrd.gov.za; phyllisp@elsenburg.com; FAlbertus@dffe.gov.za; Nbpillay@dffe.gov.za; Uvbloem@dffe.gov.za; jedutoit@environment.gov.za; bcadmin@dffe.gov.za; slekota@dffe.gov.za; TMbambo@dffe.gov.za; pkershaw@dffe.gov.za; RossS2

@dws.gov.za; Ngxebas@dws.gov.za; MpumelaN@dws.gov.za; DweniN@dws.gov.za;

ecohead@westerncape.gov.za; Adri.LaMeyer@westerncape.gov.za;

ayesha. hamdulay@westerncape.gov.za; Andre.oosthuizen@westerncape.gov.za;

Danie.Swanepoel@westerncape.gov.za;

DEADPEIAAdmin.George@westerncape.gov.za;

Robert.Macdonald@westerncape.gov.za; carol.benadie@westerncape.gov.za; Jacqui.Gooch@westerncape.gov.za; vanessa.stoffels@westerncape.gov.za; carinne.muller@westerncape.gov.za; HOD.Infrastructure@westerncape.gov.za; Wilmari.Immelman@westerncape.gov.za; Xander.Smuts@westerncape.gov.za;

Evan.Burger@westerncape.gov.za; devlin.fortuin@westerncape.gov.za; Candice.VanReenen@labour.gov.za; Fezeka.Ngalo@LABOUR.gov.za; lubabalo.mbekeni@dalrrd.gov.za; Maroeda.johnson@dalrrd.gov.za; Kholeka.Ngonyama@dalrrd.gov.za; Laelee.ScharnickVlok@dalrrd.gov.za;

RJanseVanRensburg@dalrrd.gov.za; Nicole Abrahams (WR)

**Sent:** Friday, 16 May 2025 08:37

**Subject:** Relayed: DBAR Notice WC 30/5/1/3/2/10361MP Stakeholders

# Delivery to these recipients or groups is complete, but no delivery notification was sent by the destination server:

mm@skdm.co.za (mm@skdm.co.za)

manager@skdm.co.za (manager@skdm.co.za)

derickw@beaufortwestmun.co.za (derickw@beaufortwestmun.co.za)

valenciag@beaufortwestmun.co.za (valenciag@beaufortwestmun.co.za)

<u>bwmmayor@beaufortwestmun.co.za</u> (<u>bwmmayor@beaufortwestmun.co.za</u>)

siasreynolds@yahoo.com (siasreynolds@yahoo.com)

waseefa.dhansay@westerncape.gov.za (waseefa.dhansay@westerncape.gov.za)

ceoheritage@westerncape.gov.za (ceoheritage@westerncape.gov.za)

aduffell-canham@capenature.co.za (aduffell-canham@capenature.co.za)

iadams@capenature.co.za (iadams@capenature.co.za)

dgeldenhuys@capenature.co.za (dgeldenhuys@capenature.co.za) ecloete@capenature.co.za (ecloete@capenature.co.za) estuaries@capenature.co.za (estuaries@capenature.co.za) landusegeorge@capenature.co.za (landusegeorge@capenature.co.za) cfordham@capenature.co.za (cfordham@capenature.co.za) msimons@capenature.co.za (msimons@capenature.co.za) cor.vanderwalt@westerncape.gov.za (cor.vanderwalt@westerncape.gov.za) info@elsenburg.com (info@elsenburg.com) gizellevw@elsenburg.com (gizellevw@elsenburg.com) MashuduMa@Dalrrd.gov.za (MashuduMa@Dalrrd.gov.za) phyllisp@elsenburg.com (phyllisp@elsenburg.com) FAlbertus@dffe.gov.za (FAlbertus@dffe.gov.za) Nbpillay@dffe.gov.za (Nbpillay@dffe.gov.za) Uvbloem@dffe.gov.za (Uvbloem@dffe.gov.za) jedutoit@environment.gov.za (jedutoit@environment.gov.za) bcadmin@dffe.gov.za (bcadmin@dffe.gov.za) slekota@dffe.gov.za (slekota@dffe.gov.za) TMbambo@dffe.gov.za (TMbambo@dffe.gov.za) pkershaw@dffe.gov.za (pkershaw@dffe.gov.za) RossS2@dws.gov.za (RossS2@dws.gov.za) Ngxebas@dws.gov.za (Ngxebas@dws.gov.za) MpumelaN@dws.gov.za (MpumelaN@dws.gov.za) DweniN@dws.gov.za (DweniN@dws.gov.za) ecohead@westerncape.gov.za (ecohead@westerncape.gov.za) Adri.LaMeyer@westerncape.gov.za (Adri.LaMeyer@westerncape.gov.za) ayesha.hamdulay@westerncape.gov.za (ayesha.hamdulay@westerncape.gov.za) Andre.oosthuizen@westerncape.gov.za (Andre.oosthuizen@westerncape.gov.za) <u>Danie.Swanepoel@westerncape.gov.za</u> (<u>Danie.Swanepoel@westerncape.gov.za</u>) DEADPEIAAdmin.George@westerncape.gov.za) Robert.Macdonald@westerncape.gov.za (Robert.Macdonald@westerncape.gov.za)

carol.benadie@westerncape.gov.za (carol.benadie@westerncape.gov.za)

<u>Jacqui.Gooch@westerncape.gov.za</u> (<u>Jacqui.Gooch@westerncape.gov.za</u>)

vanessa.stoffels@westerncape.gov.za (vanessa.stoffels@westerncape.gov.za)

carinne.muller@westerncape.gov.za (carinne.muller@westerncape.gov.za)

HOD.Infrastructure@westerncape.gov.za (HOD.Infrastructure@westerncape.gov.za)

Wilmari.Immelman@westerncape.gov.za (Wilmari.Immelman@westerncape.gov.za)

Xander.Smuts@westerncape.gov.za (Xander.Smuts@westerncape.gov.za)

Evan.Burger@westerncape.gov.za (Evan.Burger@westerncape.gov.za)

devlin.fortuin@westerncape.gov.za (devlin.fortuin@westerncape.gov.za)

Candice.VanReenen@labour.gov.za (Candice.VanReenen@labour.gov.za)

Fezeka.Ngalo@LABOUR.gov.za (Fezeka.Ngalo@LABOUR.gov.za)

lubabalo.mbekeni@dalrrd.gov.za (lubabalo.mbekeni@dalrrd.gov.za)

Maroeda.johnson@dalrrd.gov.za (Maroeda.johnson@dalrrd.gov.za)

Kholeka.Ngonyama@dalrrd.gov.za (Kholeka.Ngonyama@dalrrd.gov.za)

Laelee.ScharnickVlok@dalrrd.gov.za (Laelee.ScharnickVlok@dalrrd.gov.za)

RJanseVanRensburg@dalrrd.gov.za (RJanseVanRensburg@dalrrd.gov.za)

Nicole Abrahams (WR) (AbrahamsN@nra.co.za)

Subject: DBAR Notice WC 30/5/1/3/2/10361MP Stakeholders

 $\checkmark$ 

# PROOF OF CORRESPONDENCE WITH MR X SMUTS FROM THE DEPARTMENT OF TRANSPORT AND PUBLIC WORKS GEORGE OFFICE ON THE 16TH OF MAY 2025

From: Greenmined Comments

Sent: Friday, 16 May 2025 08:37

**To:** mm@skdm.co.za; manager@skdm.co.za; derickw@beaufortwestmun.co.za;

valenciag@beaufortwestmun.co.za; bwmmayor@beaufortwestmun.co.za;

siasreynolds@yahoo.com; waseefa.dhansay@westerncape.gov.za; ceoheritage@westerncape.gov.za; aduffell-canham@capenature.co.za;

iadams@capenature.co.za; dgeldenhuys@capenature.co.za; ecloete@capenature.co.za; estuaries@capenature.co.za;

landusegeorge@capenature.co.za; cfordham@capenature.co.za; msimons@capenature.co.za; cor.vanderwalt@westerncape.gov.za;

info@elsenburg.com; gizellevw@elsenburg.com; MashuduMa@Dalrrd.gov.za; phyllisp@elsenburg.com; FAlbertus@dffe.gov.za; Nbpillay@dffe.gov.za; Uvbloem@dffe.gov.za; jedutoit@environment.gov.za; bcadmin@dffe.gov.za; slekota@dffe.gov.za; TMbambo@dffe.gov.za; pkershaw@dffe.gov.za; RossS2

@dws.gov.za; Ngxebas@dws.gov.za; MpumelaN@dws.gov.za; DweniN@dws.gov.za;

ecohead@westerncape.gov.za; Adri.LaMeyer@westerncape.gov.za;

ayesha. hamdulay@westerncape.gov.za; Andre.oosthuizen@westerncape.gov.za;

Danie.Swanepoel@westerncape.gov.za;

DEADPEIAAdmin.George@westerncape.gov.za;

Robert.Macdonald@westerncape.gov.za; carol.benadie@westerncape.gov.za; Jacqui.Gooch@westerncape.gov.za; vanessa.stoffels@westerncape.gov.za; carinne.muller@westerncape.gov.za; HOD.Infrastructure@westerncape.gov.za; Wilmari.Immelman@westerncape.gov.za; Xander.Smuts@westerncape.gov.za;

Evan.Burger@westerncape.gov.za; devlin.fortuin@westerncape.gov.za; Candice.VanReenen@labour.gov.za; Fezeka.Ngalo@LABOUR.gov.za; lubabalo.mbekeni@dalrrd.gov.za; Maroeda.johnson@dalrrd.gov.za; Kholeka.Ngonyama@dalrrd.gov.za; Laelee.ScharnickVlok@dalrrd.gov.za;

RJanseVanRensburg@dalrrd.gov.za; Nicole Abrahams (WR)

**Subject:** DBAR Notice WC 30/5/1/3/2/10361MP Stakeholders

**Attachments:** DBAR Notice - CZ Sand Mine.pdf

RE: NOTICE OF THE DRAFT BASIC ASSESSMENT REPORT AND ENVIRONMENTAL MANAGEMENT PROGRAMME FOR A MINING PERMIT APPLICATION IN TERMS OF THE MINERALS AND PETROLEUM RESOURCES DEVELOPMENT ACT, 2002 (ACT NO 28 OF 2002) (MPRDA), THE NATIONAL ENVIRONMENTAL MANAGEMENT ACT, 1998 (ACT 107 OF 1998) (NEMA), AND THE ENVIRONMENTAL IMPACT ASSESSMENT REGULATIONS, 2014 (AS AMENDED) (EIA REGULATIONS) SUBMITTED BY CZ SAND MINE (PTY) LTD. REFERENCE NUMBER: WC30/5/1/3/2/10361MP

The Draft Basic Assessment Report (DBAR) with Environmental Management Programme (EMPR), for the proposed mining of sand on a portion of the remaining portion of the Farm Rhenosterkop no 155, Registration Division of Beaufort West, the Western Cape Province, is now available for your perusal. A copy of the document can be obtained from Greenmined Environmental (Pty) Ltd upon request or downloaded from the company website at <a href="https://www.greenmined.com/mining-permits/">https://www.greenmined.com/mining-permits/</a>.

Should you be interested your comments are kindly requested on the DBAR & EMPR. A thirty-day commenting period, ending on **17 June 2025**, will be allowed for comments. Your comments must be in writing and can be submitted via e-mail and/or post.

Please do not hesitate to contact us in the event of any uncertainties and please ensure that your contact details are included with your comments.

If we do not receive any comments from you before the end of the commenting period, it will be accepted that you do not have any additional objections/comments about the project. We trust that you find it in order and kindly await your comments on this report.

Kindly contact Murchellin Saal at (076) 792 6327 or Tel (021) 851 2673, (Fax) (086) 546 0579, (email) murchellin.s@greenmined.co.za should you require any additional information.

Kind Regards/Vriendelike Groete Anel Olivier Project Administrator



Tel: 021 851 2673
Cell: 067 417 2654
Fax: 086 546 0579
www.greenmined.com

106 Baker Square, Paardevlei
De Beers Avenue
Somerset West
7130

Suite 62, Private Bag x15
Somerset West, 7129

"the goal isn't to live forever, it is to protect a planet that will"

**From:** Microsoft Outlook

<MicrosoftExchange329e71ec88ae4615bbc36ab6ce41109e@rbx.raubex.com>
To:
mm@skdm.co.za; manager@skdm.co.za; derickw@beaufortwestmun.co.za;

valenciag@beaufortwestmun.co.za; bwmmayor@beaufortwestmun.co.za;

siasreynolds@yahoo.com; waseefa.dhansay@westerncape.gov.za; ceoheritage@westerncape.gov.za; aduffell-canham@capenature.co.za;

iadams@capenature.co.za; dgeldenhuys@capenature.co.za; ecloete@capenature.co.za; estuaries@capenature.co.za;

landusegeorge@capenature.co.za; cfordham@capenature.co.za; msimons@capenature.co.za; cor.vanderwalt@westerncape.gov.za;

info@elsenburg.com; gizellevw@elsenburg.com; MashuduMa@Dalrrd.gov.za; phyllisp@elsenburg.com; FAlbertus@dffe.gov.za; Nbpillay@dffe.gov.za; Uvbloem@dffe.gov.za; jedutoit@environment.gov.za; bcadmin@dffe.gov.za; slekota@dffe.gov.za; TMbambo@dffe.gov.za; pkershaw@dffe.gov.za; RossS2

@dws.gov.za; Ngxebas@dws.gov.za; MpumelaN@dws.gov.za; DweniN@dws.gov.za;

ecohead@westerncape.gov.za; Adri.LaMeyer@westerncape.gov.za;

ayesha. hamdulay@westerncape.gov.za; Andre.oosthuizen@westerncape.gov.za;

Danie.Swanepoel@westerncape.gov.za;

DEADPEIAAdmin.George@westerncape.gov.za;

Robert.Macdonald@westerncape.gov.za; carol.benadie@westerncape.gov.za; Jacqui.Gooch@westerncape.gov.za; vanessa.stoffels@westerncape.gov.za; carinne.muller@westerncape.gov.za; HOD.Infrastructure@westerncape.gov.za; Wilmari.Immelman@westerncape.gov.za; Xander.Smuts@westerncape.gov.za;

Evan.Burger@westerncape.gov.za; devlin.fortuin@westerncape.gov.za; Candice.VanReenen@labour.gov.za; Fezeka.Ngalo@LABOUR.gov.za; lubabalo.mbekeni@dalrrd.gov.za; Maroeda.johnson@dalrrd.gov.za; Kholeka.Ngonyama@dalrrd.gov.za; Laelee.ScharnickVlok@dalrrd.gov.za;

RJanseVanRensburg@dalrrd.gov.za; Nicole Abrahams (WR)

**Sent:** Friday, 16 May 2025 08:37

**Subject:** Relayed: DBAR Notice WC 30/5/1/3/2/10361MP Stakeholders

# Delivery to these recipients or groups is complete, but no delivery notification was sent by the destination server:

mm@skdm.co.za (mm@skdm.co.za)

manager@skdm.co.za (manager@skdm.co.za)

derickw@beaufortwestmun.co.za (derickw@beaufortwestmun.co.za)

valenciag@beaufortwestmun.co.za (valenciag@beaufortwestmun.co.za)

<u>bwmmayor@beaufortwestmun.co.za</u> (<u>bwmmayor@beaufortwestmun.co.za</u>)

siasreynolds@yahoo.com (siasreynolds@yahoo.com)

waseefa.dhansay@westerncape.gov.za (waseefa.dhansay@westerncape.gov.za)

ceoheritage@westerncape.gov.za (ceoheritage@westerncape.gov.za)

aduffell-canham@capenature.co.za (aduffell-canham@capenature.co.za)

iadams@capenature.co.za (iadams@capenature.co.za)

dgeldenhuys@capenature.co.za (dgeldenhuys@capenature.co.za) ecloete@capenature.co.za (ecloete@capenature.co.za) estuaries@capenature.co.za (estuaries@capenature.co.za) landusegeorge@capenature.co.za (landusegeorge@capenature.co.za) cfordham@capenature.co.za (cfordham@capenature.co.za) msimons@capenature.co.za (msimons@capenature.co.za) cor.vanderwalt@westerncape.gov.za (cor.vanderwalt@westerncape.gov.za) info@elsenburg.com (info@elsenburg.com) gizellevw@elsenburg.com (gizellevw@elsenburg.com) MashuduMa@Dalrrd.gov.za (MashuduMa@Dalrrd.gov.za) phyllisp@elsenburg.com (phyllisp@elsenburg.com) FAlbertus@dffe.gov.za (FAlbertus@dffe.gov.za) Nbpillay@dffe.gov.za (Nbpillay@dffe.gov.za) Uvbloem@dffe.gov.za (Uvbloem@dffe.gov.za) jedutoit@environment.gov.za (jedutoit@environment.gov.za) bcadmin@dffe.gov.za (bcadmin@dffe.gov.za) slekota@dffe.gov.za (slekota@dffe.gov.za) TMbambo@dffe.gov.za (TMbambo@dffe.gov.za) pkershaw@dffe.gov.za (pkershaw@dffe.gov.za) RossS2@dws.gov.za (RossS2@dws.gov.za) Ngxebas@dws.gov.za (Ngxebas@dws.gov.za) MpumelaN@dws.gov.za (MpumelaN@dws.gov.za) DweniN@dws.gov.za (DweniN@dws.gov.za) ecohead@westerncape.gov.za (ecohead@westerncape.gov.za) Adri.LaMeyer@westerncape.gov.za (Adri.LaMeyer@westerncape.gov.za) ayesha.hamdulay@westerncape.gov.za (ayesha.hamdulay@westerncape.gov.za) Andre.oosthuizen@westerncape.gov.za (Andre.oosthuizen@westerncape.gov.za) <u>Danie.Swanepoel@westerncape.gov.za</u> (<u>Danie.Swanepoel@westerncape.gov.za</u>) DEADPEIAAdmin.George@westerncape.gov.za) Robert.Macdonald@westerncape.gov.za (Robert.Macdonald@westerncape.gov.za)

carol.benadie@westerncape.gov.za (carol.benadie@westerncape.gov.za)

<u>Jacqui.Gooch@westerncape.gov.za</u> (<u>Jacqui.Gooch@westerncape.gov.za</u>)

vanessa.stoffels@westerncape.gov.za (vanessa.stoffels@westerncape.gov.za)

carinne.muller@westerncape.gov.za (carinne.muller@westerncape.gov.za)

HOD.Infrastructure@westerncape.gov.za (HOD.Infrastructure@westerncape.gov.za)

Wilmari.Immelman@westerncape.gov.za (Wilmari.Immelman@westerncape.gov.za)

Xander.Smuts@westerncape.gov.za (Xander.Smuts@westerncape.gov.za)

<u>Evan.Burger@westerncape.gov.za</u> (<u>Evan.Burger@westerncape.gov.za</u>)

devlin.fortuin@westerncape.gov.za (devlin.fortuin@westerncape.gov.za)

Candice.VanReenen@labour.gov.za (Candice.VanReenen@labour.gov.za)

Fezeka.Ngalo@LABOUR.gov.za (Fezeka.Ngalo@LABOUR.gov.za)

lubabalo.mbekeni@dalrrd.gov.za (lubabalo.mbekeni@dalrrd.gov.za)

Maroeda.johnson@dalrrd.gov.za (Maroeda.johnson@dalrrd.gov.za)

Kholeka.Ngonyama@dalrrd.gov.za (Kholeka.Ngonyama@dalrrd.gov.za)

Laelee.ScharnickVlok@dalrrd.gov.za (Laelee.ScharnickVlok@dalrrd.gov.za)

RJanseVanRensburg@dalrrd.gov.za (RJanseVanRensburg@dalrrd.gov.za)

Nicole Abrahams (WR) (AbrahamsN@nra.co.za)

Subject: DBAR Notice WC 30/5/1/3/2/10361MP Stakeholders

 $\searrow$ 

DBAR Notice WC 30/5/1/3/2/1036...

**16.** 

# PROOF OF CORRESPONDENCE WITH THE DEPARTMENT OF LABOUR WESTERN CAPE OFFICE ON THE 16TH OF MAY 2025

From: Greenmined Comments

Sent: Friday, 16 May 2025 08:37

**To:** mm@skdm.co.za; manager@skdm.co.za; derickw@beaufortwestmun.co.za;

valenciag@beaufortwestmun.co.za; bwmmayor@beaufortwestmun.co.za;

siasreynolds@yahoo.com; waseefa.dhansay@westerncape.gov.za; ceoheritage@westerncape.gov.za; aduffell-canham@capenature.co.za;

iadams@capenature.co.za; dgeldenhuys@capenature.co.za; ecloete@capenature.co.za; estuaries@capenature.co.za;

landusegeorge@capenature.co.za; cfordham@capenature.co.za; msimons@capenature.co.za; cor.vanderwalt@westerncape.gov.za;

info@elsenburg.com; gizellevw@elsenburg.com; MashuduMa@Dalrrd.gov.za; phyllisp@elsenburg.com; FAlbertus@dffe.gov.za; Nbpillay@dffe.gov.za; Uvbloem@dffe.gov.za; jedutoit@environment.gov.za; bcadmin@dffe.gov.za; slekota@dffe.gov.za; TMbambo@dffe.gov.za; pkershaw@dffe.gov.za; RossS2

@dws.gov.za; Ngxebas@dws.gov.za; MpumelaN@dws.gov.za; DweniN@dws.gov.za;

ecohead@westerncape.gov.za; Adri.LaMeyer@westerncape.gov.za;

ayesha. hamdulay@westerncape.gov.za; Andre.oosthuizen@westerncape.gov.za;

Danie.Swanepoel@westerncape.gov.za;

DEADPEIAAdmin.George@westerncape.gov.za;

Robert.Macdonald@westerncape.gov.za; carol.benadie@westerncape.gov.za; Jacqui.Gooch@westerncape.gov.za; vanessa.stoffels@westerncape.gov.za; carinne.muller@westerncape.gov.za; HOD.Infrastructure@westerncape.gov.za; Wilmari.Immelman@westerncape.gov.za; Xander.Smuts@westerncape.gov.za;

Evan.Burger@westerncape.gov.za; devlin.fortuin@westerncape.gov.za; Candice.VanReenen@labour.gov.za; Fezeka.Ngalo@LABOUR.gov.za; lubabalo.mbekeni@dalrrd.gov.za; Maroeda.johnson@dalrrd.gov.za; Kholeka.Ngonyama@dalrrd.gov.za; Laelee.ScharnickVlok@dalrrd.gov.za;

RJanseVanRensburg@dalrrd.gov.za; Nicole Abrahams (WR)

**Subject:** DBAR Notice WC 30/5/1/3/2/10361MP Stakeholders

**Attachments:** DBAR Notice - CZ Sand Mine.pdf

RE: NOTICE OF THE DRAFT BASIC ASSESSMENT REPORT AND ENVIRONMENTAL MANAGEMENT PROGRAMME FOR A MINING PERMIT APPLICATION IN TERMS OF THE MINERALS AND PETROLEUM RESOURCES DEVELOPMENT ACT, 2002 (ACT NO 28 OF 2002) (MPRDA), THE NATIONAL ENVIRONMENTAL MANAGEMENT ACT, 1998 (ACT 107 OF 1998) (NEMA), AND THE ENVIRONMENTAL IMPACT ASSESSMENT REGULATIONS, 2014 (AS AMENDED) (EIA REGULATIONS) SUBMITTED BY CZ SAND MINE (PTY) LTD. REFERENCE NUMBER: WC30/5/1/3/2/10361MP

The Draft Basic Assessment Report (DBAR) with Environmental Management Programme (EMPR), for the proposed mining of sand on a portion of the remaining portion of the Farm Rhenosterkop no 155, Registration Division of Beaufort West, the Western Cape Province, is now available for your perusal. A copy of the document can be obtained from Greenmined Environmental (Pty) Ltd upon request or downloaded from the company website at <a href="https://www.greenmined.com/mining-permits/">https://www.greenmined.com/mining-permits/</a>.

Should you be interested your comments are kindly requested on the DBAR & EMPR. A thirty-day commenting period, ending on **17 June 2025**, will be allowed for comments. Your comments must be in writing and can be submitted via e-mail and/or post.

Please do not hesitate to contact us in the event of any uncertainties and please ensure that your contact details are included with your comments.

If we do not receive any comments from you before the end of the commenting period, it will be accepted that you do not have any additional objections/comments about the project. We trust that you find it in order and kindly await your comments on this report.

Kindly contact Murchellin Saal at (076) 792 6327 or Tel (021) 851 2673, (Fax) (086) 546 0579, (email) murchellin.s@greenmined.co.za should you require any additional information.

Kind Regards/Vriendelike Groete Anel Olivier Project Administrator



Tel: 021 851 2673
Cell: 067 417 2654
Fax: 086 546 0579
www.greenmined.com

106 Baker Square, Paardevlei
De Beers Avenue
Somerset West
7130

Suite 62, Private Bag x15
Somerset West, 7129

"the goal isn't to live forever, it is to protect a planet that will"

**From:** Microsoft Outlook

<MicrosoftExchange329e71ec88ae4615bbc36ab6ce41109e@rbx.raubex.com>
To:
mm@skdm.co.za; manager@skdm.co.za; derickw@beaufortwestmun.co.za;

valenciag@beaufortwestmun.co.za; bwmmayor@beaufortwestmun.co.za;

siasreynolds@yahoo.com; waseefa.dhansay@westerncape.gov.za; ceoheritage@westerncape.gov.za; aduffell-canham@capenature.co.za;

iadams@capenature.co.za; dgeldenhuys@capenature.co.za; ecloete@capenature.co.za; estuaries@capenature.co.za;

landusegeorge@capenature.co.za; cfordham@capenature.co.za; msimons@capenature.co.za; cor.vanderwalt@westerncape.gov.za;

info@elsenburg.com; gizellevw@elsenburg.com; MashuduMa@Dalrrd.gov.za; phyllisp@elsenburg.com; FAlbertus@dffe.gov.za; Nbpillay@dffe.gov.za; Uvbloem@dffe.gov.za; jedutoit@environment.gov.za; bcadmin@dffe.gov.za; slekota@dffe.gov.za; TMbambo@dffe.gov.za; pkershaw@dffe.gov.za; RossS2

@dws.gov.za; Ngxebas@dws.gov.za; MpumelaN@dws.gov.za; DweniN@dws.gov.za;

ecohead@westerncape.gov.za; Adri.LaMeyer@westerncape.gov.za;

ayesha. hamdulay@westerncape.gov.za; Andre.oosthuizen@westerncape.gov.za;

Danie.Swanepoel@westerncape.gov.za;

DEADPEIAAdmin.George@westerncape.gov.za;

Robert.Macdonald@westerncape.gov.za; carol.benadie@westerncape.gov.za; Jacqui.Gooch@westerncape.gov.za; vanessa.stoffels@westerncape.gov.za; carinne.muller@westerncape.gov.za; HOD.Infrastructure@westerncape.gov.za; Wilmari.Immelman@westerncape.gov.za; Xander.Smuts@westerncape.gov.za;

Evan.Burger@westerncape.gov.za; devlin.fortuin@westerncape.gov.za; Candice.VanReenen@labour.gov.za; Fezeka.Ngalo@LABOUR.gov.za; lubabalo.mbekeni@dalrrd.gov.za; Maroeda.johnson@dalrrd.gov.za; Kholeka.Ngonyama@dalrrd.gov.za; Laelee.ScharnickVlok@dalrrd.gov.za;

RJanseVanRensburg@dalrrd.gov.za; Nicole Abrahams (WR)

**Sent:** Friday, 16 May 2025 08:37

**Subject:** Relayed: DBAR Notice WC 30/5/1/3/2/10361MP Stakeholders

# Delivery to these recipients or groups is complete, but no delivery notification was sent by the destination server:

mm@skdm.co.za (mm@skdm.co.za)

manager@skdm.co.za (manager@skdm.co.za)

derickw@beaufortwestmun.co.za (derickw@beaufortwestmun.co.za)

valenciag@beaufortwestmun.co.za (valenciag@beaufortwestmun.co.za)

<u>bwmmayor@beaufortwestmun.co.za</u> (<u>bwmmayor@beaufortwestmun.co.za</u>)

siasreynolds@yahoo.com (siasreynolds@yahoo.com)

waseefa.dhansay@westerncape.gov.za (waseefa.dhansay@westerncape.gov.za)

ceoheritage@westerncape.gov.za (ceoheritage@westerncape.gov.za)

aduffell-canham@capenature.co.za (aduffell-canham@capenature.co.za)

iadams@capenature.co.za (iadams@capenature.co.za)

dgeldenhuys@capenature.co.za (dgeldenhuys@capenature.co.za) ecloete@capenature.co.za (ecloete@capenature.co.za) estuaries@capenature.co.za (estuaries@capenature.co.za) landusegeorge@capenature.co.za (landusegeorge@capenature.co.za) cfordham@capenature.co.za (cfordham@capenature.co.za) msimons@capenature.co.za (msimons@capenature.co.za) cor.vanderwalt@westerncape.gov.za (cor.vanderwalt@westerncape.gov.za) info@elsenburg.com (info@elsenburg.com) gizellevw@elsenburg.com (gizellevw@elsenburg.com) MashuduMa@Dalrrd.gov.za (MashuduMa@Dalrrd.gov.za) phyllisp@elsenburg.com (phyllisp@elsenburg.com) FAlbertus@dffe.gov.za (FAlbertus@dffe.gov.za) Nbpillay@dffe.gov.za (Nbpillay@dffe.gov.za) Uvbloem@dffe.gov.za (Uvbloem@dffe.gov.za) jedutoit@environment.gov.za (jedutoit@environment.gov.za) bcadmin@dffe.gov.za (bcadmin@dffe.gov.za) slekota@dffe.gov.za (slekota@dffe.gov.za) TMbambo@dffe.gov.za (TMbambo@dffe.gov.za) pkershaw@dffe.gov.za (pkershaw@dffe.gov.za) RossS2@dws.gov.za (RossS2@dws.gov.za) Ngxebas@dws.gov.za (Ngxebas@dws.gov.za) MpumelaN@dws.gov.za (MpumelaN@dws.gov.za) DweniN@dws.gov.za (DweniN@dws.gov.za) ecohead@westerncape.gov.za (ecohead@westerncape.gov.za) Adri.LaMeyer@westerncape.gov.za (Adri.LaMeyer@westerncape.gov.za) ayesha.hamdulay@westerncape.gov.za (ayesha.hamdulay@westerncape.gov.za) Andre.oosthuizen@westerncape.gov.za (Andre.oosthuizen@westerncape.gov.za) <u>Danie.Swanepoel@westerncape.gov.za</u> (<u>Danie.Swanepoel@westerncape.gov.za</u>) DEADPEIAAdmin.George@westerncape.gov.za) Robert.Macdonald@westerncape.gov.za (Robert.Macdonald@westerncape.gov.za)

carol.benadie@westerncape.gov.za (carol.benadie@westerncape.gov.za)

<u>Jacqui.Gooch@westerncape.gov.za</u> (<u>Jacqui.Gooch@westerncape.gov.za</u>)

vanessa.stoffels@westerncape.gov.za (vanessa.stoffels@westerncape.gov.za)

carinne.muller@westerncape.gov.za (carinne.muller@westerncape.gov.za)

HOD.Infrastructure@westerncape.gov.za (HOD.Infrastructure@westerncape.gov.za)

Wilmari.Immelman@westerncape.gov.za (Wilmari.Immelman@westerncape.gov.za)

Xander.Smuts@westerncape.gov.za (Xander.Smuts@westerncape.gov.za)

<u>Evan.Burger@westerncape.gov.za</u> (<u>Evan.Burger@westerncape.gov.za</u>)

devlin.fortuin@westerncape.gov.za (devlin.fortuin@westerncape.gov.za)

Candice.VanReenen@labour.gov.za (Candice.VanReenen@labour.gov.za)

Fezeka.Ngalo@LABOUR.gov.za (Fezeka.Ngalo@LABOUR.gov.za)

lubabalo.mbekeni@dalrrd.gov.za (lubabalo.mbekeni@dalrrd.gov.za)

Maroeda.johnson@dalrrd.gov.za (Maroeda.johnson@dalrrd.gov.za)

Kholeka.Ngonyama@dalrrd.gov.za (Kholeka.Ngonyama@dalrrd.gov.za)

Laelee.ScharnickVlok@dalrrd.gov.za (Laelee.ScharnickVlok@dalrrd.gov.za)

RJanseVanRensburg@dalrrd.gov.za (RJanseVanRensburg@dalrrd.gov.za)

Nicole Abrahams (WR) (AbrahamsN@nra.co.za)

Subject: DBAR Notice WC 30/5/1/3/2/10361MP Stakeholders

 $\searrow$ 

DBAR Notice WC 30/5/1/3/2/1036...

# PROOF OF CORRESPONDENCE WITH THE DEPARTMENT OF RURAL DEVELOPMENT AND LAND REFORM ON THE 16TH OF MAY 2025

From: Greenmined Comments

Sent: Friday, 16 May 2025 08:37

**To:** mm@skdm.co.za; manager@skdm.co.za; derickw@beaufortwestmun.co.za;

valenciag@beaufortwestmun.co.za; bwmmayor@beaufortwestmun.co.za;

siasreynolds@yahoo.com; waseefa.dhansay@westerncape.gov.za; ceoheritage@westerncape.gov.za; aduffell-canham@capenature.co.za;

iadams@capenature.co.za; dgeldenhuys@capenature.co.za; ecloete@capenature.co.za; estuaries@capenature.co.za;

landusegeorge@capenature.co.za; cfordham@capenature.co.za; msimons@capenature.co.za; cor.vanderwalt@westerncape.gov.za;

info@elsenburg.com; gizellevw@elsenburg.com; MashuduMa@Dalrrd.gov.za; phyllisp@elsenburg.com; FAlbertus@dffe.gov.za; Nbpillay@dffe.gov.za; Uvbloem@dffe.gov.za; jedutoit@environment.gov.za; bcadmin@dffe.gov.za; slekota@dffe.gov.za; TMbambo@dffe.gov.za; pkershaw@dffe.gov.za; RossS2

@dws.gov.za; Ngxebas@dws.gov.za; MpumelaN@dws.gov.za; DweniN@dws.gov.za;

ecohead@westerncape.gov.za; Adri.LaMeyer@westerncape.gov.za;

ayesha. hamdulay@westerncape.gov.za; Andre.oosthuizen@westerncape.gov.za;

Danie.Swanepoel@westerncape.gov.za;

DEADPEIAAdmin.George@westerncape.gov.za;

Robert.Macdonald@westerncape.gov.za; carol.benadie@westerncape.gov.za; Jacqui.Gooch@westerncape.gov.za; vanessa.stoffels@westerncape.gov.za; carinne.muller@westerncape.gov.za; HOD.Infrastructure@westerncape.gov.za; Wilmari.Immelman@westerncape.gov.za; Xander.Smuts@westerncape.gov.za;

Evan.Burger@westerncape.gov.za; devlin.fortuin@westerncape.gov.za; Candice.VanReenen@labour.gov.za; Fezeka.Ngalo@LABOUR.gov.za; lubabalo.mbekeni@dalrrd.gov.za; Maroeda.johnson@dalrrd.gov.za; Kholeka.Ngonyama@dalrrd.gov.za; Laelee.ScharnickVlok@dalrrd.gov.za;

RJanseVanRensburg@dalrrd.gov.za; Nicole Abrahams (WR)

**Subject:** DBAR Notice WC 30/5/1/3/2/10361MP Stakeholders

**Attachments:** DBAR Notice - CZ Sand Mine.pdf

RE: NOTICE OF THE DRAFT BASIC ASSESSMENT REPORT AND ENVIRONMENTAL MANAGEMENT PROGRAMME FOR A MINING PERMIT APPLICATION IN TERMS OF THE MINERALS AND PETROLEUM RESOURCES DEVELOPMENT ACT, 2002 (ACT NO 28 OF 2002) (MPRDA), THE NATIONAL ENVIRONMENTAL MANAGEMENT ACT, 1998 (ACT 107 OF 1998) (NEMA), AND THE ENVIRONMENTAL IMPACT ASSESSMENT REGULATIONS, 2014 (AS AMENDED) (EIA REGULATIONS) SUBMITTED BY CZ SAND MINE (PTY) LTD. REFERENCE NUMBER: WC30/5/1/3/2/10361MP

The Draft Basic Assessment Report (DBAR) with Environmental Management Programme (EMPR), for the proposed mining of sand on a portion of the remaining portion of the Farm Rhenosterkop no 155, Registration Division of Beaufort West, the Western Cape Province, is now available for your perusal. A copy of the document can be obtained from Greenmined Environmental (Pty) Ltd upon request or downloaded from the company website at <a href="https://www.greenmined.com/mining-permits/">https://www.greenmined.com/mining-permits/</a>.

Should you be interested your comments are kindly requested on the DBAR & EMPR. A thirty-day commenting period, ending on **17 June 2025**, will be allowed for comments. Your comments must be in writing and can be submitted via e-mail and/or post.

Please do not hesitate to contact us in the event of any uncertainties and please ensure that your contact details are included with your comments.

If we do not receive any comments from you before the end of the commenting period, it will be accepted that you do not have any additional objections/comments about the project. We trust that you find it in order and kindly await your comments on this report.

Kindly contact Murchellin Saal at (076) 792 6327 or Tel (021) 851 2673, (Fax) (086) 546 0579, (email) murchellin.s@greenmined.co.za should you require any additional information.

Kind Regards/Vriendelike Groete Anel Olivier Project Administrator



Tel: 021 851 2673
Cell: 067 417 2654
Fax: 086 546 0579
www.greenmined.com

106 Baker Square, Paardevlei
De Beers Avenue
Somerset West
7130

Suite 62, Private Bag x15
Somerset West, 7129

"the goal isn't to live forever, it is to protect a planet that will"

From: Rikus Janse Van Rensburg < Rikus.JanseVanRensburg@dalrrd.gov.za>

**Sent:** Friday, 16 May 2025 08:46 **To:** Greenmined Comments

**Subject:** Read: DBAR Notice WC 30/5/1/3/2/10361MP Stakeholders **Attachments:** Read: DBAR Notice WC 30/5/1/3/2/10361MP Stakeholders

#### Disclaimer

The information contained in this e-mail may be confidential, legally privileged and protected by law. Access by the intended recipient only is authorised. If you are not the intended recipient, kindly notify the sender immediately. Unauthorised use, copying or dissemination hereof is strictly prohibited. Save for bona fide departmental purposes, the Department of Agriculture, Land Reform and Rural Development does not accept responsibility for the contents or opinions expressed in this e-mail, nor does it warrant this communication to be free from errors, contamination, interference or interception.

From: Kholeka Ngonyama < Kholeka.Ngonyama@dalrrd.gov.za>

**Sent:** Friday, 16 May 2025 09:16 **To:** Greenmined Comments

**Subject:** Read: DBAR Notice WC 30/5/1/3/2/10361MP Stakeholders **Attachments:** Read: DBAR Notice WC 30/5/1/3/2/10361MP Stakeholders

#### Disclaimer

The information contained in this e-mail may be confidential, legally privileged and protected by law. Access by the intended recipient only is authorised. If you are not the intended recipient, kindly notify the sender immediately. Unauthorised use, copying or dissemination hereof is strictly prohibited. Save for bona fide departmental purposes, the Department of Agriculture, Land Reform and Rural Development does not accept responsibility for the contents or opinions expressed in this e-mail, nor does it warrant this communication to be free from errors, contamination, interference or interception.

From: Microsoft Outlook

<MicrosoftExchange329e71ec88ae4615bbc36ab6ce41109e@rbx.raubex.com>
To:
mm@skdm.co.za; manager@skdm.co.za; derickw@beaufortwestmun.co.za;

valenciag@beaufortwestmun.co.za; bwmmayor@beaufortwestmun.co.za;

siasreynolds@yahoo.com; waseefa.dhansay@westerncape.gov.za; ceoheritage@westerncape.gov.za; aduffell-canham@capenature.co.za;

iadams@capenature.co.za; dgeldenhuys@capenature.co.za; ecloete@capenature.co.za; estuaries@capenature.co.za;

landusegeorge@capenature.co.za; cfordham@capenature.co.za; msimons@capenature.co.za; cor.vanderwalt@westerncape.gov.za;

info@elsenburg.com; gizellevw@elsenburg.com; MashuduMa@Dalrrd.gov.za; phyllisp@elsenburg.com; FAlbertus@dffe.gov.za; Nbpillay@dffe.gov.za; Uvbloem@dffe.gov.za; jedutoit@environment.gov.za; bcadmin@dffe.gov.za; slekota@dffe.gov.za; TMbambo@dffe.gov.za; pkershaw@dffe.gov.za; RossS2

@dws.gov.za; Ngxebas@dws.gov.za; MpumelaN@dws.gov.za; DweniN@dws.gov.za;

ecohead@westerncape.gov.za; Adri.LaMeyer@westerncape.gov.za;

ayesha. hamdulay@westerncape.gov.za; Andre.oosthuizen@westerncape.gov.za;

Danie.Swanepoel@westerncape.gov.za;

DEADPEIAAdmin.George@westerncape.gov.za;

Robert.Macdonald@westerncape.gov.za; carol.benadie@westerncape.gov.za; Jacqui.Gooch@westerncape.gov.za; vanessa.stoffels@westerncape.gov.za; carinne.muller@westerncape.gov.za; HOD.Infrastructure@westerncape.gov.za; Wilmari.Immelman@westerncape.gov.za; Xander.Smuts@westerncape.gov.za;

Evan.Burger@westerncape.gov.za; devlin.fortuin@westerncape.gov.za; Candice.VanReenen@labour.gov.za; Fezeka.Ngalo@LABOUR.gov.za; lubabalo.mbekeni@dalrrd.gov.za; Maroeda.johnson@dalrrd.gov.za; Kholeka.Ngonyama@dalrrd.gov.za; Laelee.ScharnickVlok@dalrrd.gov.za;

RJanseVanRensburg@dalrrd.gov.za; Nicole Abrahams (WR)

**Sent:** Friday, 16 May 2025 08:37

**Subject:** Relayed: DBAR Notice WC 30/5/1/3/2/10361MP Stakeholders

# Delivery to these recipients or groups is complete, but no delivery notification was sent by the destination server:

mm@skdm.co.za (mm@skdm.co.za)

manager@skdm.co.za (manager@skdm.co.za)

derickw@beaufortwestmun.co.za (derickw@beaufortwestmun.co.za)

valenciag@beaufortwestmun.co.za (valenciag@beaufortwestmun.co.za)

<u>bwmmayor@beaufortwestmun.co.za</u> (<u>bwmmayor@beaufortwestmun.co.za</u>)

siasreynolds@yahoo.com (siasreynolds@yahoo.com)

waseefa.dhansay@westerncape.gov.za (waseefa.dhansay@westerncape.gov.za)

ceoheritage@westerncape.gov.za (ceoheritage@westerncape.gov.za)

aduffell-canham@capenature.co.za (aduffell-canham@capenature.co.za)

iadams@capenature.co.za (iadams@capenature.co.za)

dgeldenhuys@capenature.co.za (dgeldenhuys@capenature.co.za) ecloete@capenature.co.za (ecloete@capenature.co.za) estuaries@capenature.co.za (estuaries@capenature.co.za) landusegeorge@capenature.co.za (landusegeorge@capenature.co.za) cfordham@capenature.co.za (cfordham@capenature.co.za) msimons@capenature.co.za (msimons@capenature.co.za) cor.vanderwalt@westerncape.gov.za (cor.vanderwalt@westerncape.gov.za) info@elsenburg.com (info@elsenburg.com) gizellevw@elsenburg.com (gizellevw@elsenburg.com) MashuduMa@Dalrrd.gov.za (MashuduMa@Dalrrd.gov.za) phyllisp@elsenburg.com (phyllisp@elsenburg.com) FAlbertus@dffe.gov.za (FAlbertus@dffe.gov.za) Nbpillay@dffe.gov.za (Nbpillay@dffe.gov.za) Uvbloem@dffe.gov.za (Uvbloem@dffe.gov.za) jedutoit@environment.gov.za (jedutoit@environment.gov.za) bcadmin@dffe.gov.za (bcadmin@dffe.gov.za) slekota@dffe.gov.za (slekota@dffe.gov.za) TMbambo@dffe.gov.za (TMbambo@dffe.gov.za) pkershaw@dffe.gov.za (pkershaw@dffe.gov.za) RossS2@dws.gov.za (RossS2@dws.gov.za) Ngxebas@dws.gov.za (Ngxebas@dws.gov.za) MpumelaN@dws.gov.za (MpumelaN@dws.gov.za) DweniN@dws.gov.za (DweniN@dws.gov.za) ecohead@westerncape.gov.za (ecohead@westerncape.gov.za) Adri.LaMeyer@westerncape.gov.za (Adri.LaMeyer@westerncape.gov.za) ayesha.hamdulay@westerncape.gov.za (ayesha.hamdulay@westerncape.gov.za) Andre.oosthuizen@westerncape.gov.za (Andre.oosthuizen@westerncape.gov.za) <u>Danie.Swanepoel@westerncape.gov.za</u> (<u>Danie.Swanepoel@westerncape.gov.za</u>) DEADPEIAAdmin.George@westerncape.gov.za) Robert.Macdonald@westerncape.gov.za (Robert.Macdonald@westerncape.gov.za)

carol.benadie@westerncape.gov.za (carol.benadie@westerncape.gov.za)

<u>Jacqui.Gooch@westerncape.gov.za</u> (<u>Jacqui.Gooch@westerncape.gov.za</u>)

vanessa.stoffels@westerncape.gov.za (vanessa.stoffels@westerncape.gov.za)

carinne.muller@westerncape.gov.za (carinne.muller@westerncape.gov.za)

HOD.Infrastructure@westerncape.gov.za (HOD.Infrastructure@westerncape.gov.za)

Wilmari.Immelman@westerncape.gov.za (Wilmari.Immelman@westerncape.gov.za)

Xander.Smuts@westerncape.gov.za (Xander.Smuts@westerncape.gov.za)

<u>Evan.Burger@westerncape.gov.za</u> (<u>Evan.Burger@westerncape.gov.za</u>)

devlin.fortuin@westerncape.gov.za (devlin.fortuin@westerncape.gov.za)

Candice.VanReenen@labour.gov.za (Candice.VanReenen@labour.gov.za)

Fezeka.Ngalo@LABOUR.gov.za (Fezeka.Ngalo@LABOUR.gov.za)

lubabalo.mbekeni@dalrrd.gov.za (lubabalo.mbekeni@dalrrd.gov.za)

Maroeda.johnson@dalrrd.gov.za (Maroeda.johnson@dalrrd.gov.za)

Kholeka.Ngonyama@dalrrd.gov.za (Kholeka.Ngonyama@dalrrd.gov.za)

Laelee.ScharnickVlok@dalrrd.gov.za (Laelee.ScharnickVlok@dalrrd.gov.za)

RJanseVanRensburg@dalrrd.gov.za (RJanseVanRensburg@dalrrd.gov.za)

Nicole Abrahams (WR) (AbrahamsN@nra.co.za)

Subject: DBAR Notice WC 30/5/1/3/2/10361MP Stakeholders

 $\searrow$ 

DBAR Notice WC 30/5/1/3/2/1036...

From: Greenmined Comments

Sent: Friday, 16 May 2025 08:37

**To:** mm@skdm.co.za; manager@skdm.co.za; derickw@beaufortwestmun.co.za;

valenciag@beaufortwestmun.co.za; bwmmayor@beaufortwestmun.co.za;

siasreynolds@yahoo.com; waseefa.dhansay@westerncape.gov.za; ceoheritage@westerncape.gov.za; aduffell-canham@capenature.co.za;

iadams@capenature.co.za; dgeldenhuys@capenature.co.za; ecloete@capenature.co.za; estuaries@capenature.co.za;

landusegeorge@capenature.co.za; cfordham@capenature.co.za; msimons@capenature.co.za; cor.vanderwalt@westerncape.gov.za;

info@elsenburg.com; gizellevw@elsenburg.com; MashuduMa@Dalrrd.gov.za; phyllisp@elsenburg.com; FAlbertus@dffe.gov.za; Nbpillay@dffe.gov.za; Uvbloem@dffe.gov.za; jedutoit@environment.gov.za; bcadmin@dffe.gov.za; slekota@dffe.gov.za; TMbambo@dffe.gov.za; pkershaw@dffe.gov.za; RossS2

@dws.gov.za; Ngxebas@dws.gov.za; MpumelaN@dws.gov.za; DweniN@dws.gov.za;

ecohead@westerncape.gov.za; Adri.LaMeyer@westerncape.gov.za;

ayesha. hamdulay@westerncape.gov.za; Andre.oosthuizen@westerncape.gov.za;

Danie.Swanepoel@westerncape.gov.za;

DEADPEIAAdmin.George@westerncape.gov.za;

Robert.Macdonald@westerncape.gov.za; carol.benadie@westerncape.gov.za; Jacqui.Gooch@westerncape.gov.za; vanessa.stoffels@westerncape.gov.za; carinne.muller@westerncape.gov.za; HOD.Infrastructure@westerncape.gov.za; Wilmari.Immelman@westerncape.gov.za; Xander.Smuts@westerncape.gov.za;

Evan.Burger@westerncape.gov.za; devlin.fortuin@westerncape.gov.za; Candice.VanReenen@labour.gov.za; Fezeka.Ngalo@LABOUR.gov.za; lubabalo.mbekeni@dalrrd.gov.za; Maroeda.johnson@dalrrd.gov.za; Kholeka.Ngonyama@dalrrd.gov.za; Laelee.ScharnickVlok@dalrrd.gov.za;

RJanseVanRensburg@dalrrd.gov.za; Nicole Abrahams (WR)

**Subject:** DBAR Notice WC 30/5/1/3/2/10361MP Stakeholders

**Attachments:** DBAR Notice - CZ Sand Mine.pdf

RE: NOTICE OF THE DRAFT BASIC ASSESSMENT REPORT AND ENVIRONMENTAL MANAGEMENT PROGRAMME FOR A MINING PERMIT APPLICATION IN TERMS OF THE MINERALS AND PETROLEUM RESOURCES DEVELOPMENT ACT, 2002 (ACT NO 28 OF 2002) (MPRDA), THE NATIONAL ENVIRONMENTAL MANAGEMENT ACT, 1998 (ACT 107 OF 1998) (NEMA), AND THE ENVIRONMENTAL IMPACT ASSESSMENT REGULATIONS, 2014 (AS AMENDED) (EIA REGULATIONS) SUBMITTED BY CZ SAND MINE (PTY) LTD. REFERENCE NUMBER: WC30/5/1/3/2/10361MP

The Draft Basic Assessment Report (DBAR) with Environmental Management Programme (EMPR), for the proposed mining of sand on a portion of the remaining portion of the Farm Rhenosterkop no 155, Registration Division of Beaufort West, the Western Cape Province, is now available for your perusal. A copy of the document can be obtained from Greenmined Environmental (Pty) Ltd upon request or downloaded from the company website at <a href="https://www.greenmined.com/mining-permits/">https://www.greenmined.com/mining-permits/</a>.

Should you be interested your comments are kindly requested on the DBAR & EMPR. A thirty-day commenting period, ending on **17 June 2025**, will be allowed for comments. Your comments must be in writing and can be submitted via e-mail and/or post.

Please do not hesitate to contact us in the event of any uncertainties and please ensure that your contact details are included with your comments.

If we do not receive any comments from you before the end of the commenting period, it will be accepted that you do not have any additional objections/comments about the project. We trust that you find it in order and kindly await your comments on this report.

Kindly contact Murchellin Saal at (076) 792 6327 or Tel (021) 851 2673, (Fax) (086) 546 0579, (email) murchellin.s@greenmined.co.za should you require any additional information.

Kind Regards/Vriendelike Groete Anel Olivier Project Administrator



Tel: 021 851 2673
Cell: 067 417 2654
Fax: 086 546 0579
www.greenmined.com

106 Baker Square, Paardevlei
De Beers Avenue
Somerset West
7130

Suite 62, Private Bag x15
Somerset West, 7129

"the goal isn't to live forever, it is to protect a planet that will"

From: Microsoft Outlook

<MicrosoftExchange329e71ec88ae4615bbc36ab6ce41109e@rbx.raubex.com>
To:
mm@skdm.co.za; manager@skdm.co.za; derickw@beaufortwestmun.co.za;

valenciag@beaufortwestmun.co.za; bwmmayor@beaufortwestmun.co.za;

siasreynolds@yahoo.com; waseefa.dhansay@westerncape.gov.za; ceoheritage@westerncape.gov.za; aduffell-canham@capenature.co.za;

iadams@capenature.co.za; dgeldenhuys@capenature.co.za; ecloete@capenature.co.za; estuaries@capenature.co.za;

landusegeorge@capenature.co.za; cfordham@capenature.co.za; msimons@capenature.co.za; cor.vanderwalt@westerncape.gov.za;

info@elsenburg.com; gizellevw@elsenburg.com; MashuduMa@Dalrrd.gov.za; phyllisp@elsenburg.com; FAlbertus@dffe.gov.za; Nbpillay@dffe.gov.za; Uvbloem@dffe.gov.za; jedutoit@environment.gov.za; bcadmin@dffe.gov.za; slekota@dffe.gov.za; TMbambo@dffe.gov.za; pkershaw@dffe.gov.za; RossS2

@dws.gov.za; Ngxebas@dws.gov.za; MpumelaN@dws.gov.za; DweniN@dws.gov.za;

ecohead@westerncape.gov.za; Adri.LaMeyer@westerncape.gov.za;

ayesha. hamdulay@westerncape.gov.za; Andre.oosthuizen@westerncape.gov.za;

Danie.Swanepoel@westerncape.gov.za;

DEADPEIAAdmin.George@westerncape.gov.za;

Robert.Macdonald@westerncape.gov.za; carol.benadie@westerncape.gov.za; Jacqui.Gooch@westerncape.gov.za; vanessa.stoffels@westerncape.gov.za; carinne.muller@westerncape.gov.za; HOD.Infrastructure@westerncape.gov.za; Wilmari.Immelman@westerncape.gov.za; Xander.Smuts@westerncape.gov.za;

Evan.Burger@westerncape.gov.za; devlin.fortuin@westerncape.gov.za; Candice.VanReenen@labour.gov.za; Fezeka.Ngalo@LABOUR.gov.za; lubabalo.mbekeni@dalrrd.gov.za; Maroeda.johnson@dalrrd.gov.za; Kholeka.Ngonyama@dalrrd.gov.za; Laelee.ScharnickVlok@dalrrd.gov.za;

RJanseVanRensburg@dalrrd.gov.za; Nicole Abrahams (WR)

**Sent:** Friday, 16 May 2025 08:37

**Subject:** Relayed: DBAR Notice WC 30/5/1/3/2/10361MP Stakeholders

# Delivery to these recipients or groups is complete, but no delivery notification was sent by the destination server:

mm@skdm.co.za (mm@skdm.co.za)

manager@skdm.co.za (manager@skdm.co.za)

derickw@beaufortwestmun.co.za (derickw@beaufortwestmun.co.za)

valenciag@beaufortwestmun.co.za (valenciag@beaufortwestmun.co.za)

<u>bwmmayor@beaufortwestmun.co.za</u> (<u>bwmmayor@beaufortwestmun.co.za</u>)

siasreynolds@yahoo.com (siasreynolds@yahoo.com)

waseefa.dhansay@westerncape.gov.za (waseefa.dhansay@westerncape.gov.za)

ceoheritage@westerncape.gov.za (ceoheritage@westerncape.gov.za)

aduffell-canham@capenature.co.za (aduffell-canham@capenature.co.za)

iadams@capenature.co.za (iadams@capenature.co.za)

dgeldenhuys@capenature.co.za (dgeldenhuys@capenature.co.za) ecloete@capenature.co.za (ecloete@capenature.co.za) estuaries@capenature.co.za (estuaries@capenature.co.za) landusegeorge@capenature.co.za (landusegeorge@capenature.co.za) cfordham@capenature.co.za (cfordham@capenature.co.za) msimons@capenature.co.za (msimons@capenature.co.za) cor.vanderwalt@westerncape.gov.za (cor.vanderwalt@westerncape.gov.za) info@elsenburg.com (info@elsenburg.com) gizellevw@elsenburg.com (gizellevw@elsenburg.com) MashuduMa@Dalrrd.gov.za (MashuduMa@Dalrrd.gov.za) phyllisp@elsenburg.com (phyllisp@elsenburg.com) FAlbertus@dffe.gov.za (FAlbertus@dffe.gov.za) Nbpillay@dffe.gov.za (Nbpillay@dffe.gov.za) Uvbloem@dffe.gov.za (Uvbloem@dffe.gov.za) jedutoit@environment.gov.za (jedutoit@environment.gov.za) bcadmin@dffe.gov.za (bcadmin@dffe.gov.za) slekota@dffe.gov.za (slekota@dffe.gov.za) TMbambo@dffe.gov.za (TMbambo@dffe.gov.za) pkershaw@dffe.gov.za (pkershaw@dffe.gov.za) RossS2@dws.gov.za (RossS2@dws.gov.za) Ngxebas@dws.gov.za (Ngxebas@dws.gov.za) MpumelaN@dws.gov.za (MpumelaN@dws.gov.za) DweniN@dws.gov.za (DweniN@dws.gov.za) ecohead@westerncape.gov.za (ecohead@westerncape.gov.za) Adri.LaMeyer@westerncape.gov.za (Adri.LaMeyer@westerncape.gov.za) ayesha.hamdulay@westerncape.gov.za (ayesha.hamdulay@westerncape.gov.za) Andre.oosthuizen@westerncape.gov.za (Andre.oosthuizen@westerncape.gov.za) <u>Danie.Swanepoel@westerncape.gov.za</u> (<u>Danie.Swanepoel@westerncape.gov.za</u>) DEADPEIAAdmin.George@westerncape.gov.za) Robert.Macdonald@westerncape.gov.za (Robert.Macdonald@westerncape.gov.za)

carol.benadie@westerncape.gov.za (carol.benadie@westerncape.gov.za)

<u>Jacqui.Gooch@westerncape.gov.za</u> (<u>Jacqui.Gooch@westerncape.gov.za</u>)

vanessa.stoffels@westerncape.gov.za (vanessa.stoffels@westerncape.gov.za)

carinne.muller@westerncape.gov.za (carinne.muller@westerncape.gov.za)

HOD.Infrastructure@westerncape.gov.za (HOD.Infrastructure@westerncape.gov.za)

Wilmari.Immelman@westerncape.gov.za (Wilmari.Immelman@westerncape.gov.za)

Xander.Smuts@westerncape.gov.za (Xander.Smuts@westerncape.gov.za)

<u>Evan.Burger@westerncape.gov.za</u> (<u>Evan.Burger@westerncape.gov.za</u>)

devlin.fortuin@westerncape.gov.za (devlin.fortuin@westerncape.gov.za)

Candice.VanReenen@labour.gov.za (Candice.VanReenen@labour.gov.za)

Fezeka.Ngalo@LABOUR.gov.za (Fezeka.Ngalo@LABOUR.gov.za)

lubabalo.mbekeni@dalrrd.gov.za (lubabalo.mbekeni@dalrrd.gov.za)

Maroeda.johnson@dalrrd.gov.za (Maroeda.johnson@dalrrd.gov.za)

Kholeka.Ngonyama@dalrrd.gov.za (Kholeka.Ngonyama@dalrrd.gov.za)

Laelee.ScharnickVlok@dalrrd.gov.za (Laelee.ScharnickVlok@dalrrd.gov.za)

RJanseVanRensburg@dalrrd.gov.za (RJanseVanRensburg@dalrrd.gov.za)

Nicole Abrahams (WR) (AbrahamsN@nra.co.za)

Subject: DBAR Notice WC 30/5/1/3/2/10361MP Stakeholders

 $\searrow$ 

DBAR Notice WC 30/5/1/3/2/1036...

# LANDOWNERS AND SURROUNDING LANDOWNERS

No	Name	Interest
19	Mr Adriaan Johan Nigrini – Landowner	Rhenosterkop 155 of the remaining extent portion 0 Rhenosterkop 155 Portion 9 Rhenosterkop 155 Portion 5 (RE) Rhenosterkop 155 Portion 6
20	Sabre Trust	Riet Fontein 122 Riet Fontein 122 Portion 1 Riet Fontein 122 Portion 11 Klipkopjes leegte 122 Portion 2 Elandsfontein 150 Portion 2
21	Me Jean de Jager	Riet Fontein 122 Portion 10
22	Mr Johan Lund	Elandsfontein 150 Portion 7 Farm 410 Portion 0
23	Transnet LTD	Rhenosterkop 155 Portion 7 Rhenosterkop 155 Portion 1 (RE) Rhenosterkop 155 Portion 20 (RE)
24	Mr Andre Gerard Lautre Murray	Speelmans Kuil 154 Remaining Extent Portion 0
25	Gideon Vivier Boerdery	Rhenosterkop 155 Portion 4 (RE) Rhenosterkop 155 Portion 9 (RE)

19.

# PROOF OF CORRESPONDENCE WITH LANDOWNER AND SURROUNDING LANDOWNER MR A.J. NIGRINI ON THE 16<sup>TH</sup> OF MAY 2025

From: Greenmined Comments

Sent: Friday, 16 May 2025 08:49

**To:** karooolivescz@gmail.com; jeandj@s-lodge.co.za; barbara@mulcahy.co.za;

jeandj@s-lodge.co.za; deslund1@gmail.com; Paulita.Whon@transnet.net;

Fabian.damons@transnet.net; Tshekelo.Finger@transnet.net;

andremurray@isat.co.za; ianmurray@isat.co.za; gideonvivier@gmail.com;

appieviviers@gmail.com; joanviviers@gmail.com

**Subject:** DBAR Notice WC 30/5/1/3/2/10361MP **Attachments:** DBAR Notice - CZ Sand Mine.pdf

Dear Sir/Madame,

RE: NOTICE OF THE DRAFT BASIC ASSESSMENT REPORT AND ENVIRONMENTAL MANAGEMENT PROGRAMME FOR A MINING PERMIT APPLICATION IN TERMS OF THE MINERALS AND PETROLEUM RESOURCES DEVELOPMENT ACT, 2002 (ACT NO 28 OF 2002) (MPRDA), THE NATIONAL ENVIRONMENTAL MANAGEMENT ACT, 1998 (ACT 107 OF 1998) (NEMA), AND THE ENVIRONMENTAL IMPACT ASSESSMENT REGULATIONS, 2014 (AS AMENDED) (EIA REGULATIONS) SUBMITTED BY CZ SAND MINE (PTY) LTD. REFERENCE NUMBER: WC30/5/1/3/2/10361MP

The Draft Basic Assessment Report (DBAR) with Environmental Management Programme (EMPR), for the proposed mining of sand on a portion of the remaining portion of the Farm Rhenosterkop no 155, Registration Division of Beaufort West, the Western Cape Province, is now available for your perusal. A copy of the document can be obtained from Greenmined Environmental (Pty) Ltd upon request or downloaded from the company website at <a href="https://www.greenmined.com/mining-permits/">https://www.greenmined.com/mining-permits/</a>.

Should you be interested your comments are kindly requested on the DBAR & EMPR. A thirty-day commenting period, ending on **17 June 2025**, will be allowed for comments. Your comments must be in writing and can be submitted via e-mail and/or post.

Please do not hesitate to contact us in the event of any uncertainties and please ensure that your contact details are included with your comments.

If we do not receive any comments from you before the end of the commenting period, it will be accepted that you do not have any additional objections/comments about the project. We trust that you find it in order and kindly await your comments on this report.

Kindly contact Murchellin Saal at (076) 792 6327 or Tel (021) 851 2673, (Fax) (086) 546 0579, (email) murchellin.s@greenmined.co.za should you require any additional information.

Kind Regards/Vriendelike Groete Anel Olivier

Project Administrator



Tel: 021 851 2673
Cell: 067 417 2654
Fax: 086 546 0579
www.greenmined.com

106 Baker Square, Paardevlei
De Beers Avenue
Somerset West
7130
Suite 62, Private Bag x15
Somerset West, 7129

"the goal isn't to live forever, it is to protect a planet that will"

From: Microsoft Outlook

<MicrosoftExchange329e71ec88ae4615bbc36ab6ce41109e@rbx.raubex.com>

**To:** karooolivescz@gmail.com; jeandj@s-lodge.co.za; barbara@mulcahy.co.za;

jeandj@s-lodge.co.za; Paulita.Whon@transnet.net; Fabian.damons@transnet.net; Tshekelo.Finger@transnet.net; andremurray@isat.co.za; ianmurray@isat.co.za; gideonvivier@gmail.com; appieviviers@gmail.com; joanviviers@gmail.com

**Sent:** Friday, 16 May 2025 08:50

**Subject:** Relayed: DBAR Notice WC 30/5/1/3/2/10361MP

# Delivery to these recipients or groups is complete, but no delivery notification was sent by the destination server:

karooolivescz@gmail.com (karooolivescz@gmail.com)

jeandj@s-lodge.co.za (jeandj@s-lodge.co.za)

barbara@mulcahy.co.za (barbara@mulcahy.co.za)

jeandj@s-lodge.co.za (deslund1@gmail.com)

Paulita.Whon@transnet.net (Paulita.Whon@transnet.net)

Fabian.damons@transnet.net (Fabian.damons@transnet.net)

<u>Tshekelo.Finger@transnet.net</u> (Tshekelo.Finger@transnet.net)

andremurray@isat.co.za (andremurray@isat.co.za)

ianmurray@isat.co.za (ianmurray@isat.co.za)

gideonvivier@gmail.com (gideonvivier@gmail.com)

appieviviers@gmail.com (appieviviers@gmail.com)

joanviviers@gmail.com (joanviviers@gmail.com)

Subject: DBAR Notice WC 30/5/1/3/2/10361MP

 $\checkmark$ 

DBAR Notice WC 30/5/1/3/2/1036...



20.

# PROOF OF CORRESPONDENCE WITH SURROUNDING LANDOWNER MRS J DE JAGER AND MRS B MULCAHY FROM SABRE TRUST ON THE 16<sup>TH</sup> OF MAY 2025

From: Greenmined Comments

Sent: Friday, 16 May 2025 08:49

**To:** karooolivescz@gmail.com; jeandj@s-lodge.co.za; barbara@mulcahy.co.za;

jeandj@s-lodge.co.za; deslund1@gmail.com; Paulita.Whon@transnet.net;

Fabian.damons@transnet.net; Tshekelo.Finger@transnet.net;

andremurray@isat.co.za; ianmurray@isat.co.za; gideonvivier@gmail.com;

appieviviers@gmail.com; joanviviers@gmail.com

**Subject:** DBAR Notice WC 30/5/1/3/2/10361MP **Attachments:** DBAR Notice - CZ Sand Mine.pdf

Dear Sir/Madame,

RE: NOTICE OF THE DRAFT BASIC ASSESSMENT REPORT AND ENVIRONMENTAL MANAGEMENT PROGRAMME FOR A MINING PERMIT APPLICATION IN TERMS OF THE MINERALS AND PETROLEUM RESOURCES DEVELOPMENT ACT, 2002 (ACT NO 28 OF 2002) (MPRDA), THE NATIONAL ENVIRONMENTAL MANAGEMENT ACT, 1998 (ACT 107 OF 1998) (NEMA), AND THE ENVIRONMENTAL IMPACT ASSESSMENT REGULATIONS, 2014 (AS AMENDED) (EIA REGULATIONS) SUBMITTED BY CZ SAND MINE (PTY) LTD. REFERENCE NUMBER: WC30/5/1/3/2/10361MP

The Draft Basic Assessment Report (DBAR) with Environmental Management Programme (EMPR), for the proposed mining of sand on a portion of the remaining portion of the Farm Rhenosterkop no 155, Registration Division of Beaufort West, the Western Cape Province, is now available for your perusal. A copy of the document can be obtained from Greenmined Environmental (Pty) Ltd upon request or downloaded from the company website at <a href="https://www.greenmined.com/mining-permits/">https://www.greenmined.com/mining-permits/</a>.

Should you be interested your comments are kindly requested on the DBAR & EMPR. A thirty-day commenting period, ending on **17 June 2025**, will be allowed for comments. Your comments must be in writing and can be submitted via e-mail and/or post.

Please do not hesitate to contact us in the event of any uncertainties and please ensure that your contact details are included with your comments.

If we do not receive any comments from you before the end of the commenting period, it will be accepted that you do not have any additional objections/comments about the project. We trust that you find it in order and kindly await your comments on this report.

Kindly contact Murchellin Saal at (076) 792 6327 or Tel (021) 851 2673, (Fax) (086) 546 0579, (email) murchellin.s@greenmined.co.za should you require any additional information.

Kind Regards/Vriendelike Groete Anel Olivier

Project Administrator



Tel: 021 851 2673
Cell: 067 417 2654
Fax: 086 546 0579
www.greenmined.com

106 Baker Square, Paardevlei
De Beers Avenue
Somerset West
7130
Suite 62, Private Bag x15
Somerset West, 7129

"the goal isn't to live forever, it is to protect a planet that will"

From: Microsoft Outlook

<MicrosoftExchange329e71ec88ae4615bbc36ab6ce41109e@rbx.raubex.com>

**To:** karooolivescz@gmail.com; jeandj@s-lodge.co.za; barbara@mulcahy.co.za;

jeandj@s-lodge.co.za; Paulita.Whon@transnet.net; Fabian.damons@transnet.net; Tshekelo.Finger@transnet.net; andremurray@isat.co.za; ianmurray@isat.co.za; gideonvivier@gmail.com; appieviviers@gmail.com; joanviviers@gmail.com

**Sent:** Friday, 16 May 2025 08:50

**Subject:** Relayed: DBAR Notice WC 30/5/1/3/2/10361MP

# Delivery to these recipients or groups is complete, but no delivery notification was sent by the destination server:

karooolivescz@gmail.com (karooolivescz@gmail.com)

jeandj@s-lodge.co.za (jeandj@s-lodge.co.za)

barbara@mulcahy.co.za (barbara@mulcahy.co.za)

jeandj@s-lodge.co.za (deslund1@gmail.com)

Paulita.Whon@transnet.net (Paulita.Whon@transnet.net)

Fabian.damons@transnet.net (Fabian.damons@transnet.net)

<u>Tshekelo.Finger@transnet.net</u> (Tshekelo.Finger@transnet.net)

andremurray@isat.co.za (andremurray@isat.co.za)

ianmurray@isat.co.za (ianmurray@isat.co.za)

gideonvivier@gmail.com (gideonvivier@gmail.com)

appieviviers@gmail.com (appieviviers@gmail.com)

joanviviers@gmail.com (joanviviers@gmail.com)

Subject: DBAR Notice WC 30/5/1/3/2/10361MP

 $\checkmark$ 

DBAR Notice WC 30/5/1/3/2/1036...



21.

# PROOF OF CORRESPONDENCE WITH SURROUNDING MRS J DE JAGER ON THE $16^{\text{TH}}$ OF MAY 2025

From: Greenmined Comments

Sent: Friday, 16 May 2025 08:49

**To:** karooolivescz@gmail.com; jeandj@s-lodge.co.za; barbara@mulcahy.co.za;

jeandj@s-lodge.co.za; deslund1@gmail.com; Paulita.Whon@transnet.net;

Fabian.damons@transnet.net; Tshekelo.Finger@transnet.net;

andremurray@isat.co.za; ianmurray@isat.co.za; gideonvivier@gmail.com;

appieviviers@gmail.com; joanviviers@gmail.com

**Subject:** DBAR Notice WC 30/5/1/3/2/10361MP **Attachments:** DBAR Notice - CZ Sand Mine.pdf

Dear Sir/Madame,

RE: NOTICE OF THE DRAFT BASIC ASSESSMENT REPORT AND ENVIRONMENTAL MANAGEMENT PROGRAMME FOR A MINING PERMIT APPLICATION IN TERMS OF THE MINERALS AND PETROLEUM RESOURCES DEVELOPMENT ACT, 2002 (ACT NO 28 OF 2002) (MPRDA), THE NATIONAL ENVIRONMENTAL MANAGEMENT ACT, 1998 (ACT 107 OF 1998) (NEMA), AND THE ENVIRONMENTAL IMPACT ASSESSMENT REGULATIONS, 2014 (AS AMENDED) (EIA REGULATIONS) SUBMITTED BY CZ SAND MINE (PTY) LTD. REFERENCE NUMBER: WC30/5/1/3/2/10361MP

The Draft Basic Assessment Report (DBAR) with Environmental Management Programme (EMPR), for the proposed mining of sand on a portion of the remaining portion of the Farm Rhenosterkop no 155, Registration Division of Beaufort West, the Western Cape Province, is now available for your perusal. A copy of the document can be obtained from Greenmined Environmental (Pty) Ltd upon request or downloaded from the company website at <a href="https://www.greenmined.com/mining-permits/">https://www.greenmined.com/mining-permits/</a>.

Should you be interested your comments are kindly requested on the DBAR & EMPR. A thirty-day commenting period, ending on **17 June 2025**, will be allowed for comments. Your comments must be in writing and can be submitted via e-mail and/or post.

Please do not hesitate to contact us in the event of any uncertainties and please ensure that your contact details are included with your comments.

If we do not receive any comments from you before the end of the commenting period, it will be accepted that you do not have any additional objections/comments about the project. We trust that you find it in order and kindly await your comments on this report.

Kindly contact Murchellin Saal at (076) 792 6327 or Tel (021) 851 2673, (Fax) (086) 546 0579, (email) murchellin.s@greenmined.co.za should you require any additional information.

Kind Regards/Vriendelike Groete Anel Olivier

Project Administrator



Tel: 021 851 2673
Cell: 067 417 2654
Fax: 086 546 0579
www.greenmined.com

106 Baker Square, Paardevlei
De Beers Avenue
Somerset West
7130
Suite 62, Private Bag x15
Somerset West, 7129

To:

From: Microsoft Outlook

<MicrosoftExchange329e71ec88ae4615bbc36ab6ce41109e@rbx.raubex.com>

karooolivescz@gmail.com; jeandj@s-lodge.co.za; barbara@mulcahy.co.za;

jeandj@s-lodge.co.za; Paulita.Whon@transnet.net; Fabian.damons@transnet.net; Tshekelo.Finger@transnet.net; andremurray@isat.co.za; ianmurray@isat.co.za; gideonvivier@gmail.com; appieviviers@gmail.com; joanviviers@gmail.com

**Sent:** Friday, 16 May 2025 08:50

**Subject:** Relayed: DBAR Notice WC 30/5/1/3/2/10361MP

### Delivery to these recipients or groups is complete, but no delivery notification was sent by the destination server:

karooolivescz@gmail.com (karooolivescz@gmail.com)

jeandj@s-lodge.co.za (jeandj@s-lodge.co.za)

barbara@mulcahy.co.za (barbara@mulcahy.co.za)

jeandj@s-lodge.co.za (deslund1@gmail.com)

Paulita.Whon@transnet.net (Paulita.Whon@transnet.net)

Fabian.damons@transnet.net (Fabian.damons@transnet.net)

<u>Tshekelo.Finger@transnet.net</u> (Tshekelo.Finger@transnet.net)

andremurray@isat.co.za (andremurray@isat.co.za)

ianmurray@isat.co.za (ianmurray@isat.co.za)

gideonvivier@gmail.com (gideonvivier@gmail.com)

appieviviers@gmail.com (appieviviers@gmail.com)

joanviviers@gmail.com (joanviviers@gmail.com)

Subject: DBAR Notice WC 30/5/1/3/2/10361MP

 $\checkmark$ 

DBAR Notice WC 30/5/1/3/2/1036...



**22**.

# PROOF OF CORRESPONDENCE WITH SURROUNDING LANDOWNER MR J LUND AND MRS D LUND ON THE $16^{\mathrm{TH}}$ OF MAY 2025

From: Greenmined Comments

Sent: Friday, 16 May 2025 08:49

**To:** karooolivescz@gmail.com; jeandj@s-lodge.co.za; barbara@mulcahy.co.za;

jeandj@s-lodge.co.za; deslund1@gmail.com; Paulita.Whon@transnet.net;

Fabian.damons@transnet.net; Tshekelo.Finger@transnet.net;

andremurray@isat.co.za; ianmurray@isat.co.za; gideonvivier@gmail.com;

appieviviers@gmail.com; joanviviers@gmail.com

**Subject:** DBAR Notice WC 30/5/1/3/2/10361MP **Attachments:** DBAR Notice - CZ Sand Mine.pdf

Dear Sir/Madame,

RE: NOTICE OF THE DRAFT BASIC ASSESSMENT REPORT AND ENVIRONMENTAL MANAGEMENT PROGRAMME FOR A MINING PERMIT APPLICATION IN TERMS OF THE MINERALS AND PETROLEUM RESOURCES DEVELOPMENT ACT, 2002 (ACT NO 28 OF 2002) (MPRDA), THE NATIONAL ENVIRONMENTAL MANAGEMENT ACT, 1998 (ACT 107 OF 1998) (NEMA), AND THE ENVIRONMENTAL IMPACT ASSESSMENT REGULATIONS, 2014 (AS AMENDED) (EIA REGULATIONS) SUBMITTED BY CZ SAND MINE (PTY) LTD. REFERENCE NUMBER: WC30/5/1/3/2/10361MP

The Draft Basic Assessment Report (DBAR) with Environmental Management Programme (EMPR), for the proposed mining of sand on a portion of the remaining portion of the Farm Rhenosterkop no 155, Registration Division of Beaufort West, the Western Cape Province, is now available for your perusal. A copy of the document can be obtained from Greenmined Environmental (Pty) Ltd upon request or downloaded from the company website at <a href="https://www.greenmined.com/mining-permits/">https://www.greenmined.com/mining-permits/</a>.

Should you be interested your comments are kindly requested on the DBAR & EMPR. A thirty-day commenting period, ending on **17 June 2025**, will be allowed for comments. Your comments must be in writing and can be submitted via e-mail and/or post.

Please do not hesitate to contact us in the event of any uncertainties and please ensure that your contact details are included with your comments.

If we do not receive any comments from you before the end of the commenting period, it will be accepted that you do not have any additional objections/comments about the project. We trust that you find it in order and kindly await your comments on this report.

Kindly contact Murchellin Saal at (076) 792 6327 or Tel (021) 851 2673, (Fax) (086) 546 0579, (email) murchellin.s@greenmined.co.za should you require any additional information.

Kind Regards/Vriendelike Groete Anel Olivier

Project Administrator



Tel: 021 851 2673
Cell: 067 417 2654
Fax: 086 546 0579
www.greenmined.com

106 Baker Square, Paardevlei
De Beers Avenue
Somerset West
7130
Suite 62, Private Bag x15
Somerset West, 7129

To:

From: Microsoft Outlook

<MicrosoftExchange329e71ec88ae4615bbc36ab6ce41109e@rbx.raubex.com>

karooolivescz@gmail.com; jeandj@s-lodge.co.za; barbara@mulcahy.co.za;

jeandj@s-lodge.co.za; Paulita.Whon@transnet.net; Fabian.damons@transnet.net; Tshekelo.Finger@transnet.net; andremurray@isat.co.za; ianmurray@isat.co.za; gideonvivier@gmail.com; appieviviers@gmail.com; joanviviers@gmail.com

**Sent:** Friday, 16 May 2025 08:50

**Subject:** Relayed: DBAR Notice WC 30/5/1/3/2/10361MP

### Delivery to these recipients or groups is complete, but no delivery notification was sent by the destination server:

karooolivescz@gmail.com (karooolivescz@gmail.com)

jeandj@s-lodge.co.za (jeandj@s-lodge.co.za)

barbara@mulcahy.co.za (barbara@mulcahy.co.za)

jeandj@s-lodge.co.za (deslund1@gmail.com)

Paulita.Whon@transnet.net (Paulita.Whon@transnet.net)

Fabian.damons@transnet.net (Fabian.damons@transnet.net)

<u>Tshekelo.Finger@transnet.net</u> (Tshekelo.Finger@transnet.net)

andremurray@isat.co.za (andremurray@isat.co.za)

ianmurray@isat.co.za (ianmurray@isat.co.za)

gideonvivier@gmail.com (gideonvivier@gmail.com)

appieviviers@gmail.com (appieviviers@gmail.com)

joanviviers@gmail.com (joanviviers@gmail.com)

Subject: DBAR Notice WC 30/5/1/3/2/10361MP

 $\checkmark$ 

DBAR Notice WC 30/5/1/3/2/1036...

**23**.

# PROOF OF CORRESPONDENCE WITH SURROUNDING LANDOWNER TRANSNET LTD ON THE $16^{\text{TH}}$ OF MAY 2025

From: Greenmined Comments

Sent: Friday, 16 May 2025 08:49

**To:** karooolivescz@gmail.com; jeandj@s-lodge.co.za; barbara@mulcahy.co.za;

jeandj@s-lodge.co.za; deslund1@gmail.com; Paulita.Whon@transnet.net;

Fabian.damons@transnet.net; Tshekelo.Finger@transnet.net;

andremurray@isat.co.za; ianmurray@isat.co.za; gideonvivier@gmail.com;

appieviviers@gmail.com; joanviviers@gmail.com

**Subject:** DBAR Notice WC 30/5/1/3/2/10361MP **Attachments:** DBAR Notice - CZ Sand Mine.pdf

Dear Sir/Madame,

RE: NOTICE OF THE DRAFT BASIC ASSESSMENT REPORT AND ENVIRONMENTAL MANAGEMENT PROGRAMME FOR A MINING PERMIT APPLICATION IN TERMS OF THE MINERALS AND PETROLEUM RESOURCES DEVELOPMENT ACT, 2002 (ACT NO 28 OF 2002) (MPRDA), THE NATIONAL ENVIRONMENTAL MANAGEMENT ACT, 1998 (ACT 107 OF 1998) (NEMA), AND THE ENVIRONMENTAL IMPACT ASSESSMENT REGULATIONS, 2014 (AS AMENDED) (EIA REGULATIONS) SUBMITTED BY CZ SAND MINE (PTY) LTD. REFERENCE NUMBER: WC30/5/1/3/2/10361MP

The Draft Basic Assessment Report (DBAR) with Environmental Management Programme (EMPR), for the proposed mining of sand on a portion of the remaining portion of the Farm Rhenosterkop no 155, Registration Division of Beaufort West, the Western Cape Province, is now available for your perusal. A copy of the document can be obtained from Greenmined Environmental (Pty) Ltd upon request or downloaded from the company website at <a href="https://www.greenmined.com/mining-permits/">https://www.greenmined.com/mining-permits/</a>.

Should you be interested your comments are kindly requested on the DBAR & EMPR. A thirty-day commenting period, ending on **17 June 2025**, will be allowed for comments. Your comments must be in writing and can be submitted via e-mail and/or post.

Please do not hesitate to contact us in the event of any uncertainties and please ensure that your contact details are included with your comments.

If we do not receive any comments from you before the end of the commenting period, it will be accepted that you do not have any additional objections/comments about the project. We trust that you find it in order and kindly await your comments on this report.

Kindly contact Murchellin Saal at (076) 792 6327 or Tel (021) 851 2673, (Fax) (086) 546 0579, (email) murchellin.s@greenmined.co.za should you require any additional information.

Kind Regards/Vriendelike Groete Anel Olivier

Project Administrator



Tel: 021 851 2673
Cell: 067 417 2654
Fax: 086 546 0579
www.greenmined.com

106 Baker Square, Paardevlei
De Beers Avenue
Somerset West
7130
Suite 62, Private Bag x15
Somerset West, 7129

From: Paulita Whon Transnet Freight Rail CPT < Paulita.Whon@transnet.net>

**To:** Greenmined Comments **Sent:** Friday, 16 May 2025 09:08

**Subject:** Read: DBAR Notice WC 30/5/1/3/2/10361MP

#### Your message

To: Paulita Whon Transnet Freight Rail CPT Subject: DBAR Notice WC 30/5/1/3/2/10361MP

Sent: Friday, May 16, 2025 8:49:01 AM (UTC+02:00) Harare, Pretoria

was read on Friday, May 16, 2025 9:07:54 AM (UTC+02:00) Harare, Pretoria.

DISCLAIMER: The information contained in this email and its attachments is both confidential and subject to copyright. If you are not the intended recipient, you are hereby notified not to read, disclose copy or use the contents thereof in any manner whatsoever, but are kindly requested to notify the sender and delete it immediately. This e-mail message does not create any legally binding contract between Transnet SOC LTD and the recipient, unless the contrary is specifically stated. Statements and opinions expressed in e-mails may not represent those of Transnet SOC LTD. While Transnet will take reasonable precautions, it cannot give any guarantee or warrant that this email will be free of virus infections, errors, interception and, therefore, cannot be held liable for any loss or damages incurred by the recipient, as a result of any of the above-mentioned factors.

From: Tshekelo Finger Transnet Freight Rail KBL <Tshekelo.Finger@transnet.net>

**To:** Greenmined Comments **Sent:** Friday, 16 May 2025 08:52

Subject: Read: DBAR Notice WC 30/5/1/3/2/10361MP

### Your message

To: Tshekelo Finger Transnet Freight Rail KBL Subject: DBAR Notice WC 30/5/1/3/2/10361MP

Sent: Friday, May 16, 2025 8:49:01 AM (UTC+02:00) Harare, Pretoria

was read on Friday, May 16, 2025 8:51:13 AM (UTC+02:00) Harare, Pretoria.

DISCLAIMER: The information contained in this email and its attachments is both confidential and subject to copyright. If you are not the intended recipient, you are hereby notified not to read, disclose copy or use the contents thereof in any manner whatsoever, but are kindly requested to notify the sender and delete it immediately. This e-mail message does not create any legally binding contract between Transnet SOC LTD and the recipient, unless the contrary is specifically stated. Statements and opinions expressed in e-mails may not represent those of Transnet SOC LTD. While Transnet will take reasonable precautions, it cannot give any guarantee or warrant that this email will be free of virus infections, errors, interception and, therefore, cannot be held liable for any loss or damages incurred by the recipient, as a result of any of the above-mentioned factors.

To:

From: Microsoft Outlook

<MicrosoftExchange329e71ec88ae4615bbc36ab6ce41109e@rbx.raubex.com>

karooolivescz@gmail.com; jeandj@s-lodge.co.za; barbara@mulcahy.co.za;

jeandj@s-lodge.co.za; Paulita.Whon@transnet.net; Fabian.damons@transnet.net; Tshekelo.Finger@transnet.net; andremurray@isat.co.za; ianmurray@isat.co.za; gideonvivier@gmail.com; appieviviers@gmail.com; joanviviers@gmail.com

**Sent:** Friday, 16 May 2025 08:50

**Subject:** Relayed: DBAR Notice WC 30/5/1/3/2/10361MP

### Delivery to these recipients or groups is complete, but no delivery notification was sent by the destination server:

karooolivescz@gmail.com (karooolivescz@gmail.com)

jeandj@s-lodge.co.za (jeandj@s-lodge.co.za)

barbara@mulcahy.co.za (barbara@mulcahy.co.za)

jeandj@s-lodge.co.za (deslund1@gmail.com)

Paulita.Whon@transnet.net (Paulita.Whon@transnet.net)

Fabian.damons@transnet.net (Fabian.damons@transnet.net)

<u>Tshekelo.Finger@transnet.net</u> (Tshekelo.Finger@transnet.net)

andremurray@isat.co.za (andremurray@isat.co.za)

ianmurray@isat.co.za (ianmurray@isat.co.za)

gideonvivier@gmail.com (gideonvivier@gmail.com)

appieviviers@gmail.com (appieviviers@gmail.com)

joanviviers@gmail.com (joanviviers@gmail.com)

Subject: DBAR Notice WC 30/5/1/3/2/10361MP

 $\checkmark$ 

DBAR Notice WC 30/5/1/3/2/1036...

24.

# PROOF OF CORRESPONDENCE WITH SURROUNDING LANDOWNER MR A MURRAY AND MR I MURRAY ON THE 16<sup>TH</sup> OF MAY 2025

From: Greenmined Comments

Sent: Friday, 16 May 2025 08:49

**To:** karooolivescz@gmail.com; jeandj@s-lodge.co.za; barbara@mulcahy.co.za;

jeandj@s-lodge.co.za; deslund1@gmail.com; Paulita.Whon@transnet.net;

Fabian.damons@transnet.net; Tshekelo.Finger@transnet.net;

andremurray@isat.co.za; ianmurray@isat.co.za; gideonvivier@gmail.com;

appieviviers@gmail.com; joanviviers@gmail.com

**Subject:** DBAR Notice WC 30/5/1/3/2/10361MP **Attachments:** DBAR Notice - CZ Sand Mine.pdf

Dear Sir/Madame,

RE: NOTICE OF THE DRAFT BASIC ASSESSMENT REPORT AND ENVIRONMENTAL MANAGEMENT PROGRAMME FOR A MINING PERMIT APPLICATION IN TERMS OF THE MINERALS AND PETROLEUM RESOURCES DEVELOPMENT ACT, 2002 (ACT NO 28 OF 2002) (MPRDA), THE NATIONAL ENVIRONMENTAL MANAGEMENT ACT, 1998 (ACT 107 OF 1998) (NEMA), AND THE ENVIRONMENTAL IMPACT ASSESSMENT REGULATIONS, 2014 (AS AMENDED) (EIA REGULATIONS) SUBMITTED BY CZ SAND MINE (PTY) LTD. REFERENCE NUMBER: WC30/5/1/3/2/10361MP

The Draft Basic Assessment Report (DBAR) with Environmental Management Programme (EMPR), for the proposed mining of sand on a portion of the remaining portion of the Farm Rhenosterkop no 155, Registration Division of Beaufort West, the Western Cape Province, is now available for your perusal. A copy of the document can be obtained from Greenmined Environmental (Pty) Ltd upon request or downloaded from the company website at <a href="https://www.greenmined.com/mining-permits/">https://www.greenmined.com/mining-permits/</a>.

Should you be interested your comments are kindly requested on the DBAR & EMPR. A thirty-day commenting period, ending on **17 June 2025**, will be allowed for comments. Your comments must be in writing and can be submitted via e-mail and/or post.

Please do not hesitate to contact us in the event of any uncertainties and please ensure that your contact details are included with your comments.

If we do not receive any comments from you before the end of the commenting period, it will be accepted that you do not have any additional objections/comments about the project. We trust that you find it in order and kindly await your comments on this report.

Kindly contact Murchellin Saal at (076) 792 6327 or Tel (021) 851 2673, (Fax) (086) 546 0579, (email) murchellin.s@greenmined.co.za should you require any additional information.

Kind Regards/Vriendelike Groete Anel Olivier

Project Administrator



Tel: 021 851 2673
Cell: 067 417 2654
Fax: 086 546 0579
www.greenmined.com

106 Baker Square, Paardevlei
De Beers Avenue
Somerset West
7130
Suite 62, Private Bag x15
Somerset West, 7129

From: Microsoft Outlook

<MicrosoftExchange329e71ec88ae4615bbc36ab6ce41109e@rbx.raubex.com>

**To:** karooolivescz@gmail.com; jeandj@s-lodge.co.za; barbara@mulcahy.co.za;

jeandj@s-lodge.co.za; Paulita.Whon@transnet.net; Fabian.damons@transnet.net; Tshekelo.Finger@transnet.net; andremurray@isat.co.za; ianmurray@isat.co.za; gideonvivier@gmail.com; appieviviers@gmail.com; joanviviers@gmail.com

**Sent:** Friday, 16 May 2025 08:50

**Subject:** Relayed: DBAR Notice WC 30/5/1/3/2/10361MP

### Delivery to these recipients or groups is complete, but no delivery notification was sent by the destination server:

karooolivescz@gmail.com (karooolivescz@gmail.com)

jeandj@s-lodge.co.za (jeandj@s-lodge.co.za)

barbara@mulcahy.co.za (barbara@mulcahy.co.za)

jeandj@s-lodge.co.za (deslund1@gmail.com)

Paulita.Whon@transnet.net (Paulita.Whon@transnet.net)

Fabian.damons@transnet.net (Fabian.damons@transnet.net)

<u>Tshekelo.Finger@transnet.net</u> (Tshekelo.Finger@transnet.net)

andremurray@isat.co.za (andremurray@isat.co.za)

ianmurray@isat.co.za (ianmurray@isat.co.za)

gideonvivier@gmail.com (gideonvivier@gmail.com)

appieviviers@gmail.com (appieviviers@gmail.com)

joanviviers@gmail.com (joanviviers@gmail.com)

Subject: DBAR Notice WC 30/5/1/3/2/10361MP

 $\checkmark$ 

DBAR Notice WC 30/5/1/3/2/1036...

**25**.

# PROOF OF CORRESPONDENCE WITH SURROUNDING LANDOWNER MR A VIVIER, MR G VIVIER, AND MRS J VIVIER ON THE $16^{\text{TH}}$ OF MAY 2025

From: Greenmined Comments

Sent: Friday, 16 May 2025 08:49

**To:** karooolivescz@gmail.com; jeandj@s-lodge.co.za; barbara@mulcahy.co.za;

jeandj@s-lodge.co.za; deslund1@gmail.com; Paulita.Whon@transnet.net;

Fabian.damons@transnet.net; Tshekelo.Finger@transnet.net;

andremurray@isat.co.za; ianmurray@isat.co.za; gideonvivier@gmail.com;

appieviviers@gmail.com; joanviviers@gmail.com

**Subject:** DBAR Notice WC 30/5/1/3/2/10361MP **Attachments:** DBAR Notice - CZ Sand Mine.pdf

Dear Sir/Madame,

RE: NOTICE OF THE DRAFT BASIC ASSESSMENT REPORT AND ENVIRONMENTAL MANAGEMENT PROGRAMME FOR A MINING PERMIT APPLICATION IN TERMS OF THE MINERALS AND PETROLEUM RESOURCES DEVELOPMENT ACT, 2002 (ACT NO 28 OF 2002) (MPRDA), THE NATIONAL ENVIRONMENTAL MANAGEMENT ACT, 1998 (ACT 107 OF 1998) (NEMA), AND THE ENVIRONMENTAL IMPACT ASSESSMENT REGULATIONS, 2014 (AS AMENDED) (EIA REGULATIONS) SUBMITTED BY CZ SAND MINE (PTY) LTD. REFERENCE NUMBER: WC30/5/1/3/2/10361MP

The Draft Basic Assessment Report (DBAR) with Environmental Management Programme (EMPR), for the proposed mining of sand on a portion of the remaining portion of the Farm Rhenosterkop no 155, Registration Division of Beaufort West, the Western Cape Province, is now available for your perusal. A copy of the document can be obtained from Greenmined Environmental (Pty) Ltd upon request or downloaded from the company website at <a href="https://www.greenmined.com/mining-permits/">https://www.greenmined.com/mining-permits/</a>.

Should you be interested your comments are kindly requested on the DBAR & EMPR. A thirty-day commenting period, ending on **17 June 2025**, will be allowed for comments. Your comments must be in writing and can be submitted via e-mail and/or post.

Please do not hesitate to contact us in the event of any uncertainties and please ensure that your contact details are included with your comments.

If we do not receive any comments from you before the end of the commenting period, it will be accepted that you do not have any additional objections/comments about the project. We trust that you find it in order and kindly await your comments on this report.

Kindly contact Murchellin Saal at (076) 792 6327 or Tel (021) 851 2673, (Fax) (086) 546 0579, (email) murchellin.s@greenmined.co.za should you require any additional information.

Kind Regards/Vriendelike Groete Anel Olivier

Project Administrator



Tel: 021 851 2673
Cell: 067 417 2654
Fax: 086 546 0579
www.greenmined.com

106 Baker Square, Paardevlei
De Beers Avenue
Somerset West
7130
Suite 62, Private Bag x15
Somerset West, 7129

From: Microsoft Outlook

<MicrosoftExchange329e71ec88ae4615bbc36ab6ce41109e@rbx.raubex.com>

**To:** karooolivescz@gmail.com; jeandj@s-lodge.co.za; barbara@mulcahy.co.za;

jeandj@s-lodge.co.za; Paulita.Whon@transnet.net; Fabian.damons@transnet.net; Tshekelo.Finger@transnet.net; andremurray@isat.co.za; ianmurray@isat.co.za; gideonvivier@gmail.com; appieviviers@gmail.com; joanviviers@gmail.com

**Sent:** Friday, 16 May 2025 08:50

**Subject:** Relayed: DBAR Notice WC 30/5/1/3/2/10361MP

### Delivery to these recipients or groups is complete, but no delivery notification was sent by the destination server:

karooolivescz@gmail.com (karooolivescz@gmail.com)

jeandj@s-lodge.co.za (jeandj@s-lodge.co.za)

barbara@mulcahy.co.za (barbara@mulcahy.co.za)

jeandj@s-lodge.co.za (deslund1@gmail.com)

Paulita.Whon@transnet.net (Paulita.Whon@transnet.net)

Fabian.damons@transnet.net (Fabian.damons@transnet.net)

<u>Tshekelo.Finger@transnet.net</u> (Tshekelo.Finger@transnet.net)

andremurray@isat.co.za (andremurray@isat.co.za)

ianmurray@isat.co.za (ianmurray@isat.co.za)

gideonvivier@gmail.com (gideonvivier@gmail.com)

appieviviers@gmail.com (appieviviers@gmail.com)

joanviviers@gmail.com (joanviviers@gmail.com)

Subject: DBAR Notice WC 30/5/1/3/2/10361MP

 $\checkmark$ 

DBAR Notice WC 30/5/1/3/2/1036...

### **INTERESTED AND AFFECTED PARTIES**

No	Name	Interest
26	Mr FC Knoetze	AGV Renewable Energy – Project Development
27	Mr Xander Smuts	Department of Transport and Public Works District Roads Engineer Oudtshoorn
28	Mr S Lekota	Department of Forestry, Fisheries & the Environment – Biodiversity and Conservation
29	Mrs A la Meyer	Department of Environmental Affairs and Development Planning

**26**.

# PROOF OF CORRESPONDENCE WITH MR FC KNOETZE FROM AGV RENEWABLE ENERGY ON THE $26^{\text{TH}}$ OF MAY 2025

From: Greenmined Comments

Sent: Monday, 26 May 2025 10:03

To: 'fc@agv-za.co.za'

**Subject:** DBAR Notice WC 30/5/1/3/2/10361MP **Attachments:** DBAR Notice - CZ Sand Mine.pdf

Dear Sir/Madame,

RE: NOTICE OF THE DRAFT BASIC ASSESSMENT REPORT AND ENVIRONMENTAL MANAGEMENT PROGRAMME FOR A MINING PERMIT APPLICATION IN TERMS OF THE MINERALS AND PETROLEUM RESOURCES DEVELOPMENT ACT, 2002 (ACT NO 28 OF 2002) (MPRDA), THE NATIONAL ENVIRONMENTAL MANAGEMENT ACT, 1998 (ACT 107 OF 1998) (NEMA), AND THE ENVIRONMENTAL IMPACT ASSESSMENT REGULATIONS, 2014 (AS AMENDED) (EIA REGULATIONS) SUBMITTED BY CZ SAND MINE (PTY) LTD. REFERENCE NUMBER: WC30/5/1/3/2/10361MP

The Draft Basic Assessment Report (DBAR) with Environmental Management Programme (EMPR), for the proposed mining of sand on a portion of the remaining portion of the Farm Rhenosterkop no 155, Registration Division of Beaufort West, the Western Cape Province, is now available for your perusal. A copy of the document can be obtained from Greenmined Environmental (Pty) Ltd upon request or downloaded from the company website at <a href="https://www.greenmined.com/mining-permits/">https://www.greenmined.com/mining-permits/</a>.

Should you be interested your comments are kindly requested on the DBAR & EMPR. A thirty-day commenting period, ending on 17 June 2025, will be allowed for comments. Your comments must be in writing and can be submitted via e-mail and/or post.

Please do not hesitate to contact us in the event of any uncertainties and please ensure that your contact details are included with your comments.

If we do not receive any comments from you before the end of the commenting period, it will be accepted that you do not have any additional objections/comments about the project. We trust that you find it in order and kindly await your comments on this report.

Kindly contact Murchellin Saal at (076) 792 6327 or Tel (021) 851 2673, (Fax) (086) 546 0579, (email) murchellin.s@greenmined.co.za should you require any additional information.

Kind Regards/Vriendelike Groete Anel Olivier





Tel: 021 851 2673
Cell: 067 417 2654
Fax: 086 546 0579
www.greenmined.com

106 Baker Square, Paardevlei
De Beers Avenue
Somerset West
7130

Suite 62, Private Bag x15
Somerset West, 7129

**From:** Microsoft Outlook

<MicrosoftExchange329e71ec88ae4615bbc36ab6ce41109e@rbx.raubex.com>

**To:** fc@agv-za.co.za

**Sent:** Monday, 26 May 2025 10:01

**Subject:** Relayed: DBAR Notice WC 30/5/1/3/2/10361MP

Delivery to these recipients or groups is complete, but no delivery notification was sent by the destination server:

fc@agv-za.co.za (fc@agv-za.co.za)

Subject: DBAR Notice WC 30/5/1/3/2/10361MP



DBAR Notice WC 30/5/1/3/2/1036...

# PROOF OF CORRESPONDENCE WITH MR X SMUTS FROM THE DEPARTMENT OF TRANSPORT AND PUBLIC WORKS ON THE 16<sup>TH</sup> OF MAY 2025

From: Murchellin Saal

**Sent:** Monday, 26 May 2025 08:37

**To:** Xander Smuts; Lebogang Motshegwa Transnet Freight Rail Kimberley

**Cc:** Bonokwakhe Makhanya Transnet Freight Rail KMB; Johan Marais; Anel Olivier **Subject:** RE: Road traffic information for a gravel road in Renosterkop level crossing ,rail

kilometer 228/16

Good day

Thank you for your response.

Kindly note that you were **invited to provide comment** on the newly proposed sand mine on **16 May 2025**. We appreciate your attention to this matter and look forward to receiving your formal input regarding the additional mining activities and any potential impacts on the proclaimed road network.

Please feel free to contact us should you require any further information.

## Kind Regards/Vriendelike Groete Mrs Murchellin Saal Environmental Consultant



Cell:076 792 6327
Fax: 086 546 0579

www.greenmined.com

Unit MO1, No 106 AECI site
Baker Square, Paardevlei
De Beers Avenue
Somerset West
7130

Suite 62, Private Bag x15
Somerset West, 7129

"the goal isn't to live forever, it is to protect a planet that will"

From: Xander Smuts < Xander. Smuts@westerncape.gov.za>

**Sent:** Monday, 26 May 2025 07:41

**To:** Murchellin Saal <Murchellin.S@greenmined.co.za>; Lebogang Motshegwa Transnet Freight Rail Kimberley <Lebogang.Motshegwa@transnet.net>

**Cc:** Bonokwakhe Makhanya Transnet Freight Rail KMB <Bonokwakhe.Makhanya@transnet.net>; Johan Marais <johan@rhenosterkopguarry.co.za>

Subject: RE: Road traffic information for a gravel road in Renosterkop level crossing ,rail kilometer 228/16

### Good day,

This office reviewed the BAR and to our knowledge the proposed development will not utilize the crossing of this Branch's minor road with the rail reserve. We still yet need to provide comment on the proposed additional mining activities and possible impact on the proclaimed road network.

### Kind Regards,

### Xander Smuts Pr Eng

Chief Engineer
Department of Infrastructure
Transport Infrastructure
District Roads Engineer Oudtshoorn (Region 2)
Western Cape Government

Address: Eendrag Building, Cnr. Langenhoven & Vrede St, Ground Floor, Oudtshoorn, 6625

**Tel:** 044 272 6071 **Fax:** 044 272 7243

Email: xander.smuts@westerncape.gov.za
Website: www.westerncape.gov.za



From: Murchellin Saal < Murchellin. S@greenmined.co.za >

**Sent:** Friday, May 23, 2025 9:14 AM

To: Lebogang Motshegwa Transnet Freight Rail Kimberley < <a href="mailto:Lebogang.Motshegwa@transnet.net">Lebogang.Motshegwa@transnet.net</a>; Xander Smuts

<Xander.Smuts@westerncape.gov.za>

**Cc:** Bonokwakhe Makhanya Transnet Freight Rail KMB < <u>Bonokwakhe.Makhanya@transnet.net</u>>; Johan Marais

<johan@rhenosterkopquarry.co.za>

Subject: RE: Road traffic information for a gravel road in Renosterkop level crossing ,rail kilometer 228/16

You don't often get email from murchellin.s@greenmined.co.za. Learn why this is important

Good morning, All

Please advise on the status of enquiry.

Thank you

Kind Regards/Vriendelike Groete

Mrs Murchellin Saal

Environmental Consultant



Cell:076 792 6327
Fax: 086 546 0579
www.greenmined.com

Unit MO1, No 106 AECI site
Baker Square, Paardevlei
De Beers Avenue
Somerset West
7130

Suite 62, Private Bag x15
Somerset West, 7129

From: Lebogang Motshegwa Transnet Freight Rail Kimberley < Lebogang. Motshegwa@transnet.net >

**Sent:** Monday, 19 May 2025 11:18 **To:** xander.smuts@westerncape.gov.za

**Cc:** Bonokwakhe Makhanya Transnet Freight Rail KMB < Bonokwakhe.Makhanya@transnet.net >; Murchellin Saal

<Murchellin.S@greenmined.co.za>; Johan Marais <johan@rhenosterkopquarry.co.za>

Subject: RE: Road traffic information for a gravel road in Renosterkop level crossing ,rail kilometer 228/16

Good Morning Mr Xander

Is there extra information that you need in order for you to sign the letter that we can assist with?

### Kind Regards

#### TRANSNER



### **Lebogang Motshegwa**

Engineering Technician Technical Support Kimberley South

~

078 741 0189

■ 0000000000

■ Lebogang.Motshegwa@transnet.net

From: Johan Marais

#### www.transnet.net

<johan@rhenosterkopquarry.co.za>

**Sent:** Tuesday, May 13, 2025 10:07 AM **To:** xander.smuts@westerncape.gov.za

Cc: Lebogang Motshegwa Transnet Freight Rail Kimberley < Lebogang. Motshegwa@transnet.net >; Bonokwakhe

Makhanya Transnet Freight Rail KMB <<u>Bonokwakhe.Makhanya@transnet.net</u>>; Murchellin Saal <murchellin.s@greenmined.co.za>

Subject: Road traffic information for a gravel road in Renosterkop level crossing ,rail kilometer 228/16

## ! CAUTION: EXTERNAL SENDER - Please be careful when opening links and attachments. !

Please report any suspicious mail to <a href="mailto:phishing@transnet.net">phishing@transnet.net</a>. Transnet Information Security

### Good morning everyone

Xander, as per your comments regarding the communication from Lebogang, the following.

Attached please find a letter from your Department when we applied for the quarry permit at Rhenosterkop farm, Beaufort West.

The letter was addressed to Greenmined Environmental, as they where the consulting entity handling the entire process, as will be the case for CZ Sand Mine.

The permit went through all the legal and required stages, and the permit was granted in November 2023.

CZ Sand Mine (PTY) Ltd is currently busy applying for a sand mine permit on the same property.

There is a registered servitude road leading from the N1, over Rhenosterkop farm, servicing the other landowners, Escom and Transnet for routine maintenance, various holiday makers, renewable energy companies conducting studies etc.

The said servitude road crosses the Transnet railway line, thus my request to Transnet to extend the current wayleave granted by them, to include CZ Sand Mine for a 5 year period.

Please feel free to contact me if you should need any additional information.



Best Regards

Johan Marais RHENOSTERKOP QUARRY BEAUFORT WEST

Mobile: 083 450 5906

Email: johan@rhenosterkopquarry.co.za

Address: 9907 Stokery Road, Wellington, Western Cape

DISCLAIMER: The information contained in this email and its attachments is both confidential and subject to copyright. If you are not the intended recipient, you are hereby notified not to read, disclose copy or use the contents thereof in any manner whatsoever, but are kindly requested to notify the sender and delete it immediately. This e-mail message does not create any legally binding contract between Transnet SOC LTD and the recipient, unless the contrary is specifically stated. Statements and opinions expressed in e-mails may not represent those of Transnet SOC LTD. While Transnet will take reasonable precautions, it cannot give any guarantee or warrant that this email will be free of virus infections, errors, interception and, therefore, cannot be held liable for any loss or damages incurred by the recipient, as a result of any of the above-mentioned factors.

<sup>&</sup>quot;All views or opinions expressed in this electronic message and its attachments are the view of the sender and do not necessarily reflect the views and opinions of the Western Cape Government (the WCG). No employee of the WCG is entitled to conclude a binding contract on behalf of the WCG unless he/she is an accounting officer of the WCG, or his or her authorised representative. The information contained in this message and its attachments may be confidential or privileged and is for the use of the named recipient only, except where the sender specifically states otherwise.

From: Vanessa Stoffels < Vanessa.Stoffels@westerncape.gov.za>

**To:** Greenmined Comments **Sent:** Tuesday, 27 May 2025 12:55

**Subject:** Read: DBAR Notice WC 30/5/1/3/2/10361MP Stakeholders

### Your message

To: Vanessa Stoffels

Subject: DBAR Notice WC 30/5/1/3/2/10361MP Stakeholders

Sent: Friday, May 16, 2025 8:36:48 AM (UTC+02:00) Harare, Pretoria

was read on Tuesday, May 27, 2025 12:54:54 PM (UTC+02:00) Harare, Pretoria.

From: Carinne Muller < Carinne.Muller@westerncape.gov.za>

**To:** Greenmined Comments **Sent:** Tuesday, 27 May 2025 08:28

**Subject:** Read: DBAR Notice WC 30/5/1/3/2/10361MP Stakeholders

### Your message

To: Carinne Muller

Subject: DBAR Notice WC 30/5/1/3/2/10361MP Stakeholders

Sent: Friday, May 16, 2025 8:36:48 AM (UTC+02:00) Harare, Pretoria

was read on Tuesday, May 27, 2025 8:27:06 AM (UTC+02:00) Harare, Pretoria.

**From:** Application Manager <applications@westerncaperoadsinfrastructure.org.za>

**Sent:** Tuesday, 27 May 2025 13:31 **To:** Greenmined Comments

**Subject:** Application for the submission of a property environmental study for comment -

App No: 2025-05-0064

**Dear Greenmined Environmental** 

The message below refers to your application for the submission of a property environmental study for comment (Application No - 2025-05-0064) submitted to the Western Cape Government on 2025/05/15:

### Properties related to the application:

Portion 0 of Farm RHENOSTERKOP 155, BEAUFORT WEST

### <u>Supporting documents submitted with the application:</u>

- Application Motivation (Appendix L Closure Rehabilitation Plan.pdf)
- Site Layout Plan (Rehabilitation Plan.pdf)
- Power of Attorney Letter (consent.pdf)
- Basic Assessment Report (DBAR CZ Sand Mine 10361MP.pdf)
- Application Cover Letter (email correspondence.pdf)
- Site Layout Plan (Locality and Land Use Map.pdf)

The matter is receiving attention, and further communication will be addressed to you as soon as circumstances permit.

Best Regards, Western Cape Government



#### Note:

Please ensure that you reply to this email when corresponding with us and that the application number is correctly contained in the subject line in the format App No: xxxx-xxxxx Emails without this number correctly added to the subject line will not be monitored or received.

28.

# PROOF OF RESPONSE ON COMMENTS RECEIVED FROM THE DEPARTMENT OF FORESTRY, FISHERIES, AND THE ENVIRONMENT BIODIVERSITY AND CONSERVATION DIVISION ON 10 JUNE 2025

From: Orefemetse Ramantsi <ORamantsi@dffe.gov.za>

**Sent:** Tuesday, 10 June 2025 11:56 **To:** Greenmined Comments

Cc: Murchellin Saal

**Subject:** RE: DBAR Notice WC 30/5/1/3/2/10361MP Stakeholders

**Attachments:** DBAR Comments for Sand Mine (003).pdf

Good day Ms Olivier,

Kindly find attachment of the review and comments for the draft basic assessment report for the proposed sand mine on a portion of the remaining farm Rhenosterkop No155, registration division of the Beaufort West, Western Cape Province.

Regards

Best regards,

### Orefemetse Ramantsi

**Branch:** Biodiversity and Conservation **Directoriate:** Biodiversity Conservation

**Chief Directoriate:** Biodiversity Management and Permitting **Sub Directoriate:** Policy Development and EIA Mainstreaming

Cell: 076 425 4021

Email: oramantsi@dffe.gov.za

Environment House | 473 Steve Biko Road | Arcadia | Pretoria | 0083



From: Greenmined Comments < comments@greenmined.co.za>

Sent: Tuesday, 20 May 2025 12:56

<PMakitla@dffe.gov.za>

Cc: Orefemetse Ramantsi < ORamantsi@dffe.gov.za>; Khuliso KKP. Khomari < KKhomari@dffe.gov.za>; Murchellin

Saal < Murchellin. S@greenmined.co.za>

**Subject:** RE: DBAR Notice WC 30/5/1/3/2/10361MP Stakeholders


Dear Ms Lekalakala and Mrs P Makitla,

Thank you for your email.

Please find attached shape file as requested. All the documentation are available company website at <a href="https://www.greenmined.com/mining-permits/">https://www.greenmined.com/mining-permits/</a>. An electronic copy via wetransfer was also sent on

16 May 2025. Should you require a wetransfer again please do not hesitate to contact us for any queries.

We thank you for your interest in the public participation process and look forward to your correspondence.



Kind Regards/Vriendelike Groete Anel Olivier Project Administrator



Tel: 021 851 2673 Cell: 067 417 2654 Fax: 086 546 0579 www.greenmined.com

106 Baker Square, Paardevlei De Beers Avenue Somerset West 7130

Suite 62, Private Bag x15 Somerset West, 7129

"the goal isn't to live forever, it is to protect a planet that will"

From: BC Admin < bcadmin@dffe.gov.za > Sent: Monday, 19 May 2025 14:29

To: Greenmined Comments < comments@greenmined.co.za>

**Cc:** Portia Makitla < <u>PMakitla@dffe.gov.za</u>>; Nompumelelo Lekalakala < <u>NLekalakala@dffe.gov.za</u>>; Orefemetse

Ramantsi < ORamantsi@dffe.gov.za >; Khuliso KKP. Khomari < KKhomari@dffe.gov.za >

Subject: RE: DBAR Notice WC 30/5/1/3/2/10361MP Stakeholders

Dear Sir/Madam

DFFE Directorate: Biodiversity Conservation hereby acknowledge receipt of the invitation on the 16<sup>th</sup> of May 2025 to review and comment on the project mentioned on the subject line. Kindly note that the project has been allocated to Mrs P Makitla and Ms Nompumelelo Lekalakala (Copied on this email). In addition, kindly share the shapefiles of the development footprints/application site with the Case Officers.

Please note: All Public Participation Process documents related to Biodiversity EIA review and any other Biodiversity EIA queries must be submitted to the Directorate: Biodiversity Conservation at Email: <a href="mailto:BCAdmin@dffe.gov.za">BCAdmin@dffe.gov.za</a> for attention of Mr Seoka Lekota.



B&C: Biodiversity Mainstreaming & EIA

Department of Forestry, Fisheries and the Environment

Environment House

473 Steve Biko and Soutpansberg Streets

Pretoria

C ell: 012 339 9411/Email: nlekalakala@dffe.gov.za



From: Greenmined Comments < comments@greenmined.co.za>

**Sent:** Friday, 16 May 2025 08:37

To: mm@skdm.co.za; manager@skdm.co.za; derickw@beaufortwestmun.co.za; valenciag@beaufortwestmun.co.za; bwmmayor@beaufortwestmun.co.za; siasreynolds@yahoo.com; waseefa.dhansay@westerncape.gov.za; ceoheritage@westerncape.gov.za; aduffell-canham@capenature.co.za; iadams@capenature.co.za; Deon Geldenhuys <dgeldenhuys@capenature.co.za>; Elbe Cloete <ecloete@capenature.co.za>; Pierre de Villiers <estuaries@capenature.co.za>; landusegeorge@capenature.co.za; cfordham@capenature.co.za; msimons@capenature.co.za; cor.vanderwalt@westerncape.gov.za; info@elsenburg.com; gizellevw@elsenburg.com; MashuduMa@Dalrrd.gov.za; phyllisp@elsenburg.com; Feroza Albertus <FAlbertus@dffe.gov.za>; Nbpillay@dffe.gov.za; Ulric Van Bloemestein <Uvbloem@dffe.gov.za>; Jessica Mans <JeMans@dffe.gov.za>; BC Admin <br/>bcadmin@dffe.gov.za>; Seoka Lekota <SLEKOTA@dffe.gov.za>; Thandeka Mbambo <TMbambo@dffe.gov.za>; Pamela Kershaw <PKERSHAW@dffe.gov.za>; RossS2@dws.gov.za; Ngxebas@dws.gov.za; MpumelaN@dws.gov.za; DweniN@dws.gov.za; ecohead@westerncape.gov.za; Adri LaMeyer <a href="mailto:</a><a href="mailto:Adri.LaMeyer@westerncape.gov.za">, ayesha.hamdulay@westerncape.gov.za</a>; ayesha.hamdulay@westerncape.gov.za Andre.oosthuizen@westerncape.gov.za; Danie Swanepoel <Danie.Swanepoel@westerncape.gov.za>; DEADPEIAAdmin.George@westerncape.gov.za; Robert.Macdonald@westerncape.gov.za; carol.benadie@westerncape.gov.za; Jacqui.Gooch@westerncape.gov.za; vanessa.stoffels@westerncape.gov.za; carinne.muller@westerncape.gov.za; HOD.Infrastructure@westerncape.gov.za; Wilmari.Immelman@westerncape.gov.za; Xander.Smuts@westerncape.gov.za; Evan.Burger@westerncape.gov.za; devlin.fortuin@westerncape.gov.za; Candice.VanReenen@labour.gov.za; Fezeka.Ngalo@LABOUR.gov.za; lubabalo.mbekeni@dalrrd.gov.za; Maroeda.johnson@dalrrd.gov.za; Kholeka.Ngonyama@dalrrd.gov.za; Laelee.ScharnickVlok@dalrrd.gov.za; RJanseVanRensburg@dalrrd.gov.za; Nicole Abrahams (WR) <AbrahamsN@nra.co.za>

**Subject:** DBAR Notice WC 30/5/1/3/2/10361MP Stakeholders

RE: NOTICE OF THE DRAFT BASIC ASSESSMENT REPORT AND ENVIRONMENTAL MANAGEMENT PROGRAMME FOR A MINING PERMIT APPLICATION IN TERMS OF THE MINERALS AND PETROLEUM RESOURCES DEVELOPMENT ACT, 2002 (ACT NO 28 OF 2002) (MPRDA), THE NATIONAL ENVIRONMENTAL MANAGEMENT ACT, 1998 (ACT 107 OF 1998) (NEMA), AND THE ENVIRONMENTAL IMPACT ASSESSMENT REGULATIONS, 2014 (AS AMENDED) (EIA REGULATIONS) SUBMITTED BY CZ SAND MINE (PTY) LTD. REFERENCE NUMBER: WC30/5/1/3/2/10361MP

The Draft Basic Assessment Report (DBAR) with Environmental Management Programme (EMPR), for the proposed mining of sand on a portion of the remaining portion of the Farm Rhenosterkop no 155, Registration Division of Beaufort West, the Western Cape Province, is now available for your perusal. A copy of the document can be obtained from Greenmined Environmental (Pty) Ltd upon request or downloaded from the company website at <a href="https://www.greenmined.com/mining-permits/">https://www.greenmined.com/mining-permits/</a>.

Should you be interested your comments are kindly requested on the DBAR & EMPR. A thirty-day commenting period, ending on **17 June 2025**, will be allowed for comments. Your comments must be in writing and can be submitted via e-mail and/or post.

Please do not hesitate to contact us in the event of any uncertainties and please ensure that your contact details are included with your comments.

If we do not receive any comments from you before the end of the commenting period, it will be accepted that you do not have any additional objections/comments about the project. We trust that you find it in order and kindly await your comments on this report.



Private Bag X447, Pretoria, 0001, Environment House, 473 Steve Biko Road, Pretoria, 0002 Tel: +27 12 399 9000, Fax: +27 86 625 1042

Ref: WC30/5/1/3/2/10361MP

Ms. Anel Olivier

Greenminded Environmental (Pty) Ltd

Email Address: comments@greenmined.co.za

PER E-MAIL

Dear Ms. Olivier

COMMENTS ON THE DRAFT BASIC ASSESSMENT REPORT FOR THE PROPOSED SAND MINE ON A PORTION OF THE REMAINING PORTION OF THE FARM RHENOSTERKOP NO 155, REGISTRATION DIVISION OF BEAUFORT WEST, WESTERN CAPE PROVINCE

The Directorate: Biodiversity Conservation has reviewed and evaluated the reports.

The sand mining area overlaps within Medium Site Environmental Importance (SEI), due to the potential presence of Species of Conservation Concern (SCC). The following guidelines must be considered:

- Species Environmental Assessment Guideline: Guidelines for the implementation of the Terrestrial Flora (3c) & Terrestrial Fauna (3d) Species Protocols for environmental impact assessments in South Africa (Verburgt et al., 2020)
- Ecosystem Guidelines for Environmental Assessment in the Western Cape (de Villiers et al., 2016).
- Mining and Biodiversity guideline, 2013.

The project footprint overlaps within a Western Cape Ecological Support Areas 1 (ESA1) and Other Natural Areas (ONA). According to the Western Cape Biodiversity Spatial Plan (WCBSP) identifies ESA1 as vital zones that support ecological processes essential for the sustainability of biodiversity. It is also in proximity of an NFEPA river as well as several drainage lines and located along a Least Threatened and Poorly Protected watercourse (Platdoring River). Please optimize the layout plan to avoid any highly sensitive areas.

In conclusion, the Public Participation Process documents related to Biodiversity EIA for review and queries should be submitted to the Directorate: Biodiversity Conservation at Email; <a href="mailto:BCAdmin@dffe.gov.za">BCAdmin@dffe.gov.za</a> for the attention of Mr. Seoka Lekota.

Yours faithfully

Mr Seoka Lekota

Control Biodiversity Officer Grade B: Biodiversity Conservation

Department of Forestry, Fisheries & the Environment

Date: 06/06/2025







Batho pele - putting people first

The processing of personal information by the Department of Forestry, Fisheries and the Environment is done lawfully and not excessive to the purpose of processing in compliance with the POPI Act, any codes of conduct issued by the Information Regulator in terms of the POPI Act and/or relevant legislation providing appropriate security safeguards for the processing of personal information of others.

From: Greenmined Comments

**Sent:** Wednesday, 11 June 2025 12:44

**To:** Orefemetse Ramantsi; bcadmin@dffe.gov.za

Cc: Murchellin Saal

**Subject:** RE: DBAR Notice WC 30/5/1/3/2/10361MP Stakeholders

Dear Me Ramantsi,

Thank you for your email and taking part in the public participation process.

All comments received will be incorporated and addressed in the Final Basic Assessment Report.

We trust you find this in order.

Warm regards, Anel

Kind Regards/Vriendelike Groete Anel Olivier

**Project Administrator** 



Tel: 021 851 2673 Cell: 067 417 2654 Fax: 086 546 0579 www.greenmined.com

106 Baker Square, Paardevlei De Beers Avenue Somerset West 7130

Suite 62, Private Bag x15 Somerset West, 7129

"the goal isn't to live forever, it is to protect a planet that will"

From: Orefemetse Ramantsi < ORamantsi@dffe.gov.za>

**Sent:** Tuesday, 10 June 2025 11:56

**To:** Greenmined Comments < comments@greenmined.co.za > **Cc:** Murchellin Saal < Murchellin.S@greenmined.co.za >

Subject: RE: DBAR Notice WC 30/5/1/3/2/10361MP Stakeholders

Good day Ms Olivier,

Kindly find attachment of the review and comments for the draft basic assessment report for the proposed sand mine on a portion of the remaining farm Rhenosterkop No155, registration division of the Beaufort West, Western Cape Province.

Regards

Best regards,

Orefemetse Ramantsi

**Branch:** Biodiversity and Conservation **Directoriate:** Biodiversity Conservation

From: BC Admin <bcadmin@dffe.gov.za>

**To:** Greenmined Comments

**Sent:** Wednesday, 11 June 2025 13:54

**Subject:** Read: DBAR Notice WC 30/5/1/3/2/10361MP Stakeholders

#### Your message

To: BC Admin

Subject: RE: DBAR Notice WC 30/5/1/3/2/10361MP Stakeholders

Sent: Wednesday, June 11, 2025 12:43:56 PM (UTC+02:00) Harare, Pretoria

was read on Wednesday, June 11, 2025 1:52:45 PM (UTC+02:00) Harare, Pretoria.

From: Orefemetse Ramantsi < ORamantsi@dffe.gov.za>

**To:** Greenmined Comments

**Sent:** Wednesday, 11 June 2025 13:17

**Subject:** Read: RE: DBAR Notice WC 30/5/1/3/2/10361MP Stakeholders

#### Your message

To: Orefemetse Ramantsi

Subject: RE: DBAR Notice WC 30/5/1/3/2/10361MP Stakeholders

Sent: Wednesday, June 11, 2025 12:43:56 PM (UTC+02:00) Harare, Pretoria

was read on Wednesday, June 11, 2025 1:16:58 PM (UTC+02:00) Harare, Pretoria.

**From:** Greenmined Comments **Sent:** Friday, 27 June 2025 13:38

**To:** Orefemetse Ramantsi; bcadmin@dffe.gov.za; NLekalakala@dffe.gov.za;

PMakitla@dffe.gov.za; KKhomari@dffe.gov.za

Cc: Murchellin Saal

Subject: RE: DBAR Notice WC 30/5/1/3/2/10361MP Stakeholders

**Attachments:** DFFE response- 26.06.2025.pdf

Good day Biodiversity and Conservation Team,

Please find attached response to comments received.

We trust you find this in good order.

Warm regards.

Kind Regards/Vriendelike Groete Anel Olivier

**Project Administrator** 



Tel: 021 851 2673 Cell: 067 417 2654 Fax: 086 546 0579 www.greenmined.com

106 Baker Square, Paardevlei De Beers Avenue Somerset West 7130

Suite 62, Private Bag x15 Somerset West, 7129

"the goal isn't to live forever, it is to protect a planet that will"

From: Orefemetse Ramantsi < ORamantsi@dffe.gov.za>

**Sent:** Tuesday, 10 June 2025 11:56

**To:** Greenmined Comments < comments@greenmined.co.za>

Cc: Murchellin Saal < Murchellin. S@greenmined.co.za>

Subject: RE: DBAR Notice WC 30/5/1/3/2/10361MP Stakeholders

Good day Ms Olivier,

Kindly find attachment of the review and comments for the draft basic assessment report for the proposed sand mine on a portion of the remaining farm Rhenosterkop No155, registration division of the Beaufort West, Western Cape Province.

Regards

Best regards,

Orefemetse Ramantsi

**Branch:** Biodiversity and Conservation **Directoriate:** Biodiversity Conservation

**Chief Directoriate:** Biodiversity Management and Permitting **Sub Directoriate:** Policy Development and EIA Mainstreaming

From: Microsoft Outlook

<MicrosoftExchange329e71ec88ae4615bbc36ab6ce41109e@rbx.raubex.com>

**To:** Orefemetse Ramantsi; bcadmin@dffe.gov.za; NLekalakala@dffe.gov.za;

PMakitla@dffe.gov.za; KKhomari@dffe.gov.za

**Sent:** Friday, 27 June 2025 13:39

**Subject:** Relayed: RE: DBAR Notice WC 30/5/1/3/2/10361MP Stakeholders

### Delivery to these recipients or groups is complete, but no delivery notification was sent by the destination server:

Orefemetse Ramantsi (ORamantsi@dffe.gov.za)

bcadmin@dffe.gov.za (bcadmin@dffe.gov.za)

NLekalakala@dffe.gov.za (nlekalakala@dffe.gov.za)

PMakitla@dffe.gov.za (pmakitla@dffe.gov.za)

KKhomari@dffe.gov.za (kkhomari@dffe.gov.za)

Subject: RE: DBAR Notice WC 30/5/1/3/2/10361MP Stakeholders

 $\searrow$ 

RE: DBAR Notice WC 30/5/1/3/2/...

From: Orefemetse Ramantsi < ORamantsi@dffe.gov.za>

**To:** Greenmined Comments **Sent:** Friday, 27 June 2025 13:42

**Subject:** Read: RE: DBAR Notice WC 30/5/1/3/2/10361MP Stakeholders

#### Your message

To: Orefemetse Ramantsi

Subject: RE: DBAR Notice WC 30/5/1/3/2/10361MP Stakeholders Sent: Friday, June 27, 2025 1:38:29 PM (UTC+02:00) Harare, Pretoria

was read on Friday, June 27, 2025 1:41:41 PM (UTC+02:00) Harare, Pretoria.



Reference No: 30/5/1/3/2/10361 MP

Department of Forestry, Fisheries & the Environment

26 June 2025

Control Biodiversity Officer Grade B: Biodiversity Conservation

Email: BCAdmin@dffe.gov.za

Attention: Directorate: Development Management (Region 3) - Me. Portia Makitla/ Mr. Orefemetse

Ramantsi

Directorate: Biodiversity Conservation Mr. Seoka Lekota

Dear Madams /Sirs

RE: COMMENTS ON THE DRAFT BASIC ASSESSMENT REPORT WITH RESPECT TO THE MINING PERMIT APPLICATION ON A PORTION OF THE REMAINING PORTION OF THE FARM RHENOSTERKOP NO. 155, BEAUFORT WEST (DMRE REF: WC 30/5/1/3/2/10361 MP).

The above matter as well as letter received from you dated 6 June 2025 refers. Please see responses to your comments listed below:

1. Site Environmental Importance and Conservation Guidelines

We take note that the proposed mining area falls within a Medium Site Environmental Importance (SEI), with potential species of conservation concern. The following guidelines as advised are incorporated into the Final Basic Assessment Report:

- Comment Noted. The relevant guidelines, including the SCC (2012), Ecosystem Guidelines (de Villiers et al., 2016), and the Mining and Biodiversity Guidelines (2013), have been fully incorporated into the final report.
- 2. Screening Tool vs Specialist SEI Discrepancy
  - Comment noted. The discrepancy is addressed in the attached Terrestrial Biodiversity Impact Assessment (Keet, 2023), page 8, Table 3, justifying the specialist rating.

the goal isn't to live forever, it is to protect a planet that will



#### 3. Species of Conservation Concern (SCC)

- Comment noted. The SCC list and habitat confirmation are included in Table 1 on page 6 of the Biodiversity Impact Assessment (Keet, 2023).
- High Screening Rating=1. Confirmed habitat for SCC. 2. SCC, listed on the IUCN Red List of Threatened Species or South Africa's National Red List website as Critically Endangered, Endangered or Vulnerable, according to the IUCN Red List 3.1. Categories and Criteria and under the national category of Rare.

#### 4. Mitigation Detail Request

The faunal mitigation measures must include further details on relocation procedures and the monitoring of SCC during the construction phase. Expand on who will conduct relocations, how SCC will be handled, and what monitoring protocols apply.

Comment noted. The Mitigation and monitoring measures have been included: environmental officer/specialist to handle relocations, records of fauna interactions, exclusion fencing, and pre- and post-construction surveys.

#### 5. Riparian Habitat Integrity

The assessment notes a moderately modified PES (Category C) for the Platdoring River. Please clarify if any long-term impacts to instream sedimentation or erosion are expected as a result of the road crossing.

Comment noted.: Refer to Freshwater Ecological Impact Assessment, Table 4-1 and Section 5.1.4 (page 46), which address potential erosion and include mitigation strategies. An optimized layout has been attached.

#### 6. Macroinvertebrates / Wet Season Constraints

Comment noted.: The one-season data collection is deemed sufficient. Section 6, page 48 of the Biodiversity Impact Assessment recommends monitoring.

We thank you for taking part in the public participation process as well as your valuable contribution in providing comments. All comments received for you as well as our response will be incorporated in the Final Basic Assessment Report to be submitted to DMRE for their consideration.

We trust you will find this in order. Please do not hesitate to contact us in the event of any uncertainties.



Kind Regards,

Murchellin Saal

**Greenmined Environmental** 

murchellin.s@greenmined.co.za

**29**.

### PROOF OF RESPONSE ON COMMENTS RECEIVED FROM THE DEPARTMENT OF ENVIRONMENTAL AFFAIRS AND DEVELOPMENT PLANNING WESTERN CAPE ON 17 JUNE 2025

From: Adri La Meyer <Adri.LaMeyer@westerncape.gov.za>

**Sent:** Tuesday, 17 June 2025 11:45

To: Murchellin Saal

**Cc:** Greenmined Comments

**Subject:** RE: DBAR Notice WC 30/5/1/3/2/10361MP Stakeholders and WC 30/5/1/3/2/10219

MP Closure Notice

Dear Murchellin,

Thanks so much, it is greatly appreciated!

Kind regards,

Adri

From: Murchellin Saal < Murchellin. S@greenmined.co.za>

**Sent:** Tuesday, June 17, 2025 11:43

**To:** Adri La Meyer <Adri.LaMeyer@westerncape.gov.za> **Cc:** Greenmined Comments <comments@greenmined.co.za>

Subject: RE: DBAR Notice WC 30/5/1/3/2/10361MP Stakeholders and WC 30/5/1/3/2/10219 MP Closure Notice

Good day Adri

Not a problem. I will extend comment to close of business tomorrow.

Trust that will be in order.

Kind Regards Murchellin

On 17 Jun 2025 11:29, Adri La Meyer < Adri. La Meyer @westerncape.gov.za > wrote: Dear Murchellin,

I hope you are well.

The comments on the subject applications are due today, but I have not received any comments from the commenting directorates. Some officials are on leave, but it is no excuse from our side.

Whilst I am only responsible for collating comments, the onus now rests on me to provide you with some comments. Unfortunately, I have a comment due today for a solar facility near Beaufort West (and still waiting for comments from our George office). Would you therefore be able to grant me extensions until tomorrow to submit some comments please?

Kind regards, Adri

From: Greenmined Comments < comments@greenmined.co.za>

**Sent:** Friday, May 16, 2025 8:37

**To:** <a href="mm@skdm.co.za">mm@skdm.co.za</a>; <a href="mailto:mm@skdm.co.za">manager@skdm.co.za</a>; <a href="mailto:derickw@beaufortwestmun.co.za">derickw@beaufortwestmun.co.za</a>; <a href="mailto:derickw@beaufortwestmun.co.za">derickw@b

< <u>Waseefa.Dhansay@westerncape.gov.za</u>>; Ceoheritage < <u>Ceoheritage@westerncape.gov.za</u>>; <u>aduffell-</u>

From: Thea Jordan < Thea. Jordan@westerncape.gov.za>

**Sent:** Friday, 20 June 2025 12:12

**To:** Greenmined Comments; Murchellin Saal

Cc: Adri La Meyer

**Subject:** RE: Comments on the Draft BAR for a mining permit on a portion of the remaining

portion of the Farm Rhenosterkop No. 155, Beaufort West (WC

30/5/1/3/2/10361MP)

**Attachments:** 2025 June 20 - Mining permit on a portion of the remaining portion of the Farm

Rhenosterkop No. 155, Beaufort West.pdf

Dear EAP,

Your request for comment refers.

Please find attached this Department's comment in the above regard.

Yours faithfully

Thea Jordan Pr. Pl. (A/1237/2002)

**Director: Development Facilitation** 

Department of Environmental Affairs and Development Planning Western Cape Government

11th Floor, Utilitas Building, 1 Dorp Street, Cape Town, 8000

Tel: +27 (0)21 483 4093

Email: <u>Thea.Jordan@westerncape.gov.za</u> Website: www.westerncape.gov.za/eadp



Be 110% Green. Read from the screen.

Should you not be able to contact the number above, please call +27 (0)21 483 4091 between 07:30-16:00.

From: Greenmined Comments < comments@greenmined.co.za >

Sent: Friday, May 16, 2025 8:37

**To:** <a href="mm@skdm.co.za">mm@skdm.co.za</a>; <a href="mailto:mm@skdm.co.za">manager@skdm.co.za</a>; <a href="mailto:derickw@beaufortwestmun.co.za">derickw@beaufortwestmun.co.za</a>; <a href="mailto:derickw@beaufortwestmun.co.za">derickw@b

< Waseefa. Dhansay@westerncape.gov.za>; Ceoheritage < Ceoheritage@westerncape.gov.za>; aduffell-

<u>canham@capenature.co.za</u>; Ismat Adams <<u>iadams@capenature.co.za</u>>; <u>dgeldenhuys@capenature.co.za</u>; Elbe Cloete <<u>ecloete@capenature.co.za</u>>; Pierre de Villiers <<u>estuaries@capenature.co.za</u>>; <u>landusegeorge@capenature.co.za</u>;

 $Colin \ Fordham < \underline{cfordham@capenature.co.za} >; \ Megan \ Simons < \underline{msimons@capenature.co.za} >; \ Cor \ Van \ der \ Walt$ 

<<u>Cor.VanderWalt@westerncape.gov.za</u>>; Agriculture Information <<u>DoA.Info@westerncape.gov.za</u>>; Gizelle Van Wyk





Development Facilitation

Adri.Lameyer@westerncape.gov.za | Tel: 021 483 2887

**Reference**: 18/2/3/2025-2026

Attention: Ms Murchellin Saal

Greenmined Environmental (Pty) Ltd Postnet Suite 62 Private Bag X15 SOMERSET WEST 7129

lestern Cape

murchellin.s@greenmined.co.za

Dear Madam

COMMENTS ON THE DRAFT BASIC ASSESSMENT REPORT FOR THE PROPOSED MINING RIGHT BY CZ SAND MINE (PTY) LTD ON A PORTION OF THE REMAINING PORTION OF THE FARM RHENOSTERKOP NO. 155, BEAUFORT WEST (DMPR REF: WC 30/5/1/3/2/10361MP)

- 1. The email correspondence of 16 May 2025 regarding the availability of the Draft Basic Assessment Report ("BAR") refers.
- 2. The Department apologises for the delay in submitting its comments on the Draft BAR. The Department has reviewed the Draft BAR with associated Environmental Management Programme ("EMPr") dated May 2025 and other documents that were available for download from the website of the environmental assessment practitioner and offers the following comments below.
- 3. According to the Draft BAR, the proposed mining area will be accessed via an existing farm road that will be upgraded and maintained for the duration of mining activities. It is understood that the same access road will also be used for the adjacent dolerite mine located on a portion of the Remaining Portion of the Farm Rhenosterkop No.115. A general authorisation for section 21(c) and (i) water uses in terms of the National Water Act, 1998 (Act No. 36 of 1998) was issued to Otter Mist Trading 1057 (Pty) Ltd. to, inter alia, upgrade the existing access road for the Rhenosterkop dolerite quarry river crossings.
- 3.1. Has an agreement has been reached between the applicant and Otter Mist Trading 1057 (Pty) Ltd to use the upgraded access road?
- 3.2. Will the access road be rehabilitated and if yes, by whom? The Draft BAR states that "the access road will be upgraded and extended and will be rehabilitated as part of the final reinstatement", but then also that "the access road will remain intact to be used by the landowner." The Rehabilitation and



Closure Plan dated May 2025 (Appendix L) states that "the road will be upgraded and extended as the open cast mining progress and will be rehabilitated as part of the final reinstatement of the area". Clarification is required on the future of the upgraded access road.

- 4. The Site Sensitivity Verification and Agricultural Compliance Statement compiled by SoilZA dated 29 April 2025 recommended that mining should be undertaken to a maximum depth of 3m. Whilst this recommendation was included in the Draft BAR, it does not appear to be included in the EMPr. Please ensure that this recommendation is included in the EMPr.
- 5. The Freshwater Ecological Impact Assessment prepared by The Biodiversity Company dated 6 May 2025 refers.
- 5.1. Section 3.2.1 of the Assessment refers to the Western Cape Biodiversity Spatial Plan ("WCBSP") that was updated in 2017. Please be advised that the most recent WCBSP is the 2023 WCBSP that was adopted on 13 December 2024.
- 5.2. Figure 11 of the Draft BAR, Appendix D, and various figures in the Freshwater Ecological Impact Assessment (e.g. Figure 3-18) show the proposed mining area in relation to a drainage line that bisects the mining area to the north-east. Potential impacts to a water resource and impacts on water quality associated with the drainage line were however not identified in the Draft BAR and EMPr. Table 3-8 of the Freshwater Ecological Impact Assessment identified a buffer of 15m for drainage lines and 30m for the Platdoring River. Although not indicated in section 5 (mitigation measures) of the specialist assessment, should it not be included in the EMPr that a 15m buffer should be maintained between mining activities and the drainage line?
- 6. In terms of terrestrial biodiversity, a letter of confirmation from EcoFloristix Specialist Botanical Surveys dated 31 March 2025 was included as Appendix M2. Said letter referred to the Terrestrial Biodiversity Impact Assessment compiled by die terrestrial biodiversity specialist dated 22 March 2023, prepared for the dolerite mining permit application on the same property. Since this is a new application undertaken by a new applicant, the 2023 Terrestrial Biodiversity Impact Assessment should have been included as an appendix as it cannot be assumed that all interested and affected parties would have a copy of the assessment.
- 7. It appears that approval is also sought for the mining of gravel, as per page 27 of the Draft BAR: "Should the MP be issued, and the mining of gravel be allowed..." Should this be the case, then the description of the project proposal should be amended to also include the mining of gravel.
- 8. Please note that the site activities map (Appendix C) does not appear to indicate the screening and stockpiling area.
- 9. General comments:
- 9.1. Correct the reference "Error! Bookmark not defined" in the Rehabilitation and Closure Plan.
- 9.2. Review inconsistencies regarding the height of soil stockpiles: reference is made to the height of stockpiles not exceeding 2m, but also that topsoil heaps may not exceed 1.5m.

10. Please note that the comments and recommendations do not pre-empt the outcome of the application. No information provided, views expressed and/or comments made by the Department should in any way be regarded as an indication or confirmation that additional information or documents will not be requested; or of the outcome of the application submitted to the competent authority.

11. The holder of the mining permit and environmental authorisation is reminded of its "duty of care" prescribed in section 28 of the National Environmental Management Act, 1998 (Act No. 107 of 1998) which states that "Every person who causes, has caused or may cause significant pollution or degradation of the environment must take reasonable measures to prevent such pollution or degradation from occurring, continuing or recurring, or, in so far as such harm to the environment is authorised by law or cannot reasonably be avoided or stopped, to minimise and rectify such pollution or degradation of the environment".

The Department reserves the right to revise initial comments and request further information based on any or new information received.

Yours sincerely

Thea Jordan Date: 2025.06.20 12:11:29

**PP HEAD OF DEPARTMENT** 

DEPARTMENT OF ENVIRONMENTAL AFFAIRS AND DEVELOPMENT PLANNING

Letter signed by:

Thea Jordan Date: 20 June 2025

Director: Development Facilitation

From: Greenmined Comments

Sent: Friday, 27 June 2025 13:50

To: Thea Jordan; Adri La Meyer

Cc: Murchellin Saal

**Subject:** RE: Comments on the Draft BAR for a mining permit on a portion of the remaining

portion of the Farm Rhenosterkop No. 155, Beaufort West (WC

30/5/1/3/2/10361MP)

Attachments: DEADP GE Response - CZ sand mine.pdf; 1. Agreement between Ottermist and CZ

Sand mine - access road.jpg; 2. TBC\_Aquatic\_Rhenosterkop Sand Mine\_Submit24062025.pdf; 3. Rhenosterkop Site Activities New.pdf

Good afternoon,

Please find attached Greenmined's response on comments received.

We trust you find this in good order.

Warm regards.

Kind Regards/Vriendelike Groete Anel Olivier



Tel: 021 851 2673
Cell: 067 417 2654
Fax: 086 546 0579
www.greenmined.com

106 Baker Square, Paardevlei

De Beers Avenue Somerset West 7130

Suite 62, Private Bag x15 Somerset West, 7129

"the goal isn't to live forever, it is to protect a planet that will"

From: Thea Jordan <Thea.Jordan@westerncape.gov.za>

Sent: Friday, 20 June 2025 12:12

To: Greenmined Comments < comments@greenmined.co.za>; Murchellin Saal < Murchellin.S@greenmined.co.za>

Cc: Adri La Meyer <Adri.LaMeyer@westerncape.gov.za>

Subject: RE: Comments on the Draft BAR for a mining permit on a portion of the remaining portion of the Farm

Rhenosterkop No. 155, Beaufort West (WC 30/5/1/3/2/10361MP)

Dear EAP,

Your request for comment refers.

Please find attached this Department's comment in the above regard.

Yours faithfully

Thea Jordan Pr. Pl. (A/1237/2002)

**Director: Development Facilitation** 

From: Microsoft Outlook

<MicrosoftExchange329e71ec88ae4615bbc36ab6ce41109e@rbx.raubex.com>

**To:** Thea Jordan; Adri La Meyer **Sent:** Friday, 27 June 2025 13:50

**Subject:** Relayed: RE: Comments on the Draft BAR for a mining permit on a portion of the

remaining portion of the Farm Rhenosterkop No. 155, Beaufort West (WC

30/5/1/3/2/10361MP)

## Delivery to these recipients or groups is complete, but no delivery notification was sent by the destination server:

Thea Jordan (Thea.Jordan@westerncape.gov.za)

Adri La Meyer (adri.lameyer@westerncape.gov.za)

Subject: RE: Comments on the Draft BAR for a mining permit on a portion of the remaining portion of the Farm Rhenosterkop No. 155, Beaufort West (WC 30/5/1/3/2/10361MP)



RE: Comments on the Draft BAR ...



Reference No: 30/5/1/3/2/10361 MP

Department of Environmental Affairs and Development Planning

11th Floor.

1 Dorp Street,

Cape Town,

8001

Adri.LaMeyer@westerncape.gov.za

27 June 2025

Attention: Directorate: Development Management (Region 3) - Mr. Steve Kleinhans

Director: Development Facilitation Thea Jordan

Dear Madams /Sirs

RE: COMMENTS ON THE DRAFT BASIC ASSESSMENT REPORT WITH RESPECT TO THE MINING PERMIT APPLICATION ON A PORTION OF THE REMAINING PORTION OF THE FARM RHENOSTERKOP NO. 155, BEAUFORT WEST (DMRE REF: WC 30/5/1/3/2/10361 MP).

The above matter as well as letter received from you dated 20 June 2025 refers. Please see responses to your comments listed below:

- 1. The email notification of 16 March 2025 informing the Department of the availability of the Draft Basic Assessment Report ("BAR") for comments refers.
- 2. The Department apologises for the delay in submitting its comments on the Draft BAR. The Department has reviewed the Draft BAR with associated Environmental Management Programme ("EMPr") dated May 2025 and other documents that were available for download from the website of the environmental assessment practitioner and offers the following comments below.
- 3. According to the Draft BAR, the proposed mining area will be accessed via an existing farm road that will be upgraded and maintained for the duration of mining activities. It is understood that the same access road will also be used for the adjacent dolerite mine located on a portion of the Remaining Portion of the Farm Rhenosterkop No.155. A general authorisation for section 21(c) and (i) water uses

the goal isn't to live forever, it is to protect a planet that will



in terms of the National Water Act, 1998 (Act No. 36 of 1998) was issued to Otter Mist Trading 1057 (Pty) Ltd. to, inter alia, upgrade the existing access road for the Rhenosterkop dolerite quarry river crossings.

- 3.1. Has an agreement has been reached between the applicant and Otter Mist Trading 1057 (Pty) Ltd to use the upgraded access road?
- Comment noted. Yes, it can be confirmed that an agreement between the applicant and Otter Mist Trading 1057 (Pty) Ltd for the use of the upgraded access road is being formalised. The access will be shared in accordance with the existing authorisation. Refer to Appendix A hereto attached.
  - 3.2. Will the access road be rehabilitated and if yes, by whom? The Draft BAR states that "the access road will be upgraded and extended and will be rehabilitated as part of the final reinstatement", but then also that "the access road will remain intact to be used by the landowner." The Rehabilitation and Closure Plan dated May 2025 (Appendix L) states that "the road will be upgraded and extended as the open cast mining progress and will be rehabilitated as part of the final reinstatement of the area". Clarification is required on the future of the upgraded access road. Refer to Appendix A hereto attached.
- Comment noted, the road will be upgraded and maintained during operations. Upon closure, the road will remain intact for use by the landowner. As per the Rehabilitation and Closure Plan, the road's rehabilitation will be limited to areas where reinstatement is applicable. The rehabilitation of the road will be shared between the current sand mine applicant CZ Sand Mine and Otter Mist Trading 1025 (Pty) Ltd.
- 4. The Site Sensitivity Verification and Agricultural Compliance Statement compiled by SoilZA dated 29 April 2025 recommended that mining should be undertaken to a maximum depth of 3m. Whilst this recommendation was included in the Draft BAR, it does not appear to be included in the EMPr. Please ensure that this recommendation is included in the EMPr.
  - Comment noted The EMPr has been updated to reflect the 3m maximum mining depth as recommended by SoilZA (29 April 2025), in alignment with the Draft BAR.
- 5. The Freshwater Ecological Impact Assessment prepared by The Biodiversity Company dated 6 May 2025 refers.
  - 5.1. Section 3.2.1 of the Assessment refers to the Western Cape Biodiversity Spatial Plan ("WCBSP") that was updated in 2017. Please be advised that the most recent WCBSP is the 2023 WCBSP that was



adopted on 13 December 2024.

- Comment noted. The Freshwater Ecological Impact Assessment is now updated with minimal changes to the description and map in section 3.1.2.
  - 5.2. Figure 11 of the Draft BAR, Appendix D, and various figures in the Freshwater Ecological Impact Assessment (e.g. Figure 3-18) show the proposed mining area in relation to a drainage line that bisects the mining area to the north-east. Potential impacts to a water resource and impacts on water quality associated with the drainage line were however not identified in the Draft BAR and EMPr. Table 3-8 of the Freshwater Ecological Impact Assessment identified a buffer of 15m for drainage lines and 30m for the Platdoring River. Although not indicated in section 5 (mitigation measures) of the specialist assessment, should it not be included in the EMPr that a 15m buffer should be maintained between mining activities and the drainage line?
- Comment noted, The EMPr has been revised to include the recommended 15m buffer from the drainage line and 30m from the Platdoring River, as identified in Table 3-8 of the Freshwater Assessment.
- 6. Terms of terrestrial biodiversity, a letter of confirmation from EcoFloristix Specialist Botanical Surveys dated 31 March 2025 was included as Appendix M2. Said letter referred to the Terrestrial Biodiversity.
  - Impact Assessment compiled by terrestrial biodiversity specialist dated 22 March 2023, prepared for the dolerite mining permit application on the same property. Since this is a new application undertaken by a new applicant, the 2023 Terrestrial Biodiversity Impact Assessment should have been included as an appendix as it cannot be assumed that all interested and affected parties would have a copy of the assessment.
- Comment noted, the 2023 Terrestrial Biodiversity Impact Assessment was included as part of the public participation process. As confirmed in the motivation letter by specialist Jan Hendrik Keet, the study conducted for the dolerite mine covered the extent of the area now subject to the sand mining permit application and is therefore considered adequate for use in this application.
- 7. It appears that approval is also sought for the mining of gravel, as per page 27 of the Draft BAR: "Should the MP be issued, and the mining of gravel be allowed..." Should this be the case, then the description of the project proposal should be amended to also include the mining of gravel.



- Comment noted, the description was amended to sand mine as per the description of project proposal.
- 8. Please note that the site activities map (Appendix C) does not appear to indicate the screening and stockpiling area.
  - Comment noted, the Site Activities Map has been updated and included is hereto included.
- 9. General comments:
  - 9.1. Correct the reference "Error! Bookmark not defined" in the Rehabilitation and Closure Plan.
    - Comment noted, bookmark errors are corrected in the Final Basic Assessment Report.
  - 9.2. Review inconsistencies regarding the height of soil stockpiles: reference is made to the height of stockpiles not exceeding 2m, but also that topsoil heaps may not exceed 1.5m.
    - Comment noted, stockpiles amended to 1.5m Final Basic Assessment Report.
- 10. Please note that the comments and recommendations do not pre-empt the outcome of the application. No information provided, views expressed and/or comments made by the Department should in any way be regarded as an indication or confirmation that additional information or documents will not be requested; or of the outcome of the application submitted to the competent authority.
- 11. The holder of the mining permit and environmental authorisation is reminded of its "duty of care" prescribed in section 28 of the National Environmental Management Act, 1998 (Act No. 107 of 1998) which states that "Every person who causes, has caused or may cause significant pollution or degradation of the environment must take reasonable measures to prevent such pollution or degradation from occurring, continuing or recurring, or, in so far as such harm to the environment is authorised by law or cannot reasonably be avoided or stopped, to minimise and rectify such pollution or degradation of the environment".

We thank you for taking part in the public participation process as well as your valuable contribution in providing comments. All comments received for you as well as our response will be incorporated in the Final Basic Assessment Report to be submitted to DMRE for their consideration.



We trust you will find this in order. Please do not hesitate to contact us in the event of any uncertainties.

Kind Regards,
Murchellin Saal
Greenmined Environmental
murchellin.s@greenmined.co.za



# APPENDIX A AGREEMENT BETWEEN CZ SAND MINE AND OTTERMIST TRADING 1057 (PTY) LTD.



#### CZ Sand Mine (PTY) Ltd Application





#### Good morning Murchellin

As per your e-mail enquiry on the application of CZ Sand Mine (PTY) Ltd, and comments received from DEADP, the following.

Otter Mist Trading 1057 (PTY) Ltd t/a Rhenosterkop Quarry (dolerite mining) and CZ Sand Mine (PTY) Ltd (sand mining), there is an agreement in place between the two entities regarding the use and upkeep of the upgraded access road leading to both the operations, that is in very close proximity of each other.

#### Thanking you



Best Regards

Johan Marais RHENOSTERKOP QUARRY BEAUFORT WEST

Mobile: 083 450 5906

Email: johan@rhenosterkopquarry.co.za

Address: 9907 Stokery Road, Wellington, Western Cape



## APPENDIX B THE FRESHWATER ECOLOGICAL IMPACT ASSESSMENT

(AMENDED IS NOW UPDATED WITH MINIMAL CHANGES TO THE DESCRIPTION AND MAP IN SECTION 3.1.2.)





## FRESHWATER ECOLOGICAL IMPACT ASSESSMENT FOR THE PROPOSED RHENOSTERKOP SAND MINING RIGHT APPLICATION

## Beaufort West, Western Cape Province, South Africa

24/06/2025

#### Prepared by:

The Biodiversity Company

Cell: +27 81 319 1225

Fax: +27 86 527 1965

info@thebiodiversitycompany.com

www.thebiodiversitycompany.com



i

Report Name	FRESHWATER ECOLOGICAL IMPACT RHENOSTERKOP SAND MINING RIGHT APPL	ASSESSMENT FOR THE PROPOSED ICATION
Specialist Theme	Aquatic Biodiversity Theme	
Project Reference	Rhenosterkop Sand Mining, Western Cape Province	
Report Version	24/06/2025	Version: Final
Environmental Assessment Practitioner	South ined	
Fieldwork	Khethokuhle Hlatshwayo (SACNASP 124579)	Klasyde
- · · · · ·	Charles de Beer (SACNASP 168416)	L
Report Writer	Chelsea Withfield (MSc.Env.Sci)	lando
Reviewer	Prasheen Singh (SACNASP 116822)	
Declaration	The Biodiversity Company and its associates operate as independent consultants under the auspice of the South African Council for Natural Scientific Professions. We declare that we have no affiliation with or vested financial interests in the proponent, other than for work performed under the Environmental Impact Assessment Regulations, 2017. We have no conflicting interests in the undertaking of this activity and have no interests in secondary developments resulting from the authorisation of this project. We have no vested interest in the project, other than to provide a professional service within the constraints of the project (timing, time and budget) based on the principles of science.	



#### **Abbreviations**

Abbreviation	Definition
ASPT	Average Score per Recorded Taxon
СВА	Critical Biodiversity Area
DO	Dissolved Oxygen
DWS	Department of Water and Sanitation
EA	Environmental Authorisation
ECO	Environmental Control Officer
El	Ecological Importance
EIA	Environmental Impact Assessment
EIS	Ecological Importance and Sensitivity
EMP	Environmental Management Plan
EN	Endangered
ESA	Ecological Support Area
ETS	Ecosystem threat status
IHI	Index of Habitat Integrity
IUCN	International Union for Conservation of Nature
LC	Least Concerned
MASL	Meters Above Sea Level
NEMA	The National Environmental Management Act
NFEPA (FEPA)	National Freshwater Ecosystem Priority Areas
NT	Near Threatened
NWA	National Water Act
NWBEST	National Web-Based Environmental Screening Tool
PAOI	Project Area Of Influence
PES	Present Ecological State
RQO's	Resource Quality Objectives
SAIIAE	South African Inventory of Inland Aquatic Ecosystems
SANBI	South African National Biodiversity Institute
SASS5	South African Scoring System version 5
SCC	Species of Conservation Concern
SQR	Sub Quaternary Reach
TBC	The Biodiversity Company
TWQR	Target Water Quality Range
VU	Vulnerable
WMA	Water Management Area

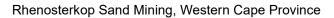


#### **Table of Contents**

1	Introduction	8
1.1	Background	8
1.2	Project Description	9
1.3	Assessment Scope of Work	10
1.4	Assumptions and Limitations	10
1.5	Key Legislative Requirements	10
1.6	National Water Act (NWA, 1998)	11
1.7	National Environmental Management Act (NEMA, 1998)	12
1.8	Legislative Framework	12
2	Fieldwork	14
3	Results & Discussion	14
3.1	Desktop Dataset Assessment - Ecologically Important Landscape Features	14
3.1.1	Strategic Water Source Areas	14
3.1.2	Conservation Plan	15
3.1.3	The National Biodiversity Assessment	16
3.1.4	Aquatic Ecosystem Threat Status	17
3.1.5	Aquatic Ecosystem Protection Level	18
3.1.6	Protected Areas	19
3.1.7	National Freshwater Ecosystem Priority Area Status	20
3.1.8	Freshwater Ecology	21
3.2	Survey Results	23
3.2.1	Investigation Sites	23
3.2.2	Water Quality	29
3.2.3	Index of Habitat Integrity	29
3.2.4	Aquatic Macroinvertrebrates	30
3.2.5	Fish Community Structure	30
3.2.6	Present Ecological Status	31
3.3	Riparian Delineations and Buffer Requirements	31
3.3.1	Southern Karoo Riviere	32
3.3.2	Gamka Karoo	32
3.3.3	Buffer Requirements and Development Setbacks	34
3.3.4	Regulation Zones	35



3.4	Site Sensitivity Verification	37
3.4.1	Ecological Sensitivity	37
4	Risk and Impact Assessment	39
4.1	Current Impacts on Freshwater Biodiversity	39
4.2	Alternatives Considered	39
4.2.1	Site Alternative 1:	39
4.2.2	Site Alternative 2:	39
4.3	Loss of Irreplaceable Resources	40
4.4	Quantitative Risk and Impact Assessment	40
4.4.1	Potential Anticipated Impacts	41
4.5	Unplanned Events	42
4.6	Cumulative Impact	42
5	Mitigation Measures	43
5.1.1	General	43
5.1.2	Operation of Vehicles, Heavy Machinery and Equipment	44
5.1.3	Water Quality Impairment	45
5.1.4	Erosion and Sedimentation	45
5.1.5	Vegetation	46
5.1.6	Construction of quarrying	46
5.1.7	Decommissioning of Quarry	47
6	Recommendations	47
7	Conclusion	48
7.1	Baseline Ecology	48
7.2	Impact Statement	48
7.3	Specialist Opinion	49
8	References	50
9	Appendices	53
9.1	Appendix A: Methodology	53
9.1.1	Desktop Spatial Assessment	53
9.1.2	Desktop Dataset Assessment	53
9.1.3	Water Quality	54
9.1.4	Habitat Assessments	54
9.1.5	Riparian Delineation	56





9.1.6	Aquatic Macroinvertebrate Assessment	57
9.1.7	Fish Community Assessment	58
9.1.8	Present Ecological Status	58
9.1.9	Buffer Requirements	59
9.1.10	Site Sensitivity Verification	59
9.2	Appendix B: Risk and Impact Assessment	60
9.3	Appendix C – Specialist Declaration of Independence	61
9.4	Appendix D – Specialist CVs	63



#### **List of Tables**

Table 1-1	A list of key legislative requirements	10
Table 1-2	Aquatic Biodiversity Specialist Assessment information requirements as per the protocol, including the location of the information within this report.	
Table 3-1	Summary of the relevance of the proposed project to ecologically important lar features	•
Table 3-2	PES of systems and the SQR associated with the project (DWS, 2014)	21
Table 3-3	Photos and coordinates for the sites sampled (March 2023)	25
Table 3-4	Results for the Instream Habitat Integrity assessment for the associated reache watercourses (March 2023)	
Table 3-5	Intolerance rating and sensitivity of fish species	31
Table 3-6	Summary of the expected fish species and sensitivity for the project area (Marc	,
Table 3-7	Present Ecological Status	31
Table 3-8	Post-mitigation buffer requirement	35
Table 3-9	The legislated zones of regulation	35
Table 4-1	Summative results of the DWS Risk Assessment Matrix compiled by Prashee (Pr. Sci. Nat. 116822)	_
Table 4-2	Unplanned Events, Risks and their Management Measures	42
Table 4-3	Cumulative impact assessment for the development	42
Table 9-1	Criteria used in the assessment of habitat integrity (Kleynhans, 1996)	54
Table 9-2	Descriptions used for the Ratings of the Various Habitat Criteria	55
Table 9-3	Criteria and weights used for the assessment of habitat integrity and habitat (from Kleynhans, 1996)	
Table 9-4	Intermediate habitat integrity categories (From Kleynhans, 1996)	56
Table 9-5	Biological Bands / Ecological categories for interpreting SASS data (adapt Dallas, 2007)	
Table 9-6	Intolerance rating and sensitivity of fish species	58
Table 9-7	Present Ecological State (PES) Categories	59
Table 9-8	Significance ratings matrix	60



#### **List of Figures**

Figure 1-1	Locality map illustrating the project area in relation to the general setting
Figure 3-1	Map illustrating the Strategic Water Source Areas in relation to the project area 15
Figure 3-3	Map illustrating the conservation plan in relation to the project area16
Figure 3-4	Illustration of wetlands and rivers within the project area(NBA, 2018)17
Figure 3-5	The project area in relation to the threat status of aquatic ecosystems, SAIIAE dataset (NBA, 2018)
Figure 3-6	The project area in relation to the protection level of aquatic ecosystems, SAIIAE datase (NBA, 2018). The project area in relation to Protected Areas in South Africa
Figure 3-7	The project area in relation to Protected Areas in South Africa
Figure 3-8	Illustration of NFEPAs and SAIIAE wetlands in relation to the project area21
Figure 3-9	Catchment map illustrating the project area in relation to the quaternary catchment22
Figure 3-10	Project area in relation to the Level 1 and Level 2 Ecoregions23
Figure 3-11	Project area in relation to the Water Management Areas (WMA)23
Figure 3-12	Location of the North-western aquatic sampling sites
Figure 3-13	Location of the South-eastern aquatic sampling sites
Figure 3-14	Illustration of instream impoundment within the Platdoring River (GoogleEarth, 2024)30
Figure 3-15	The study area showing the vegetation type based on the Vegetation Map of South Africa, Lesotho & Swaziland (BGIS, 2018)
Figure 3-16	Watercourses and their assigned ecological protection buffers and ZoR with the PAO
Figure 3-17	Aquatic Biodiversity Theme Sensitivity for the PAOI
Figure 3-18	Specialist aquatic delineated sensitivity for the PAOI
Figure 4-1	The mitigation hierarchy as described by the DEA (2013)
Figure 9-1	Riparian Habitat Delineations (DWAF, 2005)57



#### 1 Introduction

#### 1.1 Background

The Biodiversity Company was appointed to conduct a freshwater ecological assessment for Environmental Authorisation (EA) and a mining permit to mine sand on a portion of the remaining portion of the Farm Rhenosterkop no 155, Registration Division of Beaufort West, Western Cape Province (hereafter referred to as the "*Project Area*") (Figure 1-1).

This assessment was conducted in accordance with the amendments to the Environmental Impact Assessment Regulations (2014) (amended by GNR 326, 7 April 2017 and GNR. 517, 11 June 2021) of the National Environmental Management Act, 1998 (Act No. 107 of 1998) (NEMA). The approach has taken cognisance of the recently published Government Notices (GN) 320 (20 March 2020) and GN 1150 (30 October 2020) in terms of NEMA, dated 20 March and 30 October 2020: "Procedures for the Assessment and Minimum Criteria for Reporting on Identified Environmental Themes in terms of Sections 24(5)(a) and (h) and 44 of the National Environmental Management Act, 1998, when applying for Environmental Authorisation" (Reporting Criteria).

This assessment has been completed in accordance with the requirements of the published General Notice (GN) 4167 by the Department of Water and Sanitation (DWS) (previously GN 509 of 2016 and GN 3139 of 2023). The said notice was published in the Government Gazette (no. 49833) under Section 39 of the National Water Act (Act no. 36 of 1998) in December 2023, for a Water Use Licence (WUL) in terms of Section 21(c) & (i) water uses. The GN 4167 process provides an allowance to apply for a WUL for Section 21(c) & (i) under a General Authorisation (GA), as opposed to a full Water Use Licence Application (WULA). A water use (or potential) qualifies for a GA under GN 4167 when the proposed water use/activity is subjected to analysis using the DWS Risk Assessment Matrix (RAM), provided the identified risks are all considered low risk and/or the applicant is listed under Appendix D1 or Appendix D2 of the same notice. This assessment will implement the RAM and provide a specialist opinion on the appropriate water use authorisation.

The purpose of the specialist assessment is to provide relevant input into the EA process and provide a report for the activities associated with the project. This report, after taking into consideration the findings and recommendations provided by the specialist herein, should inform and guide the Environmental Assessment Practitioner (EAP) and regulatory authorities, enabling informed decision-making with regard to the ecological viability of the proposed development and related activities.



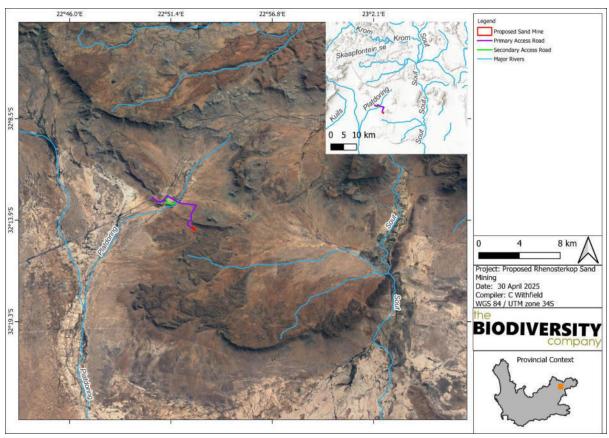


Figure 1-1 Locality map illustrating the project area in relation to the general setting.

#### 1.2 Project Description

The Applicant, Sand Mine (Pty) Ltd, applied for environmental authorisation (EA) and a mining permit to mine sand on a portion of the remaining portion of the Farm Rhenosterkop no 155, Registration Division of Beaufort West, Western Cape province.

The proposed mining area is approximately 5 ha in extent and will be developed over an undisturbed and inactive area of the farm. The applicant, intents to obtain material from the area for at least 2 years with a possible 3-year extension. The proposed sand mine will appoint ±6 employees, and due to the small scale of the operation no infrastructure, other than a chemical toilet, must be established within the mining footprint. The proposed mining area will be reached via an existing farm road that will be upgraded and maintained for the duration of the operational phase.

The sand extracted from the sand mine will be used for the construction industry in the surrounding area. The proposed sand mine will contribute to the upgrading / maintenance of road infrastructure, renewable energy projects and building contracts in and around the Beaufort West area.

The proposed operation is representative of the small-scale mining industry where the mineral (sand) is loaded with a Front-End-Loader (FEL) directly from the mining footprint area to the stockpile area, following standard practices in the small-scale mining sector. If necessary, the sand will be screened before being stockpiled. Once ready for distribution, a front-end loader will load the sand onto trucks for delivery to customers. No washing of sand will be required. All mining related activities will be contained within the limits of the authorized mining permit.

The proposed project triggers listed activities in terms of the National Environmental Management Act, 1998 (Act 107 of 1998) and the Environmental Impact Assessment Regulations 2014 (as amended 2017) and therefore requires an environmental impact assessment (basic assessment process) that assess project specific environmental impacts and alternatives, consider public input, and propose



mitigation measures, to ultimately culminate in an environmental management programme that informs the competent authority (Department of Mineral Resources and Energy) when considering the environmental authorisation.

#### 1.3 Assessment Scope of Work

The following tasks were completed in fulfilment of the terms of reference for this assessment:

- A desktop assessment of all available and related datasets;
- GIS processing to preliminary identify water accumulation areas;
- The delineation of water resources in accordance with the DWAF (2005) guidelines, whereby the outer edges will be identified; and
- A functional and integrity assessment of the water resources.

#### 1.4 Assumptions and Limitations

The following aspects were considered as limitations:

- It is assumed that the client has provided the specialist with all available data and information surrounding the project at the time of writing and it is assumed that all this information is relevant and accurate, including the extent of the project area;
- No alternatives were provided at the time of the survey and compilation of this report;
- All watercourses associated with the project area were dry at the time of the survey. Therefore, no
  Macroinvertebrate, Ichthyofauna, water quality, IHAS assessment were conducted. The
  assessment was only limited to only an IHI assessment of the habitat present on site;
- A single-season survey was conducted for the respective study, which would constitute a wet season/low flow survey. Thus, temporal trends were not investigated. Despite this it is the specialist's opinion that the findings are conclusive, and no further fieldwork would be required; and
- The GPS used for water resource delineations is accurate to five meters. Therefore, the delineation plotted digitally may be offset by a maximum of five meters to either side.

#### 1.5 Key Legislative Requirements

The legislation, policies and guidelines listed below in Table 1-1 applies to the current project. The list below, although extensive, may not be complete and other legislation, policies and guidelines may apply in addition to those listed below.

Table 1-1 A list of key legislative requirements

Region	Legislation / Guideline	Comment
National	NEMA	Environmental Impact Assessment Regulations. 2014 (GNR 326, 7 April 2017), Appendix 6 requirements
	The National Environmental Management: Biodiversity Act (Act No. 10 of 2004) (NEMBA), Threatened or Protected Species Regulations	The protection of species and ecosystems that warrant protection
	Assessment Protocol (March 2020)	The minimum criteria for reporting.
	Assessment Protocol (October 2020)	Protocol for the specialist assessment and minimum report content requirements.



	NEMWA;	The regulation of waste management to protect the environment.
	NWA	The regulation of water use.
	GN 1003 of GG 43726 of 18 Sept 2020	The regulation and management of alien invasive species
	GN4167 of GG 49833 of 8th Dec 2023	General Authorisations in term of Section 39 of the National Water Act 36 of 1998 for Water Uses as defined in Section 21 (c) and (i)
	GN704 of GG 20119 of 4 <sup>th</sup> June 1999	Regulations on use of water for mining and related activities aimed at the protection of water resources
	Conservation of Agricultural Resources Act, 1983 (Act 43 of 1983) (CARA)	To provide for control over the utilisation of the natural agricultural resources, including the vegetation and the combating of weeds and invader plants.
Provincial	Western Cape Environmental Management Framework (EMF) (2013)  Western Cape Nature Conservation Ordinance (1974 as	This framework guides sustainable development an environmental protection in sensitive areas like the Cap Winelands, coastlines, and wetlands by setting or requirements for environmental impact assessment (EIAs) and zoning.  To manage the protection of fauna and flora within the province, regulate activities like hunting, fishing, an camping, and ensure the conservation of protected area.
Provincial	amended)	and nature reserves.  The Western Cape Biodiversity Act was signed into law i
	Western Cape Biodiversity Act (Act 6 of 2021)	2021. It marks a key milestone in the rationalisation an modernisation of the regulatory framework for biodiversit governance in the Western Cape Province and support alignment with national and international policy an strategic frameworks.

#### 1.6 National Water Act (NWA, 1998)

The DWS is the custodian of South Africa's water resources and therefore assumes public trusteeship of water resources, which includes watercourses, surface water, estuaries, or aquifers. The National Water Act (Act No. 36 of 1998) (NWA) allows for the protection of water resources, which includes:

- The maintenance of the quality of the water resource to the extent that the water resources may be used in an ecologically sustainable way.
- The prevention of the degradation of the water resource.
- The rehabilitation of the water resource.

#### A watercourse means:

- A river or spring.
- A natural channel in which water flows regularly or intermittently.
- A wetland, lake, or dam into which, or from which, water flows.
- Any collection of water which the Minister may, by notice in the Gazette, declare to be a watercourse, and a reference to a watercourse includes, where relevant, its bed and banks.

The NWA recognises that the entire ecosystem and not just the water itself, and any given water resource constitutes the resource and as such needs to be conserved. No activity may therefore take place within a watercourse unless it is authorised by the DWS. Any area within a wetland or riparian zone is therefore excluded from development unless authorisation is obtained from the DWS in terms of Section 21 (c) and (i).



#### 1.7 National Environmental Management Act (NEMA, 1998)

The National Environmental Management Act (NEMA) (Act 107 of 1998) and the associated Regulations as amended in April 2017, state that prior to any development taking place within a wetland or riparian area, an environmental authorisation process needs to be followed. This could follow either the Basic Assessment (EIA) process or the Environmental Impact Assessment (EIA) process depending on the scale of the impact.

# 1.8 Legislative Framework

In line with the protocol for the specialist assessment and minimum report content requirements for environmental impacts on freshwater biodiversity, as per Government Notice 320 published in terms of NEMA, dated 20 March 2020: "Procedures for the Assessment and Minimum Criteria for Reporting on Identified Environmental Themes in terms of Sections 24(5)(a) and (h) and 44 of the National Environmental Management Act, 1998, when applying for Environmental Authorisation" – the following has been assumed:

- An applicant intending to undertake an activity identified in the scope of this protocol on a site identified on the screening tool as being of:
  - o "very high sensitivity" for aquatic biodiversity, must submit an Aquatic Biodiversity Specialist Assessment.

An Aquatic / Freshwater Biodiversity Specialist Assessment Report must contain the information as presented in Table 1-2 below.

Table 1-2 Aquatic Biodiversity Specialist Assessment information requirements as per the relevant protocol, including the location of the information within this report.

Information to be Included (as per GN 320, 20 March 2020)	Report Section
The assessment must be prepared by a specialist registered with the South African Council for Natural Scientific Professionals (SACNASP) with expertise in the field of aquatic sciences	9.3
Contact details of the specialist, their SACNASP registration number, their field of expertise and a curriculum vitae	9.4
A signed statement of independence by the specialist(s)	9.3
The assessment must be undertaken on the preferred site and within the proposed development footprint	3.2.1
A baseline description of the aquatic biodiversity and ecosystems on the site, including: aquatic ecosystem types; presence of aquatic species, and composition of aquatic species communities, their habitat, distribution, and movement patterns.	3
The threat status of the ecosystem and species as identified by the screening tool	3.4.1
An indication of the national and provincial priority status of the aquatic ecosystem, including a description of the criteria or the given status (i.e. if the site includes a wetland or a river freshwater ecosystem priority area or sub-catchment, a strategic water source area, a priority estuary, whether or not they are free-flowing rivers, wetland clusters, a critical production of the province of the provinc	3.1
A description of the ecological importance and sensitivity of the aquatic ecosystem including:  (a) the description (spatially, if possible) of the ecosystem processes that operate in relation to the aquatic ecosystems on and immediately adjacent to the site (e.g., movement of surface and subsurface water, recharge, discharge, sediment transport, etc.); and  (b) the historic ecological condition (reference) as well as the present ecological state of rivers (in-stream, riparian and floodplain habitat), wetlands and/or estuaries in terms of possible changes to the channel and flow regime (surface and groundwater)	3.2.6
The assessment must identify alternative development footprints within the preferred site which would be of a "low" sensitivity as identified by the screening tool and verified through the site sensitivity verification and which were not considered appropriate	-
Related to impacts, a detailed assessment of the potential impacts of the proposed development on the following aspects must be undertaken to answer the following questions:	4



Is the proposed development consistent with maintaining the priority aquatic ecosystem in its current state and according to the stated goal?

Is the proposed development consistent with maintaining the resource quality objectives for the aquatic ecosystems present?

How will the proposed development impact on fixed and dynamic ecological processes that operate within or across the site? This must include:

- (a) impacts on hydrological functioning at a landscape level and across the site which can arise from changes to flood regimes (e.g. suppression of floods, loss of flood attenuation capacity, unseasonal flooding, or destruction of floodplain processes);
- (b) will the proposed development change the sediment regime of the aquatic ecosystem and its sub-catchment (e.g. sand movement, meandering river mouth or estuary, flooding, or sedimentation patterns);
- what will the extent of the modification in relation to the overall aquatic ecosystem be (e.g. at the source, upstream or downstream portion, in the temporary / seasonal / permanent zone of a wetland, in the riparian zone or within the channel of a watercourse, etc.); and

(a)	to what extent will the risks associated with water use and related activities change.	
Hov	w will the proposed development impact on the functioning of the aquatic feature? This must include:	
(a)	base flows (e.g., too little, or too much water in terms of characteristics and requirements of the system);	
(b)	quantity of water including change in the hydrological regime or hydroperiod of the aquatic ecosystem (e.g., seasonal	
	to temporary or permanent; impact of over-abstraction or instream or off stream impoundment of a wetland or river);	
(c)	change in the hydrogeomorphic typing of the aquatic ecosystem (e.g., change from an unchanneled valley-bottom	
	wetland to a channelled valley-bottom wetland);	4
(d)	quality of water (e.g., due to increased sediment load, contamination by chemical and/or organic effluent, and/or	7
	eutrophication);	
(e)	fragmentation (e.g., road or pipeline crossing a wetland) and loss of ecological connectivity (lateral and longitudinal);	
	and	
(f)	the loss or degradation of all or part of any unique or important features associated with or within the aquatic	
	ecosystem (e.g., waterfalls, springs, oxbow lakes, meandering or braided channels, peat soils, etc.)	

How will the proposed development impact on key ecosystems regulating and supporting services especially:

- (a) flood attenuation;
- streamflow regulation; (b)
- (c) sediment trapping;
- (d) phosphate assimilation;

Any conditions to which this statement is subjected

- nitrate assimilation; (e)
- toxicant assimilation;

(g) erosion control; and	
(h) carbon storage? How will the proposed development impact community composition (numbers and density of species) and integrity (condition, viability, predator-prey ratios, dispersal rates, etc.) of the faunal and vegetation communities inhabiting the site?	-
A statement on the duration, date and season of the site inspection and the relevance of the season to the outcome of the assessment	2
The methodology used to undertake the site inspection and the specialist assessment, including equipment and modelling used, where relevant	9.1
A description of the assumptions made any uncertainties or gaps in knowledge or data	1.4
The location of areas not suitable for development, which are to be avoided during construction and operation, where relevant	
Additional environmental impacts expected from the proposed development	-
Any direct, indirect, and cumulative impacts of the proposed development on-site	-
The degree to which impacts and risks can be mitigated	-
The degree to which the impacts and risks can be reversed	-
The degree to which the impacts and risks can cause loss of irreplaceable resources	-
A suitable construction and operational buffer for the aquatic ecosystem, using the accepted methodologies	0
Proposed impact management actions and impact management outcomes for inclusion in the Environmental Management Programme (EMPr)	4 and 4.6
A motivation must be provided if there were development footprints identified as having a "low" aquatic biodiversity sensitivity and that were not considered appropriate	-
A substantiated statement, based on the findings of the specialist assessment, regarding the acceptability or not of the proposed development and if the proposed development should receive approval or not; and	7.3

7.3

4



A signed copy of the assessment must be appended to the Basic Assessment Report or Environmental Impact Assessment Report.

#### 2 Fieldwork

In line with the minimum requirements for aquatic biodiversity surveys a single field survey for the project area was undertaken on the 7<sup>th</sup> of March 2023 (Autumn) to identify the presence and condition of freshwater resources and to delineate their spatial extents. The survey constituted a wet season/high flow assessment. Seasonality is not considered to be a limiting factor to the assessment of which the results are conclusive. After consulting the desktop data and visiting the site, it was noted that no wetlands were indicated by the desktop data nor found within the 500 m PAOI. Therefore, efforts were afforded to a riverine assessment rather than a wetland assessment for this project.

#### 3 Results & Discussion

# 3.1 Desktop Dataset Assessment - Ecologically Important Landscape Features

The following spatial features describe the general area and associated freshwater resources (ecologically important landscape features). This assessment is based on spatial data that are provided by various sources such as the provincial environmental authority and the South African National Biodiversity Institute (SANBI). The desktop analysis and their relevance to this project are summarised in Table 3-1.

Table 3-1 Summary of the relevance of the proposed project to ecologically important landscape features

Desktop Information Considered	Relevance	Reasoning	Section
Strategic Water Source Areas	No	The project area is not located within any SWSAs for groundwater or surface water.	3.1.1
Conservation Plan	Yes	The project area overlaps with Ecological Support Area (ESAs) – ESA 1 and Other Natural Areas (ONA)	3.1.2
National Biodiversity Assessment (NBA)	Yes	The proposed mining area does not traverse any NBA wetlands or rivers, however the access road will cross an NBA river (Platdoring River)	3.1.3
Aquatic Ecosystem Threat Status	Yes	The project area is located along a 'Least Threatened' watercourse.	3.1.4
Aquatic Ecosystem Protection Level	Yes	The project area is located along a 'Poorly Protected' watercourse.	3.1.5
Protected Areas	Yes	No protected areas detected within the project area or immediate downstream reaches. The Steenbokkie Private Nature Reserve is approximately 15 km downstream of the project area.	
National Freshwater Ecosystem Priority Areas (NFEPA)	Yes	The project area (primary and secondary access road) is in proximity to a non-priority NFEPA wetland and NFEPA river.	3.1.7

# 3.1.1 Strategic Water Source Areas

Strategic Water Source Areas (SWSAs) are areas that supply a disproportionate amount of mean annual runoff to a geographical region of interest. The areas supplying  $\geq 50\%$  of South Africa's water supply (which were represented by areas with a mean annual runoff of  $\geq 135$  mm/year) represent national Strategic Water Source Areas (Lotter & Le Maitre, 2021). According to the SWSAs of South Africa, Lesotho and Swaziland, the southern portion project area is not located within a SWSA for surface water (Figure 3-1).



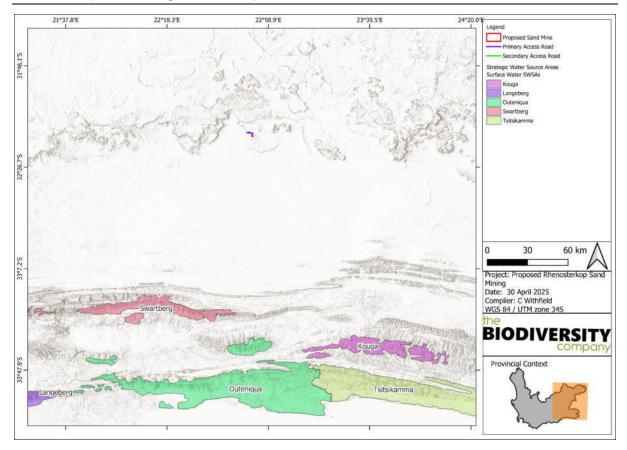


Figure 3-1 Map illustrating the Strategic Water Source Areas in relation to the project area.

#### 3.1.2 Conservation Plan

The Western Cape Biodiversity Spatial Plan (WCBSP) 2023 is the most recent, systematic biodiversity planning product for the Western Cape Province. Developed by CapeNature, it identifies spatial biodiversity priorities critical for sustaining ecosystems and associated services. The WCBSP delineates Critical Biodiversity Areas (CBAs), Ecological Support Areas (ESAs), Other Natural Areas (ONAs), Protected Areas (PAs), and Marine Protected Areas (MPAs), to guide sustainable development and inform land use, environmental assessments, and conservation planning.

CBAs are split into CBA1 (likely natural) and CBA2 (potentially degraded or secondary vegetation), while ESAs are divided into ESA1 (likely functional) and ESA2 (likely severely degraded, requiring restoration). The plan was developed using the Marxan decision-support tool within a QGIS environment, using biodiversity features, ecological infrastructure, and land cover data to identify areas of highest conservation value.

The WCBSP aligns with the Western Cape Biodiversity Act (2021) and provides clear land-use guidelines for each biodiversity category, promoting integration into planning and regulatory processes across the province.

The primary access road will traverse a CBA 1 river, with ONA's and ESA 1 watercourses being traversed by the road options and sand mine.



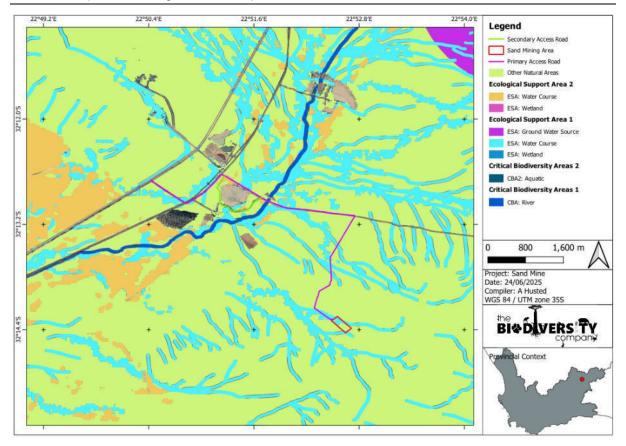


Figure 3-2 Map illustrating the conservation plan in relation to the project area.

## 3.1.3 The National Biodiversity Assessment

The National Biodiversity Assessment (NBA) was completed as a collaboration between the SANBI, the DEA and other stakeholders, including scientists and biodiversity management experts throughout the country over a three-year period (Van Deventer *et al.*, 2019). The purpose of the NBA is to assess the state of South Africa's biodiversity to understand trends over time and inform policy and decision-making across a range of sectors (Van Deventer *et al.*, 2019).

This spatial dataset is part of the South African Inventory of Inland Aquatic Ecosystems (SAIIAE) which was released as part of the NBA (2018). National Wetland Map 5 includes inland wetlands and estuaries, associated with river line data and many other data sets within the South African Inventory of Inland Aquatic Ecosystems (SAIIAE) (2018).

This database does not recognise the presence of any wetlands within the extent of the project area. Only the access road will traverse and NBA river (Platdoring River) (Figure 3-3).



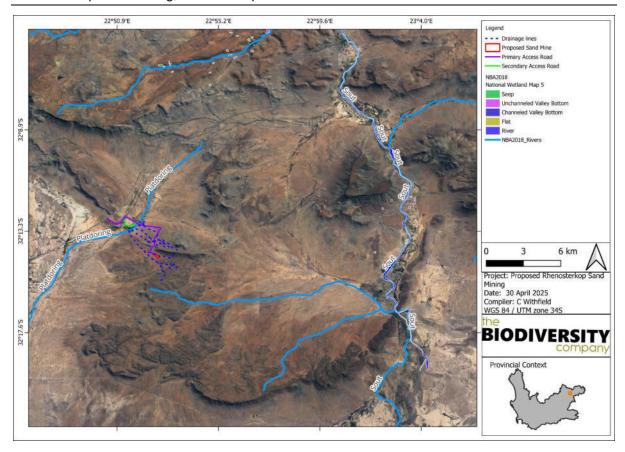


Figure 3-3 Illustration of wetlands and rivers within the project area(NBA, 2018)

# 3.1.4 Aquatic Ecosystem Threat Status

The South African Inventory of Inland Aquatic Ecosystems (SAIIAE) was released with the NBA in 2018. The Ecosystem threat status of river and wetland ecosystem outlines the degree to which the ecosystems are still intact or alternatively losing vital aspects of their structure, function and composition, on which their ability to provide ecosystem services ultimately depends (Van Deventer *et al.*, 2019; Skowno *et al.*, 2019). Ecosystem types are categorised as Critically Endangered (CR), Endangered (EN), Vulnerable (VU) or Least Threatened (LT), based on the proportion of each ecosystem type that remains in a good ecological condition (Skowno *et al.*, 2019).

The Ecosystem Threat Status (ETS) of each river assessed was based on the extent to which the system had been modified from its natural condition (SANBI, 2017). According to the SAIIAE dataset, the project area and surrounding/proximal watercourses are drained by an LT river (Figure 3-4).



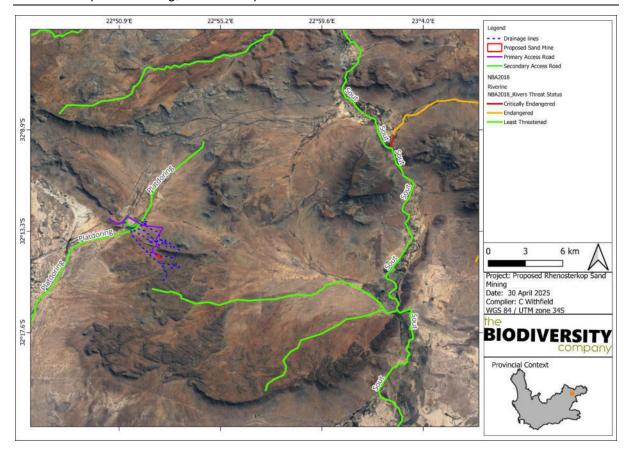


Figure 3-4 The project area in relation to the threat status of aquatic ecosystems, SAIIAE dataset (NBA, 2018).

### 3.1.5 Aquatic Ecosystem Protection Level

Ecosystem protection level tells us whether ecosystems are adequately protected or under-protected. Ecosystem types are categorised as not protected, poorly protected, moderately protected or well protected, based on the proportion of each ecosystem type that occurs within a protected area recognised in the Protected Areas Act (Skowno *et al.*, 2019). The Ecosystem Protection Level (EPL) of each river assessed was based on the extent (expressed as a percentage) to which the system has their biodiversity target located within protected areas and are in a natural or near-natural ecological condition. Rivers in protected areas need to be in good condition (A or B ecological category) to be considered as protected. Well protected rivers have 100% of their extent located within protected areas, while moderately protected and poorly protected river ecosystem types have at least 50% and 5% of their biodiversity target in protected areas, respectively. Not protected rivers are characterised by less than 5% (SANBI, 2022).

The project area was superimposed on the ecosystem protection level map to assess the protection status of aquatic ecosystems associated with the development (Figure 3-5). According to the SAIIAE dataset, the project area and surrounding/proximal watercourses are drained by Poorly Protected system.



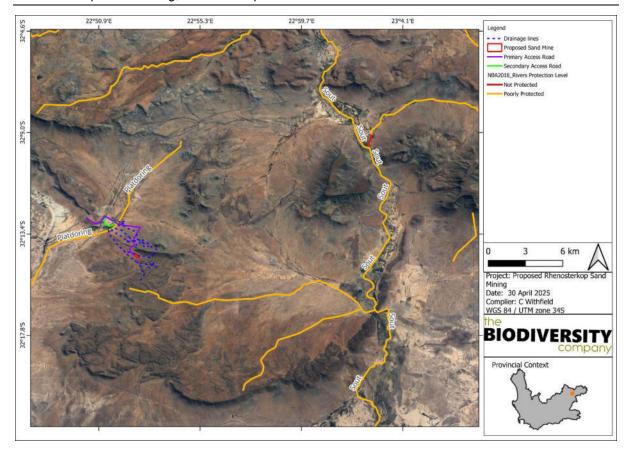


Figure 3-5 The project area in relation to the protection level of aquatic ecosystems, SAIIAE dataset (NBA, 2018). The project area in relation to Protected Areas in South Africa.

#### 3.1.6 Protected Areas

The Department of Environmental Affairs maintains a spatial database of Protected Areas and Conservation Areas. The Protected Areas and Conservation Areas (PACA) Database scheme is used for classifying protected areas (South Africa Protected Areas Database-SAPAD) and conservation areas (South Africa Conservation Areas Database-SACAD) into types and sub-types in South Africa. The definition of protected areas used in these documents follows the definition of a protected area as defined in the National Environmental Management: Protected Areas Act, (Act 57 of 2003). Chapter 2 of the National Environmental Management: Protected Areas Act, 2003 sets out the "System of Protected Areas", which consists of the following kinds of protected areas: Special nature reserves, National parks, Nature reserves, Protected environments (1-4 declared in terms of the National Environmental Management: Protected Areas Act, 2003), World heritage sites declared in terms of the World Heritage Convention Act, Marine protected areas declared in terms of the Marine Living Resources Act, Specially protected forest areas, forest nature reserves, and forest wilderness areas declared in terms of the National Forests Act, 1998 (Act No. 84 of 1998), and Mountain catchment areas declared in terms of the Mountain Catchment Areas Act, 1970 (Act No. 63 of 1970). The types of conservation areas that are currently included in the database include: Biosphere reserves, Ramsar sites, Stewardship agreements (other than nature reserves and protected environments), Botanical gardens, Transfrontier conservation areas, Transfrontier parks, Military conservation areas, and Conservancies.

The National Biodiversity Assessment of 2011 Protected Areas layer was also consulted. The project area is not within, adjacent or proximal to any Protected or Conserved areas. However, the Steenbokkie Private Nature Reserve is approximately 15 km downstream of the project area (Figure 3-6).



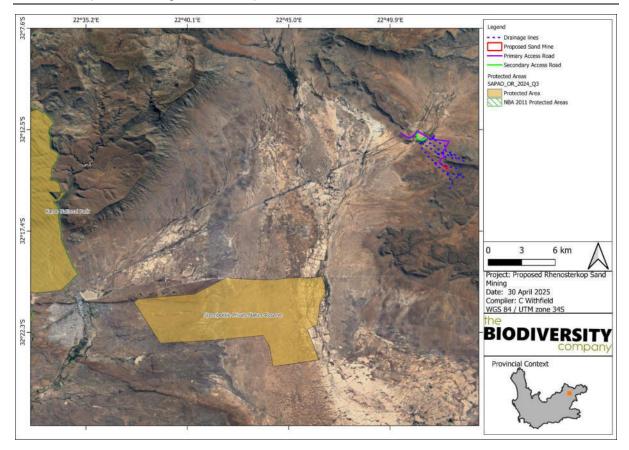


Figure 3-6 The project area in relation to Protected Areas in South Africa.

# 3.1.7 National Freshwater Ecosystem Priority Area Status

The National Freshwater Ecosystem Priority Areas (NFEPA) database forms part of a comprehensive approach to the sustainable and equitable development of South Africa's scarce water resources. This database provides guidance on how many rivers, wetlands and estuaries, and which ones, should remain in a natural or near-natural condition to support the water resource protection goals of the National Water Act (Act 36 of 1998). This directly applies to the National Water Act, which feeds into Catchment Management Strategies, water resource classification, reserve determination, and the setting and monitoring of resource quality objectives (Nel *et al.*, 2011). The NFEPAs are intended to be conservation support tools and envisioned to guide the effective implementation of measures to achieve the National Environment Management Biodiversity Act's biodiversity goals (NEM: BA) (Act 10 of 2004), informing both the listing of threatened freshwater ecosystems and the process of bioregional planning provided for by this Act (Nel *et al.*, 2011).

According to the NFEPA dataset (Figure 3-7), the project area (primary and secondary access road) is in proximity to an unclassified (non-priority) NFEPA wetland and NFEPA river. Therefore, conserving the water quality, riverine and wetland habitat and associated ecological functioning within the project area and associated catchments, will aid in the protection of riverine habitat supporting fish species occurring within the entire catchment and water quality for the aquatic and terrestrial biota downstream of the project area. The catchments in which human activities occur need to be managed to maintain water quality and prevent further degradation of local and downstream water resources in order to contribute to national biodiversity goals and support sustainable use of water resources. According to the NFEPA datasets, there is no FEPA river or FEPA area within the project area (Nel *et al.*, 2011).



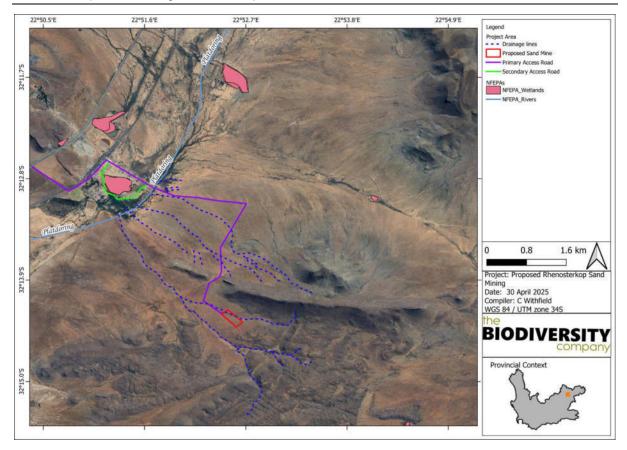


Figure 3-7 Illustration of NFEPAs and SAIIAE wetlands in relation to the project area.

## 3.1.8 Freshwater Ecology

The project area falls within the L11F quaternary catchment (Figure 3-8), the Great Karoo Ecoregion (Figure 3-9), and the Mzimvubu-Tsitsikamma Water Management Area (WMA)(Figure 3-10) (DWS, 2023). Desktop information for the Sub-Quaternary Reaches (SQRs) associated with the project area was obtained from the DWS (2014). The project area falls within L11F-07164 SQR, associated with the Platdoring River. The Present Ecological State (PES), Ecological Importance (EI), and Ecological Sensitivity (ES) for the SQRs are summarised in Table 3-2. The SQR impacts and activities include instream impoundments, sand mining, grazing, erosion and bush encroachment.

Table 3-2 PES of systems and the SQR associated with the project (DWS, 2014)

SQR Importance and Sensitivity	Score
L11F-07164 (Platdoring River)	
Present Ecological Status	Moderately Modified (category C)
Ecological Importance (EI)	High
Ecological Sensitivity (ES)	Moderate



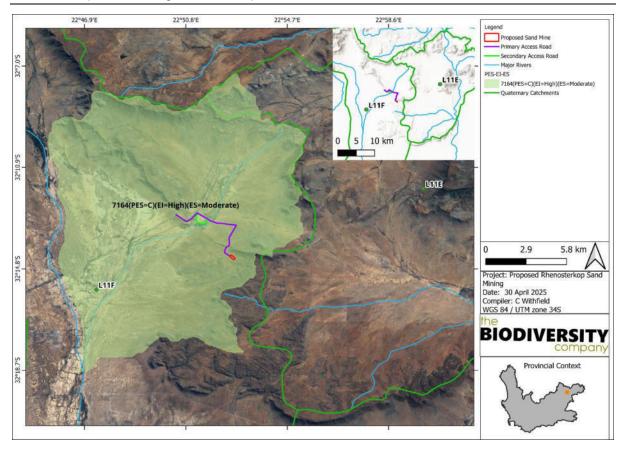


Figure 3-8 Catchment map illustrating the project area in relation to the quaternary catchment.

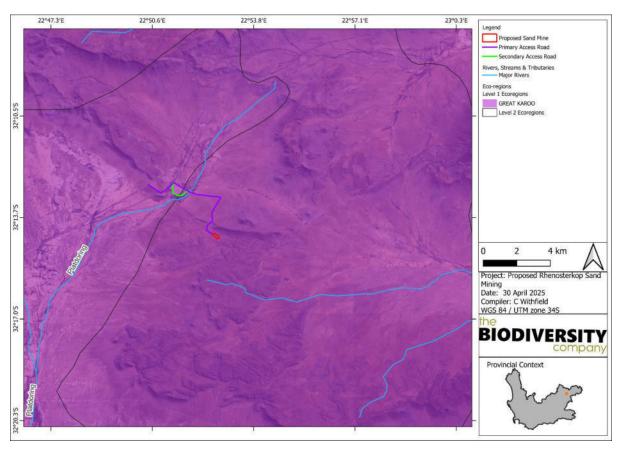




Figure 3-9 Project area in relation to the Level 1 and Level 2 Ecoregions.

Figure 3-10 Project area in relation to the Water Management Areas (WMA)

# 3.2 Survey Results

## 3.2.1 Investigation Sites

Data obtained from a single wet season survey conducted on the 07th of March 2023 in the project area was used. Sampling points (Figure 3-11 - Figure 3-12) were selected for the study area to assess the current state of the associated watercourses. Only watercourses at an appreciable level of risk in relation to the proposed project and related activities were considered for assessment. Site investigations were conducted on systems presenting adequate surface water to conduct biological assessments, and if safe to do so. Photographs and Global Positioning System (GPS) coordinates pertaining to the sites are presented in Table 3-3.



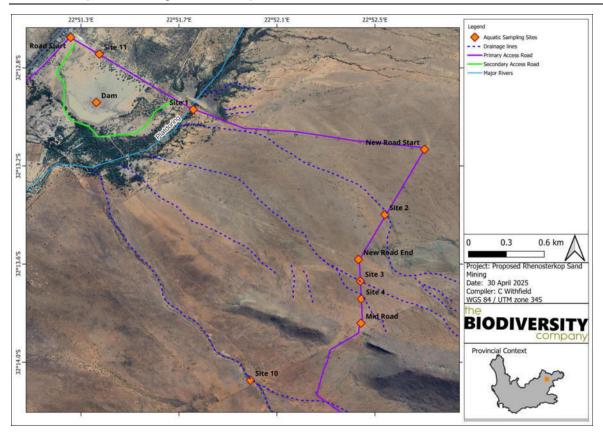


Figure 3-11 Location of the North-western aquatic sampling sites.

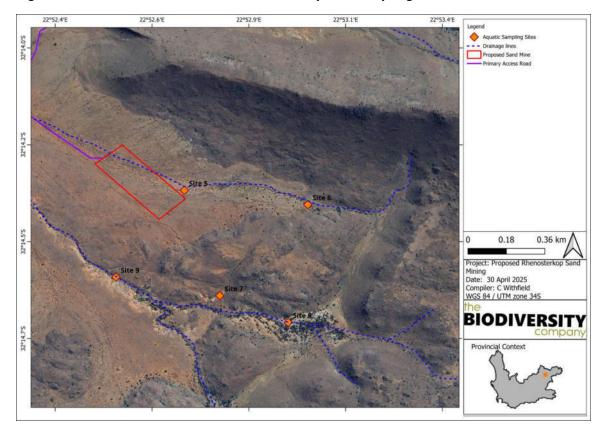
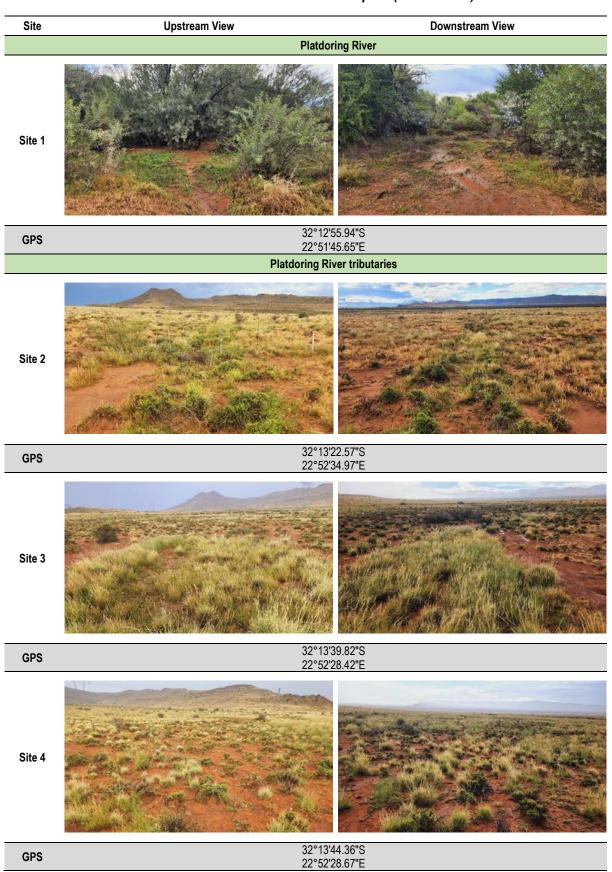



Figure 3-12 Location of the South-eastern aquatic sampling sites.



Table 3-3 Photos and coordinates for the sites sampled (March 2023)









Site **Upstream View Downstream View** Site 9 32°14'33.06"S 22°52'29.53"E **GPS** Site 10 32°14'5.19"S 22°52'0.30"E GPS Site 11 32°12'41.70"S 22°51'21.63"E GPS Other Sites Dam 32°12'54.12"S 22°51'20.85"E GPS



Site **Upstream View Downstream View Road Start** 32°12'37.65"S 22°51'14.45"E **GPS** New Road Start 32°13'6.14"S GPS 22°52'44.80"E **New Road** End 32°13'34.41"S 22°52'27.97"E GPS Mid-Road 32°13'50.86"S 22°52'28.44"E **GPS** 



#### 3.2.2 Water Quality

The *in-situ* results are important to assist in the interpretation of biological results due to the direct influence water quality has on aquatic life forms. No surface water resources were observed at the time of the survey. Thus, *in-situ* water quality measurements could not be done.

## 3.2.3 Index of Habitat Integrity

The condition of the watercourses and associated aquatic biodiversity are largely dependent on the condition and degree of modification of the surrounding catchment. The more intact and natural the catchment is, the greater the watercourse condition and ecosystem functioning, and the more services there will be with an associated high aquatic and terrestrial biodiversity presence. An altered catchment compromises the watercourse condition, ecosystem functioning, and services offered, with deleterious effects depending on the degree and type of catchment modification. The more modified catchment will ultimately have a low ecological value watercourse offering limited services with an absence of key services such as phytoremediation (cleaning of water by vegetation) with the cumulative loss of its original biodiversity with only the most tolerant biota remaining in the most negatively modified catchments. The IHI was completed for selected reaches of the Platdoring River and its tributaries.

The results for the instream and riparian Index of Habitat Integrity (IHI) assessment for the associated watercourse reaches are presented in Table 3-4. IHI was conducted to determine the PES of the system. According to the IHI results, the instream and riparian habitat integrity of the Platdoring River reach was rated as 'Moderately modified' (Class C).

Instream habitat was considered largely intact, however, several impacts were observed on site and from aerial imagery. Modifications to instream habitat are attributed to erosion and channel and banks modification due to low water crossings and livestock activities, resulting in instream sedimentation. Further, over grazing and livestock activities within the terrestrial areas have contributed to instream sedimentation. Small impoundments occur within the upper reaches of the system, resulting in flow modifications.

Table 3-4 Results for the Instream Habitat Integrity assessment for the associated reaches of the watercourses (March 2023)

Instream Criteria	Impact Score
Water abstraction	5
Flow modification	12
Bed modification	13
Channel modification	10
Phys-chem modification	5
Inundation	5
Alien macrophytes	0
Introduced aquatic fauna	0
Rubbish dumping	5
Instream Habitat Integrity Score	70
Instream Habitat Integrity Category	С
Riparian Criteria	Impact Score
Vegetation removal	10
Exotic vegetation	5
Bank erosion	5
Channel modification	7



Water abstraction	5
Inundation	5
Flow modification	5
Phys-chem	0
Riparian Zone Integrity Score	79
Riparian Zone Integrity Category	С

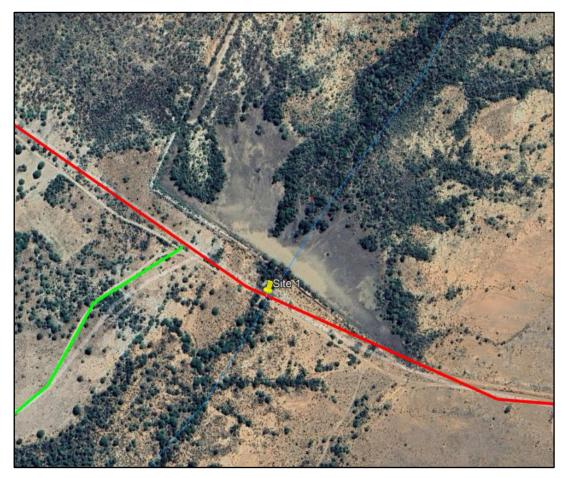


Figure 3-13 Illustration of instream impoundment within the Platdoring River (GoogleEarth, 2024)

# 3.2.4 Aquatic Macroinvertrebrates

## 3.2.4.1 Macroinvertebrates Habitat

The sites were dry during the survey. Therefore, SASS5 could not be done and the macroinvertebrate community was not assessed at the time of the survey.

# 3.2.5 Fish Community Structure

The sites were dry during the survey. Therefore, no ichthyofauna assessment could be done at the time of the survey. An expected fish species list was composed for the system based on habitat preferences and distribution, this list along with the observed species are presented in Table 3-6. The expected fish species list was developed from a literature survey and included sources such as DWS (2014), Kleynhans *et al.* (2007) and Skelton (2001; 2016; 2024). One (1) indigenous fish species was expected to occur in the Platdoring River.



Fish species have different sensitivities to physiochemical and flow modification (Table 3-5) and therefore this was considered for the expected fish species assemblage. This indicated that the expected assemblage is moderately tolerant to changes in flow and physiochemical modification.

Table 3-5 Intolerance rating and sensitivity of fish species

Sensitivity Score	Tolerance/Sensitivity Level
0-1	Highly tolerant = Very low sensitivity
1-2	Tolerant = Low sensitivity
2-3	Moderately tolerant = Moderate sensitivity
3-4	Moderately intolerant = High sensitivity
4-5	Intolerant = Very high sensitivity

Table 3-6 Summary of the expected fish species and sensitivity for the project area (March 2024)

Species	Common name	Sensitivity - Flow	Sensitivity – Phys- Chem	IUCN Status* (IUCN, 2025)
Expected Species				
Enteromius oraniensis	Karoo Chubbyhead Barb	2.30	2.60	LC

LC - Least Concern

# 3.2.6 Present Ecological Status

The PES assessment for the sampled watercourse is based on the collective data collected during the March 2023 survey and the results are provided in Table 3-7. The PES assessment indicated that the Platdoring River was in a class C 'Moderately Modified' state. It should be noted that the PES results represent a single high flow survey. Therefore, these results should be interpreted accordingly.

Table 3-7 Present Ecological Status

Aspect Assessed	Platdoring River Reach
Present Ecological State	С
DEC	В
REC	Improve
DWS Ecostatus (DWS, 2014)	С

## 3.3 Riparian Delineations and Buffer Requirements

The study area is situated within two biomes: Azonal Vegetation and Nama Karoo Biome and (SANBI, 2018). The Azonal vegetation is formed in and around flowing and stagnant freshwater bodies. Habitats with high levels of salt concentration form a highly stressed environment for most plants and often markedly affect the composition of plant communities. Invariably, both waterlogged and salt-laden habitats appear as 'special', deviating strongly from the typical surrounding zonal vegetation. They are of azonal character.

The Nama Karoo Biome is found in the central plateau of the western half of South Africa. The geology underlying the biome is varied, as the distribution of this biome is determined primarily by rainfall. The rain falls in summer and varies between 100 and 520 mm per year. This also determines the predominant soil type - over 80% of the area is covered by a lime-rich, weakly developed soil over rock. Although less than 5% of rain reaches the rivers, the high erodibility of soils poses a major problem where overgrazing occurs (SANBI, 2019).



The dominant vegetation is a grassy, dwarf shrubland. Grasses tend to be more common in depressions and on sandy soils, and less abundant on clayey soils. Grazing rapidly increases the relative abundance of shrubs. Most of the grasses are of the C4 type and, like the shrubs, are deciduous in response to rainfall events (SANBI, 2019). The project area watercourses including the development are both situated in the Gamka Karoo and the Southern Karoo Riviere vegetation types according to SANBI (2018)(Figure 3-14).

#### 3.3.1 Southern Karoo Riviere

The Southern Karoo Riviere vegetation type is found in the Western and Eastern Cape Provinces. This vegetation type occurs along narrow riverine flats supporting a complex of *Vachellia karroo* or *Tamarix usneoides* thickets (up to 5 m tall) and fringed by tall *Gamka*-dominated shrubland (up to 1.5 m high), especially on heavier (and salt-laden) soils on very broad alluvia. (Mucina & Rutherford, 2006).

#### Important Plant Taxa

Important plant taxa are those species that have a high abundance, a frequent occurrence or are prominent in the landscape within a particular vegetation type (Mucina & Rutherford, 2006). The following species are important in the Southern Karoo Riviere (d=dominant):

#### Riparian thickets

- Small Trees: Vachellia (d), Searsia lancea (d).
- Tall Shrubs: Diospyros lycioides (d), Tamarix usneoides (d), Cadaba aphylla, Euclea undulata, Grewia robusta, Gymnosporia buxifolia, Melianthus comosus.
- Low Shrub: Asparagus striatus.
- Succulent Shrubs: Lycium cinereum (d), Amphiglossa callunoides, Lycium hirsutum, L. oxycarpum.

#### Rocky slopes of river canals

Graminoid: Stipagrostis namaquensis (d).

# Alluvial shrublands & herblands

- Low Shrubs: Ballota africana, Bassia salsoloides, Carissa haematocarpa, Pentzia incana.
- Succulent Shrubs: Malephora uitenhagensis (d), Gamka aphylla (d), S. arborea (d), Drosanthemum lique, Gamka geminiflora, S. gemmifera.
- Graminoids: Cynodon incompletus (d), Cenchrus ciliaris, Cyperus marginatus.

#### Reed beds

Megagraminoid: Phragmites australis (d).

#### 3.3.2 Gamka Karoo

Gamka Karoo vegetation type is found in the Western Cape, Eastern Cape and marginally in the Northern Cape. This vegetation type occurs on extremely irregular to slightly undulating plains covered with dwarf spiny shrubland dominated by Karoo dwarf shrubs (e.g., *Chrysocoma ciliata, Eriocephalus ericoides*) with rare low trees (e.g., *Euclea undulata*). It occurs at an altitude of 500-1100m.

# **Important Taxa**

Important plant taxa are those species that have a high abundance, a frequent occurrence or are prominent in the landscape within a particular vegetation type (Mucina & Rutherford, 2006). The following species are important in the Gamka Karoo (d=dominant):



- Tall Shrubs: Lycium cinereum (d), L. oxycarpum (d), Rhigozum obovatum (d), Acacia karroo, Cadaba aphylla, Lycium schizocalyx, Rhus burchellii, Sisyndite spartea.
- Low Shrubs: Chrysocoma ciliata (d), Eriocephalus ericoides subsp. ericoides (d), E. spinescens (d), Felicia muricata (d), Galenia fruticosa (d), Limeum aethiopicum (d), Pentzia incana (d), Pteronia adenocarpa (d), Rosenia humilis (d), Aptosimum indivisum, Asparagus burchellii, Blepharis mitrata, Eriocephalus microphyllus var. pubescens, Felicia filifolia subsp. filifolia, F. muricata subsp. cinerascens, Galenia secunda, Garuleum bipinnatum, G. latifolium, Gomphocarpus filiformis, Helichrysum lucilioides, Hermannia desertorum, H. grandiflora, H. spinosa, Melolobium candicans, Microloma armatum, Monechma spartioides, Pentzia pinnatisecta, Plinthus karooicus, Polygala seminuda, Pteronia glauca, P. sordida, P. viscosa, Selago geniculata, Sericocoma avolans, Zygophyllum microcarpum, Z. microphyllum.
- Succulent Shrubs: Ruschia intricata (d), Aridaria noctiflora subsp. straminea, Crassula muscosa, Drosanthemum lique, Galenia sarcophylla, Kleinia longiflora, Ruschia spinosa, Gamka tuberculata, Sarcocaulon patersonii, Trichodiadema barbatum, Tripteris sinuata var. linearis.
- Semi parasitic Shrub: Thesium lineatum.
- Herbs: Gazania lichtensteinii (d), Chamaesyce inaequilatera, Dicoma capensis, Galenia glandulifera, Lepidium africanum subsp. africanum, L. desertorum, Lessertia pauciflora var. pauciflora, Leysera tenella, Osteospermum microphyllum, Sesamum capense, Tetragonia microptera, Tribulus terrestris, Ursinia nana.
- Geophytic Herbs: Drimia intricata, Moraea polystachya.
- Graminoids: Aristida congesta (d), A. diffusa (d), Fingerhuthia africana (d), Stipagrostis ciliata (d), S. obtusa (d), Aristida adscensionis, Cenchrus ciliaris, Digitaria argyrograpta, Enneapogon desvauxii, Enneapogon scaber, Eragrostis homomalla, E. lehmanniana, E. obtusa, Tragus berteronianus, T. koelerioides.

#### Biogeographically Important Taxa (\*Endemic to Great Karoo Basin)

- Succulent Shrubs: *Hereroa latipetala*\* (also found in Prince Albert Succulent Karoo), *H. odorata*\* (also found in Koedoesberge-Moordenaars Karoo), *Pleiospilos compactus* (southern and western limits of distribution), *Rhinephyllum luteum*\*, *Stapelia engleriana*\*.
- Geophytic Herb: Tritonia tugwelliae\*.
- Low Shrub: Felicia lasiocarpa\*.
- Succulent Herbs: Piaranthus comptus\*, Tridentea parvipuncta subsp. parvipuncta\*.
- Graminoid: Oropetium capense (westernmost limit of distribution).

#### **Endemic Taxa**

- Succulent Shrubs: Chasmatophyllum stanleyi, Hereroa incurva, Gamka dregei, Ruschia beaufortensis.
- Low Shrubs: Jamesbrittenia tenuifolia.
- Herb: Manulea karrooica.
- Succulent Herb: Piaranthus comptus.



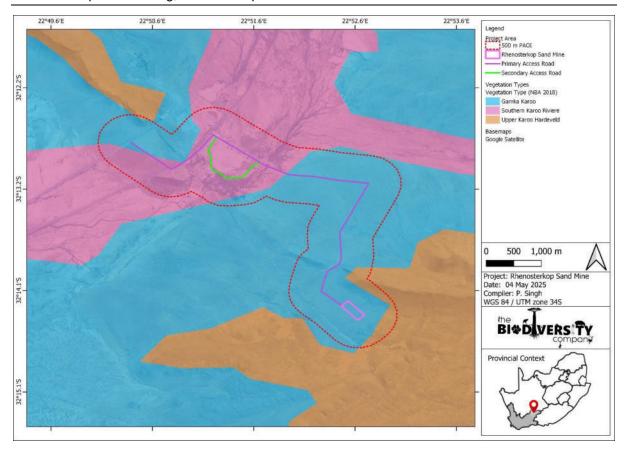


Figure 3-14 The study area showing the vegetation type based on the Vegetation Map of South Africa, Lesotho & Swaziland (BGIS, 2018).

## 3.3.3 Buffer Requirements and Development Setbacks

According to the buffer guidelines the maximum required buffer should be applied to a system (Macfarlane, et al., 2014). Riparian areas have high conservation value and can be considered the most important part of a watershed for a wide range of values and resources. They provide important habitat for a large volume of wildlife and often forage for domestic animals (livestock). The vegetation they contain are an important part of the water balance for the hydrological cycle through evapotranspiration. They are crucial for riverbank stability and in preventing erosion within the channel (Elmore and Beschta, 1987). The implementation of a buffer zone ensures the ecological requirements needed to maintain both the ecosystem functioning and services offered by the watercourses are maintained. Additionally, the watercourses potentially influenced by the project have sensitivity to further disturbance, requiring protection from the project activities.

Therefore, buffer areas are considered high priority areas and should be avoided at all costs. A minimum buffer zone strip of at least 32 meters wide is required for rivers as per NEMA (Act no. 107 of 1998). The buffer zone tool was used to calculate the appropriate buffer required for the project, which would be applicable to the drainage lines and Platdoring River. The model shows that the largest risk posed by the project during the construction phase is that of "increased sediment inputs and turbidity". During the operational phase the flow patterns being altered (increase flood peaks), increased sediment inputs and altered water quality are high risks. These risks are based on what could threaten the systems and what buffer would be required at a desktop level. A conservation buffer zone of 15 m and 30 m was determined (Table 3-8) for the drainage lines and Platdoring River respectively. This buffer is calculated assuming mitigation measures are applied. According to the buffer guideline (Macfarlane, et al. 2014) a high-risk activity, such as mining, would require a buffer that is 95% effective to reduce the risk of the impact to a low level threat.



# Table 3-8 Post-mitigation buffer requirement

Required Buffer after mitigation measures have been applied	
Drainage line	15 m
Platdoring River	30 m

# 3.3.4 Regulation Zones

Table 3-9 presents the legislated zones of regulation that would be applicable to the PAOI. In accordance with General Notice (GN) 4167 of 2023 as it relates to the NWA (1998), a regulated area of a watercourse for Section 21 (c) and 21 (i) of the NWA, 1998 means the outer edge of the 1 in 100 year flood or where no flood line has been determined it means **100 m** from the edge of a watercourse or a 500 m radius from the delineated boundary (extent) of any wetland or pan. Listed activities in terms of the NEMA (1998), (Act 107 of 1998) EIA Regulations as amended in April 2017 must be taken into consideration if any infrastructure is to be placed within the applicable zone of regulation, which in this case is a **32 m** zone of regulation. The proposed activities traverse ephemeral drainage lines , and therefore the project falls within the NEMA Act 107 and DWS GN 4167 regulated zones. The regulated areas have been applied to the delineations within the PAOI and presented in Figure 3-15).

Table 3-9 The legislated zones of regulation

Regulatory authorisation	Zone of applicability
Water Use License Application in terms of the National Water Act, 1998 (Act No. 36 of 1998). Department of Water and Sanitation (DWS)	Government Notice 4167 as published in the Government Gazette 49833 of 08 December 2023 as it relates to the National Water Act, 1998 (Act No.36 of 1998) as amended.  In accordance with GN4167, a regulated area of a watercourse in terms of water uses as listed in Section 21(c) and 21(i) is defined as:  • the outer edge of the 1 in 100-year flood line or delineated riparian habitat, whichever is the greatest distance, measured from the middle of the watercourse of a river, spring, natural channel, lake, or dam;  • in the absence of a determined 1 in 100-year flood line or riparian area the area within 100 m distance from the edge of a watercourse where the edge of the watercourse (excluding flood plains) is the first identifiable annual bank fill flood bench; or
	• In respect of a wetland, a 500 m radius around the delineated boundary (extent) of any wetland, including pans.
Listed activities in terms of the National Environmental Management Act, 1998 (Act No. 107 of 1998)  EIA Regulations (2014), as amended.  Department of Environmental Affairs and Development Planning (DEA&DP)	Activities of Listing Notice 1 (GN 983) of the National Environmental Management Act, 1998 (Act No.107 of 1998) EIA regulations, 2014 (as amended):  Activity 12: The development of— (i) dams or weirs, where the dam or weir, including infrastructure and water surface area, exceeds 100 square metres; or (j) infrastructure or structures with a physical footprint of 100 square metres or more. where such development occurs: a) within a watercourse; b) in front of a development setback; or c) if no development setback exists, within 32 metres of a watercourse, measured from the edge of a watercourse.  Excluding —(dd) where such development occurs within an urban area
	Activity 19: The infilling or depositing of any material of more than 10 cubic metres into, or the dredging, excavation, removal or moving of soil, sand, shells, shell grit, pebbles or rock of more than 10 cubic metres from  (i) a watercourse;  (ii) the seashore; or



- (iii) the littoral active zone, an estuary or a distance of 100 metres inland of the high-water mark of the sea or estuary, whichever distance is the greater—
- but excluding where such infilling, depositing, dredging, excavation, removal or moving—
- (a) will occur behind a development setback;
- (b) is for maintenance purposes undertaken in accordance with a maintenance management plan;
- (c) falls within the ambit of activity 21 in this Notice, in which case that activity applies;
- (d) occurs within existing ports or harbours that will not increase the development footprint of the port or harbour; or where such development is related to the development of a port or harbour, in which case activity 26 in Listing Notice 2 of 2014 applies.

# Activities of Listing Notice 3 (GN 985) of the National Environmental Management Act, 1998 (Act No.107 of 1998) EIA regulations, 2014 (as amended)

#### **Activity 14**

The development of-

(xii) infrastructure or structures with a physical footprint of 10 square metres or more;

where such development occurs-

- (a) within a watercourse;
- (b) in front of a development setback; or
- (c) if no development setback has been adopted, within 32 metres of a watercourse,

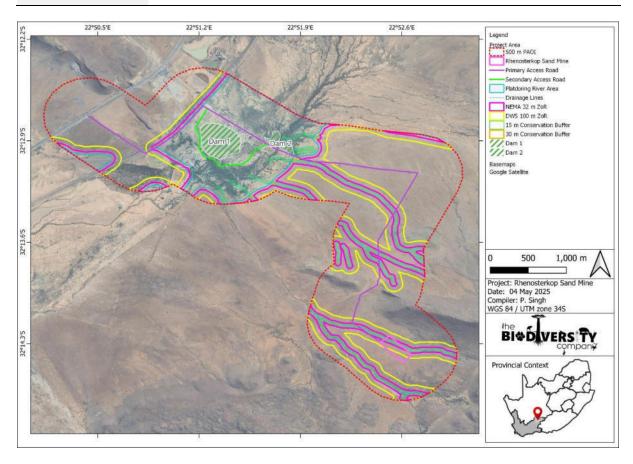


Figure 3-15 Watercourses and their assigned ecological protection buffers and ZoR with the PAOI



#### 3.4 Site Sensitivity Verification

# 3.4.1 Ecological Sensitivity

The following is deduced from the National Web-based Environmental Screening Tool (Regulation 16(1)(v) of the Environmental Impact Assessment Regulations 2014, as amended) and the current assessment:

- The National Web-Based Environmental Screening Tool has characterised the aquatic theme sensitivity of the project area and the PAOI and footprint development as "Very High" (Figure 3-16).
- The desktop assessment and site visit agreed with both of these ratings. The reaches (Platdoring River and Drainage lines) are susceptible to further impacts, particularly on water quality and physical disturbances to instream and riparian habitat. The freshwater ecology of the immediate project area and further downstream areas is considered sensitive to disturbance from a hydrological and biological perspective. This will include the Platdoring River and its tributaries (drainage lines) adjacent to the project area and within the proposed sand mining area, which is considered sensitive due to the ecosystem services that these watercourse features provide. The construction and operational activities must take cognizance of this and avoid any unnecessary disturbance of the watercourse and adjacent habitat.
- 'High' freshwater sensitivities were assigned to all delineated watercourses (No-go areas). 'Medium' sensitivities were assigned to the buffer areas, and 'Low' sensitivities were assigned to the remainder of the area within the POAI which would be deemed developable areas in terms of aquatic sensitivity and subject to suitable mitigation. The freshwater sensitivity map is provided below in Figure 3-17.

Development-related activities can have significant impacts on biodiversity and ecosystem services, often causing irreversible and large-scale habitat loss across large areas or areas important for the provision of important ecosystem services. According to the riparian delineation, the project area (the proposed access road) is encroaching into the riparian zone of the Platdoring river. It is noted that the section of the access road to cross the Platdoring River is already modified by the existing farm dirt road. However, it is highly recommended that project activities avoid the riparian and buffer zones and make use of the existing farm dirt road. However, due to increased traffic associated with mining the farm roads would need to be regularly inspected and maintained, so as to prevent erosion and run-off into the watercourse. The proposed sand mining area overlaps with a drainage line watercourse which should be avoided by mining activities. These mitigations will reduce the potential impacts on the watercourse significantly.



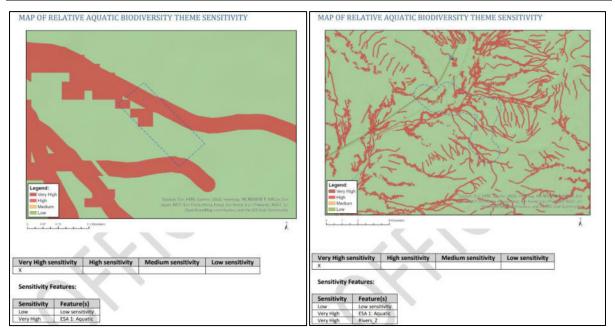


Figure 3-16 Aquatic Biodiversity Theme Sensitivity for the PAOI

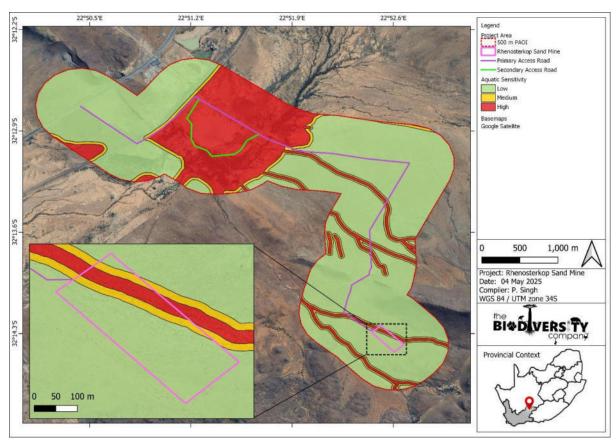


Figure 3-17 Specialist aquatic delineated sensitivity for the PAOI



# 4 Risk and Impact Assessment

#### 4.1 Current Impacts on Freshwater Biodiversity

The assessed watercourse exhibits impacts on both the catchment and local scale. These impacts result from present and historical land use relating to transport infrastructure development and agricultural practices in proximity to water resources which have transformed their habitats and altered their natural hydrological regime as well as species composition. The list below refers to the present-day local impacts associated with the assessed freshwater areas:

- Urbanisation and associated run-offs;
- Water abstraction;
- Settlements and roads;
- Instream sedimentation;
- Instream impoundments;
- Indigenous vegetation clearing;
- · Encroachment of alien vegetation into the riparian habitat;
- Erosion induced by altered hydrodynamics due to hardened surfaces and sand mining on the riverbanks and bed; and
- Grazing.

#### 4.2 Alternatives Considered

The Applicant applied for a 5 ha mining permit to mine sand on a portion of the remaining portion of the Farm Rhenosterkop no 155, Registration Division of Beaufort West in the Western Cape Province. The proposed mining area is over an undisturbed and inactive area of the farm.

#### 4.2.1 Site Alternative 1:

Site Alternative 1 (assessed in this report) is the preferred and only Site Alternative, as it is considered the most practical and feasible option. The proposed area is adjacent to an existing quarry, allowing for the use of the same access route, which reduces additional infrastructure requirements. Furthermore, rehabilitation efforts are simplified due to the site's location and characteristics. Based on the preliminary assessments, the anticipated environmental impacts are deemed acceptable.

The proposed area (Site Alternative 1) was deemed as the preferred area due to the location of the sand reserve which is situated over an undisturbed and inactive area of the farm. The site has a medium agricultural production potential. The mining area is situated between the koppies on a flat sandy area with low visual impact and is approximately 5 km from the N1, the site is situated to avoid interfering with nearby drainage lines.

An alternative layout for the sand mine, has been assessed in the pre application phase - Site Alternative 2 but not found viable as explained below.

#### 4.2.2 Site Alternative 2:

Site Alternative 2 was considered by the EAP for the proposed mining activities but was found to be neither environmentally nor practically suitable. The earmarked area is situated between two drainage lines, and mining in this location would result in the complete destruction of these watercourses. In addition, this site would require the use of an alternative access route, increasing the need for additional infrastructure and associated impacts.



Rehabilitation at this location would also be more complex due to the site's terrain and ecological sensitivity. Preliminary assessments indicate that, while Site Alternative 2 could technically accommodate sand mining the associated environmental impacts are of significantly higher concern. It is believed that the impact associated with this site alternative is of higher significance without the need or motivation justifying it.

Therefore only Site Alternative 1 was considered for this assessment.

# 4.3 Loss of Irreplaceable Resources

The freshwater ecology of the project area is considered moderately sensitive to disturbance from a hydrological, biological and conservational perspective. This includes the Platdoring River and associated riparian area and tributaries, and construction and operation activities must take cognisance of this and avoid any unnecessary disturbance of these areas. Activities within these sensitive areas will lead to modifications to the present ecological state and therefore ecosystem degradation.

# 4.4 Quantitative Risk and Impact Assessment

The Risk/Impact Assessment considered the direct and indirect impacts of the activity(ies) on the freshwater systems associated with the project area. The mitigation hierarchy as discussed by the Department of Environmental Affairs (2013) will be considered for this component of the assessment (Figure 4-1). In accordance with the mitigation hierarchy, the preferred mitigatory measure is to avoid impacts by considering options in the project location, setting, scale, layout, technology, and phasing to avoid impacts. For this assessment, the specialist was provided with the location of the proposed activity and the study focussed on the water resources within and close to the project area. Mitigation measures should be implemented to negate potential impacts on the water resources associated with the project area.

A single risk assessment was compiled for the project, which relates to sand mining and associated activities post-mitigation. The DWS Risk Assessment Matrix (GN 4167) was used to assess both risks and impacts anticipated from the proposed activities.




Figure 4-1 The mitigation hierarchy as described by the DEA (2013)



#### 4.4.1 Potential Anticipated Impacts

Table 4-1 illustrates the DWS risk ratings associated with the project. The potential direct and indirect impacts are expected to threaten the integrity of sensitive receptors during the project activities if unmitigated. The post-mitigation significance ratings have been calculated considering various parameters, these results are presented in the subsequent tables.

Table 4-1 Summative results of the DWS Risk Assessment Matrix compiled by Prasheen Singh (Pr. Sci. Nat. 116822)

Phase	Activity	Impact	Significance (max = 100)	Risk Rating
	<1> Construction of road levels, mining laydown yards and stormwater management	<1a> Increase in sediment inputs & turbidity and associated smothering and loss of instream habitat.	10.8	L
	systems.	<1b> Inputs of toxic organic contaminants.	6	L
N O		<1c> Loss of aquatic biota and habitat	6	L
RUCTI		<1d> Excess rubble and construction material in channel and riparian areas.	5.4	L
ONST	<2> Excavating and levelling of existing road to surveyed levels, new access roads and laydown yards.	<2a> Increased sedimentation	10.8	L
3		<2b> Increased erosion from exposed surfaces	12	L
		<2c> Erosion in key areas (steep and/or exposed areas)	5.4	L
		<2d> Alteration of hydro-dynamics and reduced dispersal/ migration of fauna	5.4	L
NAL	<1> Mining (Deep excavations, drilling, crushing and stockpiling). Operation and maintenance of roads.	<1a> Increased sedimentation.	28.8	L
OPERATIONAL		<1b> Alteration of hydro-dynamics and reduced dispersal/ migration of fauna.	28.8	L
OPE		<1c> Increased erosion from exposed surfaces.	28.8	L
BNG.	<1> Backfilling of the excavations.	<1a> Increased erosion from exposed surfaces.	26.4	L
DECOMMISSIONING		<1b> Increased sedimentation. Alteration of patterns of flows (increased flood peaks).	26.4	L
	<2> Re-shaping and contouring.	<2a> Increased erosion from exposed surfaces.	19.8	L
		<2b> Increased sedimentation. Alteration of patterns of flows (increased flood peaks).	26.4	L

The proposed activities pose low to moderate pre-mitigation risks during the construction, operational and decommissioning phases. Moderate risks are associated with the activities proximate to the watercourse, including the drainage patterns change due to road extent and crossings, clearing of riparian (and terrestrial) vegetation, stormwater management, excavation of riparian area, bed and/or banks, operation of heavy machinery adjacent/within the watercourse, alien vegetation encroachment, conducting road and crossings maintenance, sedimentation and erosion, and hydrocarbon contamination. Due to the presence of existing roads and crossings, the implementation of mitigation measures as well as the avoidance of watercourse areas for any mining activities will reduce the risks/impacts of Moderate-risk activities to Low if done effectively. If not done effectively, the activities will not reduce the risks of aspects/activities such as clearing riparian areas, deep excavation when mining, drilling and crushing, excavations, the drainage patterns change due to road extent and crossings, dust precipitation (from backfilling), change in topography (from backfilling) and surface structures as



well as stormwater, as these activities will result in direct loss of riparian vegetation, channel-, bed- and bank modification, and have a direct impact on the rivers and riparian areas.

The disturbance of land poses a risk for alien invasive plants (AIP) proliferation. AIPs were observed on site, and these species would likely spread post construction. Therefore, a site management plan is required, including an AIP control plan. Furthermore, the increase in surface runoff from the activities can be expected due to altered topographies and mining activities, posing a risk to the watercourse through bank erosion, water quality contamination, and instream sedimentation. A stormwater management plan should be implemented during construction and during the operational phase. Sensitive areas should be clearly demarcated by an appropriately qualified person, and these areas should be avoided by all unauthorised activities. Should this be adequately implemented, the risks to the system may be considered low.

#### 4.5 Unplanned Events

The planned activities will have known impacts as discussed above; however, unplanned events may occur on any project and may have potential impacts which will need mitigation and management. Table 4-2 is a summary of the findings from a watercourse ecology perspective. Please note not all potential unplanned events may be captured herein and this must therefore be managed throughout all phases of the project.

Table 4-2 Unplanned Events, Risks and their Management Measures

Unplanned Event	Potential Impact	Mitigation
Uncontrolled erosion during high	Sedimentation of downstream	Erosion control measures must be put in place. These
rainfall events	watercourse	should be adaptive to on site conditions.

#### 4.6 Cumulative Impact

The impacts of projects are often assessed by comparing the post-project situation to a pre-existing baseline. Where projects can be considered in isolation this provides a good method of assessing a project's impact. However, in areas where baselines have already been affected, or where future development will continue to add to the impacts in an area or region, it is appropriate to consider the cumulative effects of development. This is similar to the concept of shifting baselines, which describes how the environmental baseline at a point in time may represent a significant change from the original state of the system. This section describes the potential impacts of the project that are cumulative for terrestrial fauna and flora.

Localised cumulative impacts include the cumulative effects from operations that are close enough to potentially cause additive effects on the environment or sensitive receivers. These include dust deposition, noise and vibration, disruption of wildlife corridors or habitat, groundwater drawdown, groundwater and surface water quality, and transport. The overall cumulative impact is expected to be moderate (Table 4-3).

Table 4-3 Cumulative impact assessment for the development

Impact Nature: Loss / Degradation to Local Ecology					
	Overall impact of the proposed project considered in isolation	Cumulative impact of the project and other projects in the area			
Extent	Low	Moderate			
Duration	Long term	Long term			
Magnitude	Moderate	Moderate			
Probability	Probable	Highly probable			
Significance	Moderate	Moderate			



Status (positive or negative)	Negative	Negative
Reversibility	Moderate	Moderate
Irreplaceable loss of resources?	Yes	Yes
Can impacts be mitigated?	Yes	

# 5 Mitigation Measures

Sand mining can have significant adverse effects on riverine systems in terms of surface water depletion and subsequent losses of inundated riparian and instream habitat, physical destruction of instream and riparian habitat, water quality degradation, alterations to channel morphology and increased flood risks, and loss of aquatic biota (Choudhary 2023).

Sand mining mitigation measures are aimed at promoting responsible mining practices through sustainable extraction rate, volume and area-controlled methods, protection and rehabilitation of instream and riparian habitats, and proactive monitoring of the receiving abiotic and biotic environment.

Mitigation measures must aim to avoid or reduce potential negative impacts to air, water, land, ecology, and humans, or to introduce positive aspects to the development/activity that would otherwise not be felt in the absence of the proposed development.

Considering that the mitigation measures can only practically focus on the minimisation of impacts from the proposed sand mine operational activities, due to instream mining (wet pit) proposed, the following mitigation measures have been proposed to lower the intensity of the impacts on the ecological integrity of the associated water resources:

#### 5.1.1 General

- An Ecological Compliance Officer (ECO) that is a competent freshwater ecologist must be appointed to ensure compliance to the mitigation measures listed below;
- The ECO must clarify the sensitive areas with all operational staff, notwithstanding providing overall environmental awareness training of the catchment and general high importance of estuarine environments, as is particularly relevant to this project;
- Sand mining activities must be limited to the proposed sand mine amendment area, with the 12 bounding coordinates demarcated on the ground using wooden poles. The areas outside of the demarcated sand mine amendment area are to be treated as a no-go area for all aspects of the sand mine operation. The non-definitive list, comprises the operation of machinery, vehicles and equipment, construction camps/laydown yards and staff pedestrian movement to name some;
- Sand mining activities must avoid the riparian zones and instream stoney habitat (runs and riffles) as far as possible, considering these habitats provide the greatest refugia (support) to aquatic biota;
- Adequate sanitary facilities and ablutions on the servitude must be provided for all personnel throughout the project area. Use of these facilities must be enforced (these facilities must be kept clean so that they are a desired alternative to the surrounding vegetation);
- All domestic and general waste that is produced daily must be contained and may not be buried of burned on site. Waste containers must be emptied regularly and removed from site to the nearest official waste disposal site to prevent littering on site;
- Access routes and other infrastructure areas must be rehabilitated;



- Measures must be implemented where environmental alterations are made (including at existing structures or activities) to 1) prevent detrimental changes to the breeding, nesting or feeding patterns of aquatic biota, including migratory species (if present), 2) allow for the free up and downstream movement of aquatic biota, including migratory species (if present), and 3) prevent a decline in the composition and diversity of the indigenous and endemic aquatic biota;
- All link roads from the mining area to the main road must be continuously sprayed to suppress dust
  and prevent the potential smothering of aquatic vegetation in the form of wind-blown dust. Regular
  compaction and grading of the haul roads to clear accumulation of loose material will further assist
  to suppress dust.

## 5.1.2 Operation of Vehicles, Heavy Machinery and Equipment

- Vehicles, heavy machinery and equipment are only permitted within the no-go areas when being
  actively operated, and otherwise must be stored outside of the no-go areas on level impervious
  ground. The same applies to the servicing thereof. This is best practice as it limits their duration
  within sensitive freshwater areas and thereby minimising impacts. Any activity within an
  unauthorised area must first seek the prior approval of the ECO, except under emergency
  procedures;
- The operation activities must be subjected to seasonal restrictions to support aquatic wildlife breeding periods;
- Existing access roads/jeep tracks/haul roads must be used as far as possible to prevent additional
  disturbance to the riparian zone and overall upgradient catchment. New routes must be carefully
  planned and advised by the ECO so as to avoid freshwater and generally sensitive habitats as far
  as feasibly possible. In the event of a new access route traversing a riparian zone, the proponent
  must look into using machinery with low ground pressure to minimise soil compaction and damage
  to riparian vegetation. Tracked vehicles or specialised low-ground-pressure tyres can be used if
  feasible/available;
- Non mobile machinery must be equipped with attachments like swamp mats or bog mats to distribute weight and minimise disturbance to the watercourse areas;
- Vehicle and heavy machinery must be equipped with drip trays to prevent the spill of hydrocarbons
  and other contaminants into the environment. An emergency spill remediation response plan must
  be in place in the event of an unforeseen spill, as affected through the training of operational staff
  and the acquisition of spill contaminant materials that must be readily available on-site. It is the
  responsibility of the contractor to immediately action spill cleanups and remove hazardous material
  off site;
- Operators must be trained in operating machinery in wetland/sensitive environments and be aware
  of the sensitivity of the area;
- Sensitive areas must be demarcated so as to guide operators, labourers and contractors;
- Use machinery with low ground pressure to minimise soil compaction and damage to wetland/riparian vegetation. Tracked vehicles or specialised low-ground-pressure tyres can be used if feasible/available;
- Implement sediment and erosion control measures such as silt fences, erosion control blankets, or sediment traps to prevent soil runoff into water bodies associated with vehicular movements and disturbed/hardened surfaces;



- Servicing, washing and refuelling of vehicles may not take place within the no-go areas;
- All Hazardous Chemical Substances (HCS) should be stored within suitable secondary containment structure and may not be stored within the watercourses or their buffer zones;
- Develop spill prevention and response plans to address potential leaks or spills of fuels, oils, or other hazardous substances;
- Have spill containment materials readily available on-site and train personnel in proper spill response procedures;
- The contractor is responsible for cleaning up any spillages (e.g. concrete, oil, fuel), immediately;
- Leaking equipment shall be removed from site immediately to facilitate repair;
- Contaminated soils and waste materials must be removed and disposed of in accordance with local regulations and guidelines;
- Properly manage waste generated during operations, including fuel, lubricants, and construction debris, to prevent contamination of the wetland/riparian areas;
- Implement an Incident Register to report any incidents or deviations from the planned operations to the ECO;
- Tarpaulins must be used to cover the loaded material to prevent the spill and spread of sand during transport; and
- Develop a restoration and rehabilitation plan to mitigate any long-term impacts of operating heavy machinery in wetlands and/or riparian areas

# 5.1.3 Water Quality Impairment

- All contractors and employees must undergo induction which is to include a component of
  environmental awareness. The induction is to include aspects such as the need to avoid littering,
  the reporting and cleaning of spills and leaks and general good "housekeeping";
- Vehicle washing and refuelling must take place outside of the no-go area to avoid the runoff of hydrocarbons and other contaminants into watercourses;
- All chemicals and toxicants must be stored in bunded areas; and
- The contractors used for the project should have spill kits available to ensure that any fuel or oil spills are clean-up and discarded correctly.

#### 5.1.4 Erosion and Sedimentation

- All removed soil and material must not be stockpiled within the system. Stockpiling should take
  place outside of the water resources. All stockpiles must be protected from erosion, stored on flat
  areas where run-off will be minimised, and be surrounded by bunds;
- Install sandbags around soil stockpiles to prevent soils washing into the system;



- Document the soil profile on removal and ensure the soil is backfilled in the same horizon order in which it was removed;
- Ensure that topsoil is appropriately stored and re-applied; and
- Make sure that the soil is backfilled and compacted to appropriate geotechnical specifications for the project area.
- Signs of erosion must be addressed immediately to prevent further erosion of the infrastructure;
- Temporary and permanent erosion control methods may include silt fences, flotation silt curtains, retention basins, detention ponds, interceptor ditches, seeding and sodding, riprap of exposed embankments, erosion mats, and mulching;
- Any exposed earth should be rehabilitated promptly by planting suitable vegetation (vigorous indigenous grasses) to protect the exposed soil; and
- Landscape and re-vegetate all cleared areas as soon as possible to limit erosion potential.
- Erosion control such as gabions must be established at the access point through the vegetation;
- Temporary storm water management systems must be in place and preferential runoff channels be filled with aggregate and/or logs (branches included) to dissipate flows, limiting erosion and sedimentation; and
- Silt traps and sediment trapping berms must be in place in drainage lines around the stockpile area.

#### 5.1.5 Vegetation

- An alien invasive plant management plan needs to be compiled and implemented by the ECO prior
  to the authorisation of the amended sand mine area to control and prevent the spread of invasive
  alien vegetation due to disturbance of the riparian zone;
- Vegetation must be removed sparingly and must be overseen by an ECO, who must prioritise the removal of alien invasive species over indigenous vegetation; and
- Alien vegetation must be removed to a registered facility as soon as possible and must not be stockpiled, burned or mulched on site, ultimately to prevent the spread of alien invasive vegetation.

## 5.1.6 Construction of quarrying

The following mitigation measures are aimed to conserve watercourses during the construction of the quarry:

- The extent of the quarry should not differ from the extent of the shapefile shared with the consultants responsible for this assessment;
- All infrastructure components (i.e., stockpiles, haul roads, buildings etc) associated with the quarry activities must be located within the extent of the quarry area shared with the consultant; and
- Basic rock cladding must be applied to areas characterised by signs of erosion within and around the relevant watercourses and drainage lines.



#### 5.1.7 Decommissioning of Quarry

To ensure that overland flow is not increased during the proposed decommissioning phase of the quarry, the following mitigation measures have been recommended:

- An annual monitoring must be completed for the first three years upon the completion of the
  decommissioning phase. This must be followed up by a thorough rehabilitation strategy as per the
  recommendations of these reports; and
- Water quality samples must be taken downstream of the relevant quarry, within the Platdoring River
  to the east of the quarry and its tributary south of the quarry, to determine potential salinity and
  heavy metal contamination. Contamination remediation strategies must be recommended if
  contamination is identified.

# 6 Recommendations

The following recommendations are pertinent to ensure the adequate protection of the freshwater resource:

- A stormwater management plan must be incorporated for the quarry operation (including pollution control facilities, attenuation ponds, separation of clean and dirty water etc.);
- An infrastructure monitoring and service plan must be compiled and implemented during the
  operational phase. This will include the monitoring all stormwater discharge points, energy
  dissipation structures, and stability of watercourse banks in the project footprint which must include
  the river reach below any discharge points.
- It is critical that a competent ECO in the freshwater ecological discipline is appointed to ensure that the mitigation measures as listed in this report, including the sand mining operational conditions that are drafted by the authorities are adequately exercised on the ground;
- An alien invasive plant management plan must be drafted and implemented to prevent the establishment and spread of alien invasive vegetation as a result of site disturbance;
- A rehabilitation plan must be implemented in parallel with the operation of the sand mine, and look to rehabilitate areas in a phased approach as the mining operation moves along the riverbed;
- Water quality in terms of total suspended solids, turbidity, nutrient loading, temperature, dissolved oxygen and Electrical Conductivity must be monitored as part of a monitoring programme to ensure that water quality conditions do not deteriorate during the operation of the sand mine; and
- A sediment flow study must be undertaken to establish sustainable extraction rates that allow natural systems to replenish sand resources over time,



# 7 Conclusion

#### 7.1 Baseline Ecology

The National Web-based Environmental Screening Tool has characterised the aquatic sensitivity of the project area (mining area and access route) as "Low" and "Very High". The reach (Platdoring River) is susceptible to further impacts, particularly on water quality and physical disturbances to instream and riparian habitat.

A single wet season survey was conducted on the 7th of March 2023 for the proposed project. The drainage lines and Platdoring River was dry albeit a wet season survey. The project area is situated in the L11F quaternary catchment and is in proximity of the Platdoring River and its unnamed tributary. The Platdoring River flows in a southerly direction into the Sout River. The project area falls within the L11F-07164-Platdoring Sub-Quaternary Reach (SQR) and the Great Karoo Level 1 Ecoregion. The project area is located within the Mzimvubu-Tsitsikama WMA. Temperature for the region ranges from average lows of 4°C during winter periods (April - August) and average highs of 29°C during the summer periods (September-March). Rainfall patterns indicate a mean annual precipitation of 210 mm, with summer and winter rainfall, and peak rainfall periods occurring between December and March. The study area is situated within two biomes: Azonal Vegetation and Nama Karoo Biome and situated in both the Gamka Karoo and the Southern Karoo Riviere vegetation types. The L11F-07164 SQR is derived to be moderately modified, category C. The moderately modified state of the reach was due to small impacts on riparian and wetland zone continuity and modification, moderate impacts on instream habitat continuity, potential impacts on physico-chemical conditions (water quality), and flow modification. The results of the IHI for the Platdoring River and its tributaries (drainage lines) indicated moderately modified instream and riparian conditions. Instream habitat was considered largely intact, however, several impacts were observed on site and from aerial imagery.

# 7.2 Impact Statement

An impact statement is required as per the NEMA regulations with regards to the proposed development. Based on desktop and survey findings in this report the specialist disputes the "Low" rating for the mining area and agrees with the "Very High" aquatic theme sensitivity as per the National Web based Environmental Screening Tool. The specialist revised the ratings to a maximum of 'High' aquatic sensitivity. This is attributed to:

- The project area is not located within a SWSA for surface water;
- The project footprint overlaps only with a Western Cape ESA1 and Other Natural Areas;
- The project area (proposed sand mine and access road) is in proximity of an NFEPA river (Platdoring River) as well as several drainage lines which are tributaries of same;
- The project area is located along a Least Threatened and Poorly Protected watercourse (Platdoring River); and
- No protected areas detected within the project area or immediate downstream reaches. The Steenbokkie Private Nature Reserve is approximately 15 km downstream of the project area.

The proposed activities pose low to moderate pre-mitigation risks during the construction, operational and decommissioning phases. Moderate risks are associated with the activities proximate to the watercourse, including the drainage patterns change due to road extent and crossings, clearing of riparian (and terrestrial) vegetation, stormwater management, excavation of riparian area, bed and/or banks, operation of heavy machinery adjacent/within the watercourse, alien vegetation encroachment, conducting road and crossings maintenance, sedimentation and erosion, and hydrocarbon



contamination. Due to the presence of existing roads and crossings, the implementation of mitigation measures as well as the avoidance of watercourse areas for any mining activities will reduce the risks/impacts of Moderate-risk activities to Low if done effectively. If not done effectively, the activities will not reduce the risks of aspects/activities such as clearing riparian areas, deep excavation when mining, drilling and crushing, excavations, the drainage patterns change due to road extent and crossings, dust precipitation (from backfilling), change in topography (from backfilling), dust precipitation (from shaping/contouring), change in topography (from shaping/contouring) and surface structures as well as stormwater, as these activities will result in direct loss of riparian vegetation, channel-, bed- and bank modification, and have a direct impact on the rivers and riparian areas.

# 7.3 Specialist Opinion

Considering the assessment findings, it is the opinion of the specialist that the project may be considered for authorisation. This is on condition that all prescribed mitigation measures and recommendations are implemented. This includes the avoidance of sensitive freshwater habitats and their buffer zones (as far as is feasible), methods that prevent the introduction of contaminants into watercourses, rehabilitation of disturbed watercourses, as well as the minimisation of development/disturbances within these areas.



# 8 References

Barbour, M.T., 1999. Rapid bioassessment protocols for use in wadable streams and rivers: periphyton, benthic macroinvertebrates and fish. US Environmental Protection Agency, Office of Water.

Barbour, M.T., Gerritsen, J. & White, J.S. 1996. Development of a stream condition index (SCI) for Florida. Prepared for Florida Department of Environmental Protection: Tallahassee, Florida.

Chapman, D. and Kimstach, V. 1996. Selection of Water Quality Variables. Water Quality Assessments: A Guide to the Use of Biota, Sediments and Water in Environment Monitoring, Chapman Edition, 2nd Edition, E and FN Spon, London, 59-126.

Choudhary, S. 2023. Adverse Effects and Mitigation Measures of Sand Mining on Surface and Underground Water. International Advanced Research Journal in Science, Engineering and Technology. Vol.10, Issue 8.

Dallas, H.F. 2007. River Health Programme: South African Scoring System (SASS) Data Interpretation Guidelines. Report produced for the Department of Water Affairs and Forestry (Resource Quality Services) and the Institute of Natural Resources.

Department of Minerals and Energy Affairs. 1992. Aide-Memoire for the preparation of Environmental Management Reports for Prospecting and Mining.

Department of Minerals and Energy Affairs. 1998. Standard Environmental Management Programme for the Mining of Sand from a River, Stream, Dam or Pan.

Department of Water Affairs (DWA). 2011a. Planning Level Review of Water Quality in South Africa. Department of Water Affairs, Pretoria, South Africa.

Department of Water Affairs (DWA). 2011b. Procedures to Develop and Implement Resource Quality Objectives. Department of Water Affairs, Pretoria, South Africa.

Department of Water Affairs and Forestry (DWAF). 1996. South African Water Quality Guidelines. Volume 7: Aquatic Ecosystems. Department of Water Affairs and Forestry, Pretoria.

Department of Water Affairs and Forestry (DWAF). 1999. National Water Act, 1998 (Act No. 36 of 1998) Regulations on use of water for mining and related activities aimed at the protection of water resources. Government Notice 704 of Government Gazette 20119 on the 4<sup>th</sup> of June 1999.

Department of Water Affairs and Forestry (DWAF). 2005a. A Practical Field Procedure for Identification and Delineation of Wetlands and Riparian Areas.

Department of Water Affairs and Forestry (DWAF). 2009. Orange River: Assessment of water quality data requirements for planning purposes. Resource Water Quality Objectives (RWQOs): Upper and Lower Orange Water Management Areas (WMAs 13 and 14). Report No. 5 (P RSA D000/00/8009/2). ISBN No. 978-0-621-38691-2, Pretoria, South Africa.

Department of Water and Sanitation (DWS). 1999. Resource Directed Measures for Protection of Water Resources. Volume 2: Integrated Manual (Version 1). Department of Water Affairs and Forestry, Pretoria.

Department of Water and Sanitation (DWS). 2005b. River Ecoclassification: Manual for Ecostatus Determination. First Draft for Training Purposes. Department of Water Affairs and Forestry.

Department of Water and Sanitation (DWS). 2014. A Desktop Assessment of the Present Ecological State, Ecological Importance and Ecological Sensitivity per Sub Quaternary Reaches for Secondary Catchments in South Africa. Secondary: Compiled by RQIS-RDM: https://www.dwa.gov.za/iwqs/rhp/eco/peseismodel.aspx.



Department of Water and Sanitation (DWS). 2020. National Environmental Management Act (NEMA). Act 107 of 1998. Procedures for the Assessment and Minimum Criteria for Reporting on Identified Environmental Themes in terms of Sections 24(5)(a) and (h) and 44 of the National Environmental Management Act, 1998, when applying for Environmental Authorisation. National Gazettes, No. 320 of 20 March 2020.

Department of Water and Sanitation (DWS). 2023. Review of the National Water Strategy. GN 3855, No. 49225. 01 September 2023. Department of Water and Sanitation, Pretoria, South Africa.

Department of Water and Sanitation (DWS). 2023. General Authorisation in Terms of Section 39 of the National Water Act, 1998 (Act No. 36 of 1998) for water uses as defined in Section 21(c) or Section 21(i). Government Gazette Notice: 4167 in Government Gazette 49833 of 08 December 2023.

Dickens, C.W. and Graham, P.M., 2002. The South African Scoring System (SASS) version 5 rapid bioassessment method for rivers. African Journal of Aquatic Science, 27(1), pp.1-10.

Driver, A., Holness, S. & Daniels, F. 2017. Technical guidelines for CBA Maps: Guidelines for developing a map of Critical Biodiversity Areas & Ecological Support Areas using systematic biodiversity planning. (Eds). 1st Edition. South African National Biodiversity Institute, Pretoria.

Elmore, W. & Beschta, R.L., 1987. Riparian areas: perceptions in management. Rangelands Archives, 9(6), pp.260-265.

Fry, C. 2022. A Field Guide to Freshwater Macroinvertebrates of Southern Africa. 2022. Jacana Media. ISBN: 9781431431052.

Gerber, A., and Gabriel, M.J.M., 2002. Aquatic invertebrates of South African rivers: field guide. Department of Water Affairs and Forestry, Resource Quality Services.

Hill, L. and Kleynhans, C.J. 1999. Prelimary Guidance document for Authorisation and Licensing of Sand Mining/Gravel Extraction, in terms of Impacts on Instream and Riparian Habitats. Available online: <a href="https://preliminary.com/Preliminary-Guidance-Document on the Impacts of Sand Mining on Instream and Riparian Habitat (dws.gov.za)">dws.gov.za</a>)

International Union for Conservation of Nature and Natural Resources (IUCN). 2025. Red list of threatened species. www.iucnredlist.org. Accessed April 2025.

Kleynhans, C.J. 1996. A qualitative procedure for the assessment of the habitat integrity status of the Luvuvhu River (Western Cape System, South Africa) Journal of Aquatic Ecosystem Health 5:41-54.

Kleynhans, C.J., Louw, M.D. 2007. Module A: EcoClassification and EcoStatus determination in River EcoClassification: Manual for EcoStatus Determination (version 2). Joint Water Research Commission and Department of Water Affairs and Forestry report. WRC Report No.

Le Maitre, D.C., Seyler, H., Holland, M., Smith-Adao, L., Nel, J.L., Maherry, A. and Witthüser, K. (2018) Identification, Delineation and Importance of the Strategic Water Source Areas of South Africa, Lesotho and Swaziland for Surface Water and Groundwater. Report No. TT 743/1/18, Water Research Commission, Pretoria.

Lötter, M.C. and Le Maitre, D. 2021. Fine-scale delineation of Strategic Water Source Areas for surface water in South Africa using Empirical Bayesian Kriging Regression Prediction: Technical report. Prepared for the South African National Biodiversity Institute (SANBI), Pretoria. 33p.

Macfarlane, D.M., Bredin, I.P., Adams, J.B., Zungu, M.M., Bate, G.C. and Dickens, C.W.S. 2014. Preliminary guideline for the determination of buffer zones for rivers, wetlands, and estuaries. Final Consolidated Report. WRC Report No TT 610/14, Water Research Commission, Pretoria.

National Water Act (NWA). 1998. Act 39 of 1998. Regulation GN1199.



National Water Act (NWA). 2016. Act 36 of 1998. New Nine (9) Water Management Areas of South Africa. National Gazettes, No. 40279 of 16 September 2016.

Nel, J.L., Murray, K.M., Maherry, A.M., Petersen, C.P., Roux, D.J., Driver, A., Hill, L., Van Deventer, H., Funke, N., Swartz, E.R., Smith-Adao, L.B., Mbona, N., Downsborough, L. and Nienaber, S. 2011. Technical Report for the National Freshwater Ecosystem Priority Areas project. WRC Report No. K5/1801.

Ramoejane, M. 2016. Genetic diversity, evolutionary relationships, and conservation of southern African fishes in relation to water management. PhD thesis Rhodes University.

Rowntree, K.M., Wadeson, R.A. & O'Keeffe, J. 2000. The Development of a Geomorphological Classification System for the Longitudinal Zonation of South African Rivers. South African Geographical Journal 82 (3): 163-172.

Skelton PH. 2016. Name changes and additions to the southern African freshwater fish fauna, African Journal of Aquatic Science, DOI:10.2989/16085914.2016.1186004.

Skelton, P.H. 2001. A complete guide to the freshwater fishes of southern Africa. Struik Publishers, South Africa.

South African National Biodiversity Institute (SANBI). 2013. GIS metadata for the Strategic Water Source Areas (SWSAs) of South Africa, Lesotho, and Swaziland.

South African National Biodiversity Institute (SANBI). 2017. Technical guidelines for CBA Maps: Guidelines for developing a map of Critical Biodiversity Areas & Ecological Support Areas using systematic biodiversity planning. Driver, A., Holness, S. & Daniels, F. (Eds). 1st Edition. South African National Biodiversity Institute, Pretoria.

South African National Biodiversity Institute (SANBI). 2018. GIS metadata for the National Biodiversity Assessment (NBA) spatial rivers dataset.

Thirion, C. 2007. Module E: Macroinvertebrate Response Assessment Index in River EcoClassification: Manual for EcoStatus Determination (version 2). Joint Water Research Commission and Department of Water Affairs and Forestry report. WRC Report No. TT 332/08.

Thirion, C.A., Mocke, A. & Woest, R. 1995. Biological monitoring of streams and rivers using SASS4. A User's Manual. Internal Report No. N 000/00REQ/1195. Institute for Water Quality Studies. Department of Water Affairs and Forestry, pp.46.

United States Environmental Protection Agency (USEPA), 1998. Rapid Bioassessment Protocols for Use in Streams and Rivers. US Environmental Protection Agency, Office of Water. Washington, DC.

Van Deventer, H., Smith-Adao, L., Mbona, N., Petersen, C., Skowno, A., Collins, N.B., Grenfell, M., Job, N., Lötter, M., Ollis, D., Scherman, P., Sieben, E. & Snaddon, K. 2019. South African National Biodiversity Assessment 2018: Technical Report. Volume 2a: South African Inventory of Inland Aquatic Ecosystems (SAIIAE). Version 3, final released on 3 November 2019. Council for Scientific and Industrial Research (CSIR) and South African National Biodiversity Institute (SANBI): Pretoria, South Africa. Report Number: CSIR report number CSIR/NRE/ECOS/IR/2018/0001/A; SANBI report number <a href="http://hdl.handle.net/20.500.12143/5847">http://hdl.handle.net/20.500.12143/5847</a>.



# 9 Appendices

#### 9.1 Appendix A: Methodology

# 9.1.1 Desktop Spatial Assessment

The following information sources were considered for the desktop assessment;

- Aerial imagery (Google Earth Pro);
- · The inland water dataset;
- Topographical river line data;
- Present Ecological State (PES), Ecological Importance (EI) and Ecological Sensitivity (ES) per Sub Quaternary Reaches (SQR) for Secondary Catchments in South Africa (DWS, 2014);
- The National Freshwater Ecosystem Priority Areas (NFEPA) (Nel et al., 2011);
- Provincial Conservation Plans;
- South African Inventory of Inland Aquatic Ecosystems (SAIIAE) (Van Deventer et al., 2019);
- National Biodiversity Assessment (NBA) (Van Deventer et al., 2019);
- The SANBI National Wetland Map 5 (Van Deventer et al., 2019); and
- Contour data (5 m).

# 9.1.2 Desktop Dataset Assessment

The desktop assessment was undertaken using Geographic Information System (GIS) to access, view and overlay the latest available related datasets with the project area. The information represented within the datasets was used to develop the relevant digital maps used to identify potentially environmentally sensitive areas. These datasets and their respective dates of publishing are provided below:

#### 9.1.2.1 Topographical River Lines and Inland Water Areas

Topographical Inland Water Areas and River Lines for South Africa are based on the topographic maps dated 1994 as per the National Geo-spatial Information. These datasets are used in this report to provide insight into potential wetland areas and serve to highlight the location and extent of rivers, drainage features, dams, wetlands, reservoirs, and other relevant inland waterbodies.

# 9.1.2.2 Ecologically Important Landscape Features

The datasets listed below were incorporated to establish the relation between the project and ecologically important or sensitive freshwater entities. Emphasis was placed on the following spatial datasets:

- South African Inventory of Inland Aquatic Ecosystems (SAIIAE), NBA 2018 Rivers and Wetlands (Van Deventer et al., 2019).
- National Freshwater Priority Areas (Nel et al., 2011).
- Strategic Water Source Areas, 2021 (Lötter & Le Maitre, 2021); and



#### 9.1.2.2.1 The South African Inventory of Inland Aquatic Ecosystems

The South African Inventory of Inland Aquatic Ecosystems (SAIIAE) was established during the 2018 NBA, the SAIIAE is a collection of spatial data layers that represent the extent of river and inland wetland ecosystem types as well as the pressures on these systems. The same two headline indicators, and their associated categorisations, are applied as with the terrestrial ecosystem NBA, namely Ecosystem Threat Status and Ecosystem Protection Level. The Ecosystem Threat Status of river and wetland ecosystem types are based on the extent to which each ecosystem type has been altered from its natural condition.

# 9.1.2.2.2 National Freshwater Ecosystem Priority Areas, Rivers, and Wetlands

To better conserve aquatic ecosystems, South Africa has categorised its inland aquatic systems according to set ecological criteria (i.e., ecosystem representation, water yield, connectivity, unique features, and threatened taxa) to identify Freshwater Ecosystem Priority Areas (FEPAs). The FEPAs are intended to be conservation support tools and it is envisioned that they will guide the effective implementation of measures to achieve the National Environment Management: Biodiversity Act's biodiversity conservation goals (Nel et al., 2011).

# 9.1.3 Water Quality

Water quality was measured *in-situ* using a handheld calibrated multi-parameter water quality meter. The constituents considered that were measured included: pH, electrical conductivity (µS/cm), water temperature (°C) and Dissolved Oxygen (DO) in mg/l.

#### 9.1.4 Habitat Assessments

Habitat availability and diversity are major attributes of the biota found in a specific ecosystem, and thus knowledge of the quality of habitats is important in an overall assessment of ecosystem health. Habitat assessment can be defined as the evaluation of the structure of the surrounding physical habitat that influences the quality of the water resource and the condition of the resident aquatic community (Barbour *et al.*, 1996). Both the quality and quantity of available habitat affect the structure and composition of resident biological communities (USEPA, 1998). Habitat quality and availability play a critical role in the occurrence of aquatic biota. For this reason, habitat evaluation is conducted simultaneously with biological evaluations to facilitate the interpretation of results.

# 9.1.4.1 Index of Habitat Integrity

The Index of Habitat Integrity (IHI) model was used to assess the integrity of the habitats from a riparian and instream perspective as described in Kleynhans (1996) v1. The habitat integrity of a river refers to the maintenance of a balanced composition of physico-chemical and habitat characteristics on a temporal and spatial scale which are comparable to the characteristics of natural habitats of the region (Kleynhans, 1996).

This model compares current conditions with reference conditions that are expected to have been present. Specification of the reference condition follows an impact-based approach where the intensity and extent of anthropogenic changes are used to interpret the impact on the habitat integrity of the system. To accomplish this, information on abiotic changes that can potentially influence river habitat integrity is obtained from surveys or available data sources. These changes are all related and interpreted in terms of modification of the drivers of the system, namely hydrology, geomorphology and physicochemical conditions and how these changes would impact the natural riverine habitats.

The criteria and ratings utilised in the assessment of habitat integrity in the current study are presented in Table 9-1 and Table 9-2 respectively. The spatial framework for each IHI was 5 km upstream and downstream of the respective sampling points within the watercourse(s).

#### Table 9-1 Criteria used in the assessment of habitat integrity (Kleynhans, 1996)



Criterion	Relevance			
Water abstraction		Direct impact on habitat type, abundance, and size. Also implicated in flow, bed, channel, and water quality characteristics. Riparian vegetation may be influenced by a decrease in the supply of water.		
Flow modification		Consequence of abstraction or regulation by impoundments. Changes in temporal and spatial characteristics of flow can have an impact on habitat attributes such as an increase in the duration of low flow season, resulting in low availability of certain habitat types or water at the start of the breeding, flowering, or growing season.		
Bed modification		Regarded as the result of increased input of sediment from the catchment or a decrease in the ability of the river to transport sediment (Gordon <i>et al.</i> , 1993). Indirect indications of sedimentation are stream bank and catchment erosion. Purposeful alteration of the stream bed, e.g. the removal of rapids for navigation (Hilden & Rapport, 1993) is also included.		
Channel modificat	tion	may be the result of a change in flow, which may alter channel characteristics causing a change in marginal instream and riparian habitat. Purposeful channel modification to improve drainage is also included.		
Phys-chem modification		Originates from point and diffuse point sources. Measured directly or agricultural activities, human settlements and industrial activities may indicate the likelihood of modification. Aggravated by a decrease in the volume of water during low or no flow conditions.		
Inundation		Destruction of riffle, rapid and riparian zone habitat. Obstruction to the movement of a influences water quality and the movement of sediments (Gordon <i>et al.</i> , 1992).	equatic fauna and	
Alien macrophytes		Alteration of habitat by obstruction of flow and may influence water quality. Dependent upon the species involved and scale of infestation.		
Introduced aquatic fauna		The disturbance of the stream bottom during feeding may influence the water quality and increase turbidity. Dependent upon the species involved and their abundance.		
Rubbish dumping		A direct anthropogenic impact which may alter habitat structurally. Also a general indication of the misuse and mismanagement of the river.		
Vegetation removal		Impairment of the buffer the vegetation forms to the movement of sediment and other catchment runoff products into the river (Gordon <i>et al.</i> , 1992). Refers to physical removal for farming, firewood, and overgrazing.		
Exotic vegetation		Excludes natural vegetation due to vigorous growth, causing bank instability and decreasing the buffering function of the riparian zone. Allochthonous organic matter input will also be changed. Riparian zone habitat diversity is also reduced.		
Bank erosion		Decrease in bank stability will cause sedimentation and possible collapse of the riverbloss or modification of both instream and riparian habitats. Increased erosion can be the vegetation removal, overgrazing or exotic vegetation encroachment.		
Table 9-2	Descri	iptions used for the Ratings of the Various Habitat Criteria		
Impact Category	Descripti	ion	Impact Score	
None	No discernible impact or the modification is located in such a way that it has no impact on habitat quality, diversity, size, and variability.		0	
Small	The modification is limited to very few localities and the impact on habitat quality, diversity and variability are also very small.		1-5	
Moderate	The modifications are present at a small number of localities and the impact on habitat quality, diversity, size, and variability are also limited.		6-10	
Large	The modification is generally present with a clearly detrimental impact on habitat quality, diversity, size, and variability. Large areas are, however, not influenced.		11-15	
Serious	The modification is frequently present and the habitat quality, diversity, size, and variability in almost the whole of the defined area are affected. Only small areas are not influenced.		16-20	
Critical	The modification is present overall with a high intensity. The habitat quality, diversity, size, and variability in almost the whole of the defined section are influenced detrimentally.		21-25	

The habitat integrity assessment takes into account the riparian zone and the instream channel of the river. Assessments are made separately for both aspects, but data for the riparian zone are primarily interpreted in terms of the potential impact on the instream component (Table 9-3). The relative weighting of criteria remains the same as for the assessment of habitat integrity (DWS, 1999).



Table 9-3 Criteria and weights used for the assessment of habitat integrity (from Kleynhans, 1996)

Instream Criteria	Weight	Riparian Zone Criteria	Weight
Water abstraction	14	Vegetation removal	13
Flow modification	13	Exotic vegetation	12
Bed modification	13	Bank erosion	14
Channel modification	13	Channel modification	12
Phys-chem modification	14	Water abstraction	13
Inundation	10	Inundation	11
Alien macrophytes	9	Flow modification	12
Introduced aquatic fauna	8	Phys-chem	13
Rubbish dumping	6		
Total	100	Total	100

The negative weights are added for the instream and riparian facets respectively and the total additional negative weight subtracted from the provisionally determined integrity to arrive at a final habitat integrity estimate. The eventual total scores for the instream and riparian zone components are then used to place the habitat integrity in a specific habitat integrity category (DWS, 1999). These categories are indicated in Table 9-4.

Table 9-4 Intermediate habitat integrity categories (From Kleynhans, 1996)

Category	Description	Score (% of Total)
Α	Unmodified, natural.	90-100
В	Largely natural with few modifications. A small change in natural habitats and biota may have taken place but the ecosystem functions are essentially unchanged.	80-90
С	Moderately modified. A loss and change of natural habitat and biota have occurred but the basic ecosystem functions are still predominantly unchanged.	60-79
D	Largely modified. A large loss of natural habitat, biota and basic ecosystem functions has occurred.	40-59
Е	The loss of natural habitat, biota and basic ecosystem functions is extensive.	20-39
F	Modifications have reached a critical level, and the lotic system has been modified completely with an almost complete loss of natural habitat and biota. In the worst instances the basic ecosystem functions have been destroyed and the changes are irreversible.	0

# 9.1.5 Riparian Delineation

The riparian delineation was completed according to DWAF (2005). Typical riparian cross-sections and structures are provided in Figure 9-1. Indicators such as topography and vegetation were the primary indicators used to define the riparian zone. Elevation data obtained from topography spatial data was also utilised to support the infield assessment.



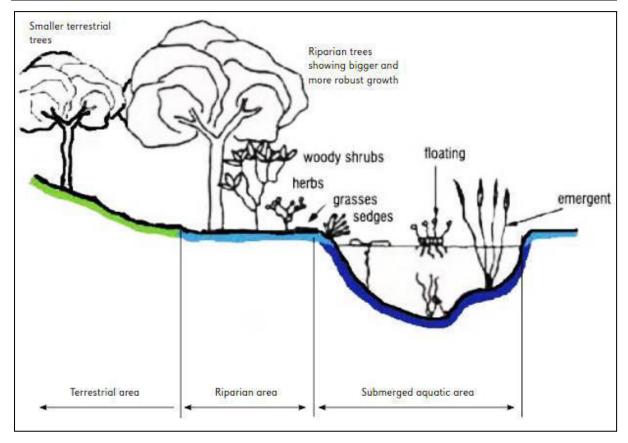


Figure 9-1 Riparian Habitat Delineations (DWAF, 2005)

# 9.1.6 Aquatic Macroinvertebrate Assessment

Macroinvertebrate assemblages are good indicators of localised conditions because many benthic macroinvertebrates have limited migration patterns or a sessile mode of life. They are particularly well-suited for assessing site-specific impacts (upstream and downstream studies) (Barbour *et al.*, 1999). Benthic macroinvertebrate assemblages are made up of species that constitute a broad range of trophic levels and pollution tolerances, thus providing strong information for interpreting cumulative effects (Barbour *et al.*, 1999). The assessment and monitoring of benthic macroinvertebrate communities form an integral part of the monitoring of the health of an aquatic ecosystem.

# 9.1.6.1.1 South African Scoring System

The South African Scoring System version 5 (SASS5) is the current index being used to assess the status of riverine macroinvertebrates in South Africa. According to Dickens and Graham (2002), the index is based on the presence of aquatic invertebrate families and the perceived sensitivity to water quality changes of these families. Different families exhibit different sensitivities to pollution, these sensitivities range from highly tolerant families (e.g. Chironomidae) to highly sensitive families (e.g. Perlidae). SASS results are expressed both as an index score (SASS score) and the Average Score Per recorded Taxon (ASPT value).

Sampled invertebrates were identified using the "Aquatic Invertebrates of South African Rivers" Illustrations book, by Gerber and Gabriel (2002). Identification of organisms was made at the family level (Thirion *et al.*, 1995; Dickens and Graham, 2002; Gerber and Gabriel, 2002, Fry, 2022).

Reference conditions reflect the best conditions that can be expected in rivers and streams within a specific area and reflect natural variation over time. These reference conditions are used as a benchmark against which field data can be compared. All SASS5 and ASPT scores are compared with the SASS5 Data Interpretation Guidelines (Dallas, 2007). This method seeks to develop biological



bands depicting the various ecological states and is derived from data contained within the Rivers Database and supplemented with other data not yet in the database. Ecological categories for the project area are based on biological banding presented in Table 9-5.

Table 9-5 Biological Bands / Ecological categories for interpreting SASS data (adapted from Dallas, 2007)

Class	Ecological Category	Description
A	Natural	Unimpaired. High diversity of taxa with numerous sensitive taxa.
В	Largely natural	Slightly impaired. High diversity of taxa, but with fewer sensitive taxa.
С	Moderately modified	Moderately impaired. Moderate diversity of taxa.
D	Largely modified	Considerably impaired. Mostly tolerant taxa present.
E/F	Seriously Modified	Severely impaired. Only tolerant taxa present.

# 9.1.7 Fish Community Assessment

Fish species information can be used to develop the Fish Response Assessment Index (FRAI), which gives an indication of the PES of the river based on the fish assemblage structures observed. Ideally, fish would be captured through electroshocking techniques. Approximately, 50 m up and 50 m downstream of each sampling point would be assessed by sampling representative habitat. All fish would be identified in the field and released at the point of capture. Fish species would be identified using the guide Freshwater Fishes of Southern Africa (Skelton, 2001; 2016). The identified fish species would be compared to those expected to be present for the quaternary catchment. The expected fish species list was developed from a literature survey and included sources such as DWS (2014), (Kleynhans et al., 2007) and Skelton (2001; 2016). Fish have different sensitivities or levels of tolerance to various aspects that they are subjected to within the aquatic environment. These tolerance levels are rated with a sensitivity score as presented in Table 9-6. These tolerance levels are scored to show each fish species' sensitivity to flow and physicochemical modifications.

Table 9-6 Intolerance rating and sensitivity of fish species.

Sensitivity Score	Tolerance/Sensitivity Level
0-1	Highly tolerant = Very low sensitivity
1-2	Tolerant = Low sensitivity
2-3	Moderately tolerant = Moderate sensitivity
3-4	Moderately intolerant = High sensitivity
4-5	Intolerant = Very high sensitivity

#### 9.1.8 Present Ecological Status

Ecological classification refers to the determination and categorisation of the integrity of the various selected biophysical attributes of ecosystems compared to the natural or close to natural reference conditions (Kleynhans and Louw, 2007) (Table 9-7). For this study ecological classifications have been determined for biophysical attributes for the associated water course. This was completed using the river Ecoclassification manual by Kleynhans and Louw (2007). The areas considered in the PES assessment are outlined in the description of the project area section. The combined categories were assessed to determine the reach-based PES.



Table 9-7 Present Ecological State (PES) Categories

Category	Descriptions (Modifications)	Descriptions (Taxa)		
Α	Natural Natural			
	Unmodified, natural.	Unimpaired. High diversity of taxa with numerous sensitive taxa.		
	Largely Natural			
В	Largely natural with few modifications. A small change in natural habitats and biota may have taken place but the ecosystem functions are essentially unchanged.	Slightly impaired. High diversity of taxa, but with fewer sensitive taxa.		
	Moderately Modified			
С	A loss and change of natural habitat and biota have occurred but the basic ecosystem functions are still predominantly unchanged.	Moderately impaired. Moderate diversity of taxa.		
	Largely Modified			
D	A large loss of natural habitat, biota and basic ecosystem functions has occurred.	Considerably impaired. Mostly tolerant taxa present.		
_	Seriously Modified			
E	The loss of natural habitat, biota and basic ecosystem functions is extensive.	Severely impaired. Only tolerant taxa present.		
F	Critically Modified			
	Modifications have reached a critical level and the lotic system has been modified completely with an almost complete loss of natural habitat and biota. In the worst instances the basic ecosystem functions have been destroyed and the changes are irreversible.	Severely impaired. Only tolerant taxa present.		

# 9.1.9 Buffer Requirements

The "Preliminary Guideline for the Determination of Buffer Zones for Rivers, Wetlands and Estuaries" (Macfarlane *et al.*, 2014) was used to determine the appropriate buffer zone for the proposed activity.

# 9.1.10 Site Sensitivity Verification

The baseline aquatic / freshwater sensitivity of the project area was obtained using the National Webbased Environmental Screening Tool (Regulation 16(1)(v) of the Environmental Impact Assessment Regulations 2014, as amended). The allocated sensitivities for each of the relevant themes are either disputed or validated for the assessed areas based on the specialist-assigned Ecological Importance and Sensitivity of the different systems (where applicable), with consideration being given to the presence of observed or likely sensitive fauna and flora.



# 9.2 Appendix B: Risk and Impact Assessment

The Department of Water and Sanitation (DWS) risk matrix assesses impacts in terms of consequence and likelihood. The significance of the impact is rated according to the classes presented in Table 9-8.

Table 9-8 Significance ratings matrix

Rating	Class	Management Description
1 – 29	(L) Low Risk OR (+) Positive (+ +) Highly positive	Acceptable as is or with proposed mitigation measures. Impact to watercourses and resource quality small and easily mitigated, or positive.
30 – 60	(M) Moderate Risk	Risk and impact on watercourses are notable and require mitigation measures on a higher level, which costs more and require specialist input. License required.
61 – 100	(H) High Risk	Watercourse(s) impacts by the activity are such that they impose a long-term threat on a large scale and lowering of the Reserve. License required.



#### 9.3 Appendix C – Specialist Declaration of Independence

#### **DECLARATION**

- I, Charles de Beer, declare that:
- I act as the independent specialist in this application;
- I am aware of the procedures and requirements for the assessment and minimum criteria for reporting on identified environmental themes in terms of sections 24(5)(a) and (h) and 44 of the National Environmental Management Act (NEMA), 1998, as amended, when applying for environmental authorisation which were promulgated in Government Notice No. 320 of 20 March 2020 (i.e. "the Protocols") and in Government Notice No. 1150 of 30 October 2020.
- I will perform the work relating to the application in an objective manner, even if this results in views and findings that are not favourable to the applicant;
- I declare that there are no circumstances that may compromise my objectivity in performing such work;
- I have expertise in conducting the specialist report relevant to this application, including knowledge of the Act, Regulations and any guidelines that have relevance to the proposed activity;
- I will comply with the Act, Regulations and all other applicable legislation;
- I have no, and will not engage in, conflicting interests in the undertaking of the activity;
- I undertake to disclose to the applicant and the competent authority all material information in my possession that reasonably has or may have the potential of influencing –
- any decision to be taken with respect to the application by the competent authority; and;
- the objectivity of any report, plan or document to be prepared by myself for submission to the competent authority;
- All the particulars furnished by me in this form are true and correct; and
- I realise that a false declaration is an offence and is punishable in terms of the NEMA Act.

Charles de Beer

Aquatic Ecologist

The Biodiversity Company

29/04/2025



#### **DECLARATION**

- I, Prasheen Singh, declare that:
- I act as the independent specialist in this application;
- I am aware of the procedures and requirements for the assessment and minimum criteria for reporting on identified environmental themes in terms of sections 24(5)(a) and (h) and 44 of the National Environmental Management Act (NEMA), 1998, as amended, when applying for environmental authorisation which were promulgated in Government Notice No. 320 of 20 March 2020 (i.e. "the Protocols") and in Government Notice No. 1150 of 30 October 2020.
- I will perform the work relating to the application in an objective manner, even if this results in views and findings that are not favourable to the applicant;
- I declare that there are no circumstances that may compromise my objectivity in performing such work;
- I have expertise in conducting the specialist report relevant to this application, including knowledge of the Act, Regulations and any guidelines that have relevance to the proposed activity;
- I will comply with the Act, Regulations and all other applicable legislation;
- I have no, and will not engage in, conflicting interests in the undertaking of the activity;
- I undertake to disclose to the applicant and the competent authority all material information in my possession that reasonably has or may have the potential of influencing –
- any decision to be taken with respect to the application by the competent authority; and;
- the objectivity of any report, plan or document to be prepared by myself for submission to the competent authority;
- All the particulars furnished by me in this form are true and correct; and
- I realise that a false declaration is an offence and is punishable in terms of the NEMA Act.



Prasheen Singh

Aquatic Ecologist

The Biodiversity Company

04/05/2025



#### 9.4 Appendix D - Specialist CVs

# Charles de Beer

BSc Honours in Environmental Sciences with Aquatic Ecosystem Health (Candidate Natural Scientist 168416)

Cell: +27 78 762 6542

Email: charles@thebiodiversitycompany.com

Identity Number: 0112205269080 Date of birth: 20 December 2001



#### **Profile Summary**

Aquatic Ecologist at The Biodiversity Company.

Specialist experience in various projects including Estuarine Health Assessments, Freshwater Ecological Assessments, Ecological Impact Assessments and Biomonitoring.

Specialist expertise includes Environmental Management, Aquatic Ecology and Water Quality.

#### Areas of Interest

Aquatic Ecology

Aquatic Ecosystem Health

Ecosystem Rehabilitation

Estuarine Health

Habitat and Biodiversity

Conservation

Sustainable Development

**Environmental Management** 

Water Quality

#### Key Experience

- Aquatic Impacts and Risk Assessments
- Water resource baseline monitoring and impact assessments
- The use of biological indicators such as fish, macroinvertebrates and diatoms
- Aquatic Ecological Assessments
- · Biomonitoring Programmes
- Ecological Flow Requirements
- · Ecological Impact Assessment
- Basic Assessments

# International Experience

Botswana

Lesotho

Mozambique

Namibia

South Africa

Zimbabwe

#### Nationality

South African

#### Languages

Afrikaans - Proficient

English - Proficient

#### Qualifications

- National Senior Certificate (Oakdale Agricultural High School, 2019)
- BSc in Biological Science with Zoology and Botany (North-West University, 2022)
- BSc Honours in Environmental Science with Aquatic Ecosystem Health (North-West University, 2023)



# Prasheen Singh

M.Sc Aquatic Health (Pr. Sci. Nat.)

Cell: +27 69 206 9440

Email: prasheen@thebiodiversitycompany.com

Identity Number: 8904255091089 Date of birth: 25 April 1989



#### **Profile Summary**

Prasheen Singh is a SACNASP registered Professional Scientist in the field of Aquatic Science.

He is an Aquatic Ecologist and Water Quality Specialist whose 11 years' experience comprises numerous Aquatic Scientific Studies, Peer Reviews, Research, and served as a SANAS accredited Technical Signatory at an Ecotoxicology Laboratory. He is also a Steering Committee Member for the Water Research Commission

Prasheen attained his MSc in Aquatic Health at the University of Johannesburg, and completed training courses for wetlands, river eco-status monitoring, hydropedology, and ecosystem restoration. He is also an accredited SASS5 Practitioner with the Department of Water and Sanitation.

He has working experience throughout South Africa, specialising in water quality studies, aquatic biomonitoring, compliance audits, rehabilitation plans, monitoring plans and risk assessments. Prasheen is experienced in project management and strives to achieve and maintain scientific excellence in all specialist work.

#### **Areas of Interest**

Terrestrial and Aquatic Biodiversity.

Ecosystem Restoration, Protection and Conservation.

Environmental Awareness.

#### **Key Experience**

- Freshwater Ecological Studies
- SASS5 Macroinvertebrate Assessments, IHAS & MIRAI
- FRAI & Fish Population Structure Assessments
- Instream and Riparian Integrity Assessments
- Aquatic Impact and Risk Assessments
- DWS Risk Assessments
- Environmental Impact Assessments
- Surface water Quality
- · Groundwater Quality
- · Wastewater Quality
- SANS241 Drinking Water Quality
- Compliance Monitoring
- Water Use License Audits
- Aquatic Resources Rehabilitation Plans
- Aquatic Resources Monitoring Programs
- · Ecotoxicity Testing
- GIS and Sensitivity Mapping (ArcGIS, QGIS)

# **Provincial Experience**

Gauteng, Mpumalanga, Eastern Cape, Western Cape, Northern Cape, North West Province, Free State Province, Limpopo, KwaZulu-Natal

#### **Nationality**

South African

#### Languages

English – Proficient Afrikaans – Basic

#### Qualifications

- MSc (University of Johannesburg) – Aquatic Health (Cum Laude).
- BSc Honours (University of Johannesburg) – Biodiversity and Conservation
- BSc (University of Johannesburg) – Life and Environmental Sciences
- Pr. Sci. Nat. (116822) Aqua Science
- SASS 5 (2017-2024) –
   Department of Water Affairs and Sanitation River Health Programme
- River Ecostatus Monitoring Programme Training
- Wetland Management: Introduction and Delineation · University of Free State
- Official DWS Section 21(c) ar

   (i) Water Use Authorisation
   Training Course Departmer
   of Water and Sanitation
- Hydropedology and Wetland Functioning – Water Busines: Academy
- Ecosystem Restoration (Part and 2) – Learning for Nature



# Chelsea Withfield

# MSc Environmental Sciences

Cell: +27 66 287 9993

Email: chelsea@thebiodiversitycompany.com

Identity Number: 0006140104081 Date of birth: 14 June 2000



#### **Profile Summary**

Aquatic Ecologist Intern at The Biodiversity Company.

Specialist expertise includes Environmental Management, Aquatic Ecology and Water Quality

# Areas of Interest

Aquatic Ecology Water quality

Conservation

Aquatic Ecosystem Health Ecosystem Rehabilitation

Habitat and Biodiversity

Sustainable Development

#### **Key Experience**

- · Water quality analyses
- Metal detection
- DNA extraction, Polymerase Chain Reaction
- Microscopy
- · Biomarker analyses
- The use of biological indicators such as fish and macroinvertebrates
- · GIS with training in QGIS
- Statistical analyses

#### **Provincial Experience**

Limpopo

Mpumalanga

Gauteng

North West

Free State

#### **Nationality**

South African

#### Languages

Afrikaans – Proficient English – Proficient

#### Qualifications

- BSc in Environmental Science with Zoology and Tourism (North-West University, 2021)
- BSc Honours in Environmental Science with Biodiversity and Conservation Ecology (North-West University, 2022)
- MSc in Environmental Sciences with Aquatic Ecosystem Health (North-West University, 2025)

-End of Report-



# APPENDIX C SITE ACTIVITIES MAP



